# Environmental Assessment Determinations and Compliance Findings for HUD-assisted Projects 24 CFR Part 58

### **Project Information**

Project ID: PR-RGRW-01098

Project Name: JW FRESH FIELDS LLC

Responsible Entity: Puerto Rico Department of Housing

Grant Recipient (if different than Responsible Entity): Same as above

State/Local Identifier: Puerto Rico / Manatí, PR

**Preparer:** Patricia Carmenatty

**Certifying Officer Name and Title:** Permit and Environmental Compliance Officers: Sally Acevedo Cosme, Pedro de León Rodriguez, María T. Torres Bregon, Ivelisse Lorenzo,

Angel Gabriel Lopez Guzman, Janette Cambrelen, and Santa Ramirez.

Consultant: Behar Ybarra & Associates LLC

#### **Project Location:**

Bo. Boquilla Sector El Alto Carr 685 km 4.9 Int Calle Dolores Natal, Manatí, PR 00674

Greenhouse location: latitude 18.468425, longitude -66.490161

Parcel cadastral # 016-000-006-32-001

### **Description of the Proposed Project** [24 CFR 58.32; 40 CFR 1508.25]:

The undertaking consists of the purchase and installation of 40 x 8 feet Greenery Container for a Controlled Environment Vertical Harvest Module. The container will be used for protected cultivation of different kind of lettuces. This is a process of growing crops in a controlled environment (where factors such as light, CO2, temperature/humidity, and airflow are regulated) and includes cultivation in vertical farming and greenhouses where environmental factors are tightly controlled. Because CEA grows crops indoors, it is labor-saving, allows for the reduced use of pesticides, and can be set up just about anywhere. The container will be anchored to 8 supports buried 2 feet deep. The little water needed (5 gallons of water per day) for cultivation will be taken from an existing water intake on the property. The power source for the greenhouse will be taken from an existing PREPA intake in the property.

The Area of Potential Effect (APE) has been defined as the area potentially impacted by ground disturbing activities related to the installation of the new greenhouse. The area of potential effects (APE) measures 353 square meters.

A site Map is included in Figure 1, illustrating the location of the greenhouse on the property. Photos of the locations are included in the Section 106 documentation, Appendix 1.

**Statement of Purpose and Need for the Proposal** [40 CFR 1508.9(b)]: The Re-Grow Puerto Rico Urban-Rural Agriculture Program (RGRW) will increase agricultural capacity while promoting and increasing food security inland wide. This Program will enhance and expand agricultural production related to economic revitalization and sustainable development activities. This agricultural project associated with the greenhouse is in keeping with the overall objectives of the Economic Development Program.

#### **Existing Conditions and Trends** [24 CFR 58.40(a)]:

The existing area for the proposed greenhouse (container) placement is used for agricultural purposes. Therefore, there is no change in land use associated with these greenhouse placements.

### **Funding Information**

Grant Number	HUD Program		Funding Amount
B-18-DP-72-0001	Community	Development	\$11,938,162,230.00
B-17-DM-72-0001	Block	Grant-Disaster	
B-19-DP-78-0002	Recovery (C	DBG-DR)	
B-18-DE-72-0001			

Estimated Total HUD Funded Amount: \$100,000.00

Estimated Total Project Cost (HUD and non-HUD funds) [24 CFR 58.32(d)]: \$100,000.00.

### Compliance with 24 CFR 58.5 and 58.6 Laws and Authorities

Record below the compliance or conformance determinations for each statute, executive order, or regulation. Provide credible, traceable, and supportive source documentation for each authority. Where applicable, complete the necessary reviews or consultations and obtain or note applicable permits of approvals. Clearly note citations, dates/names/titles of contacts, and page references. Attach additional documentation as appropriate.

Compliance Factors: Statutes, Executive Orders, and Regulations listed at 24 CFR §58.5 and §58.6	Are fo compli step: mitigo requir	ance s or ation	Compliance determinations
STATUTES, EXECUTIVE ORDERS,	AND RE	GULATI	ONS LISTED AT 24 CFR 58.6
Airport Hazards  24 CFR Part 51 Subpart D	Yes	No 	This project consists only of the purchase and installation of a 40 x 8 feet Greenery Container and will have no impact on any Airports. This topic is in compliance with the HUD's Airport Hazard regulations without further evaluation. The site is located 64,090 feet from the nearest major civil airport, Antonio Juarbe Pol Airport Airport in Arecibo. See the attached Airport map Runway Protection Zone, Figure 2.
Coastal Barrier Resources  Coastal Barrier Resources Act, as amended by the Coastal Barrier Improvement Act of 1990 [16 USC 3501]	Yes	No	This project is not located in a CBRS Unit. The project is located 7,560 feet northwest of the nearest Coastal Barrier Resource System, PR-83. Therefore, this project has no potential to impact a CBRS Unit and is in compliance with the Coastal Barrier Resources Act. See the attached CBRS map, Figure 3.
Flood Insurance Flood Disaster Protection Act of 1973 and National Flood Insurance Reform Act of 1994 [42 USC 4001-4128 and 42 USC 5154a]	Yes	No	The project is located in a Zone X, Panel 72000C0280J, 11/18/2009 on the FEMA FIRM. The project does not require flood insurance or is excepted from flood insurance. See attached Flood Map, Figure 4 and Figure 4.1.

STATUTES, EXECUTIVE ORDERS,	STATUTES, EXECUTIVE ORDERS, AND REGULATIONS LISTED AT 24 CFR 58.5			
Clean Air  Clean Air Act, as amended, particularly section 176(c) & (d); 40 CFR Parts 6, 51, 93	Yes	No 🔀	This project consists only of the purchase and installation of a 40 x 8 feet Greenery Container for an agricultural site and is not located in a nonattainment municipality of Puerto Rico (Arecibo, Bayamón, Cataño, Guaynabo, Salinas, San Juan, Toa Baja). The installation and operation of this project will have no impact and is in compliance with the Clean Air Act without further evaluation. See attached published list of Puerto Rico Nonattainment/Maintenance Status for each country by year for all criteria pollutants in Appendix 2.	
Coastal Zone Management Act, sections 307(c) & (d)	Yes	No 🔀	The project is located in the Coastal Zone Management area, however, does not affect a Coastal Zone as defined in the state Coastal management Plan. According to the REQUIREMENTS OF SECTION 307 OF THE CZMA FEDERAL CONSISTENCY, Section 307(C)(1) and (2) of the CZMA requires that the federal activity, including development projects, significantly affecting the coastal zone, "shall be conducted in a manner which is, to the maximum extent practicable, consistent with approved state management program". However, certain categories of Federal actions can generally be acknowledged as not affecting the coastal zone. These include: (1) radio transmission and maintenance of navigation aids placed or authorized by the US Coast Guard; and (2) any action for which the agencies' environmental impact procedures, established pursuant to the "National Environmental Policy Act" of 1969, does not require issuance of an Environmental Impact Statement or	

		negative declaration. The project activities include the construction and installation of a modular greenhouse container and therefore do not require formal consultation with DNER. The project is in compliance with the Coastal Zone Management Act. See the attached CZMA map, Figure 5.
Contamination and Toxic Substances  24 CFR Part 58.5(i) (2)	Yes No	This project consists of the purchase and installation of a 40 x 8 feet Greenery Container for an agricultural project. Onsite or nearby toxic, hazardous, or radioactive substances that could affect the health and safety of project occupants or conflict with the intended use of the property were not found. There are no sites of environmental concernidentified within 3,000 feet from the project site.  The project is in compliance with contamination and toxic substances requirements. See attached Toxics Map, Figure 6.
Endangered Species Act of 1973, particularly section 7; 50 CFR Part 402	Yes No	This project will have No Effect on listed species due to the nature of the activities involved in the project. The project is 92,008 feet from the nearest final endangered species critical habitat. The scope of work includes continued agricultural use of the property with no intention to cut down trees. Additionally, the project has no critical habitats in the area. If a Puerto Rican Boa is found in the project activity site, work shall cease until the Boa moves off on its own. If the Boa does not move off, the Construction Manager shall contact the Puerto Rico Department of Natural and Environmental Resources and ask for them to relocate the Boa. As established

		by the USFWS Puerto Rican Boa Conservation Measures Guideline.  https://ipac.ecosphere.fws.gov/guideline/design/population/156/office/41430.pdf  This project is in compliance with the Endangered Species Act. See attached Endangered Species map, Figure 7.
Explosive and Flammable Hazards  24 CFR Part 51 Subpart C	Yes No	This project consists only of the purchase and installation of a 40 x 8 feet Greenery Container and does not include development, construction or rehabilitation that will increase residential density. This project is in compliance with this citation without further evaluation.
Farmlands Protection  Farmland Protection Policy Act of 1981, particularly sections 1504(b) and 1541; 7 CFR Part 658	Yes No	This project does not include any activities that could potentially convert agricultural land to non-agricultural use. All areas under the project site are farmland of statewide importance. The project is in compliance with the Farmland Protection Policy Act. See the attached Farmlands map, Figure 8.
Floodplain Management  Executive Order 11988, particularly section 2(a); 24  CFR Part 55	Yes No	The project is located in a Zone X, Panel 72000C0280J, 11/18/2009 (Figure 4). The site is not located in a Preliminary Firm or an Advisory Base Flood Elevation special flood hazard area. The project is in compliance with Executive Order 11988. See attached Flood Map (Figure 9).
Historic Preservation  National Historic Preservation Act of 1966, particularly sections 106 and 110; 36 CFR Part 800	Yes No	The site was visited on March 24, 2023, by SOI-qualified archaeologist. Based on this definition and the nature and scope of the undertaking, the APE has been defined as the area potentially affected by ground-disturbing activities related to the greenhouse facility. Documentation with photographs and maps was subsequently submitted to SHPO (attached Appendix 1). In a response from PR SHPO dated May 1, 2023, SHPO

		concurred with a finding of <b>No Historic Properties Affected</b> within the project's  Area of Potential Effects (see attached  Appendix 1). The property is not  considered historic or contributing to an  historic district (See attached Historic  map, Figure 10). Therefore, this activity is  in compliance.
Noise Abatement and Control  Noise Control Act of 1972, as amended by the Quiet Communities Act of 1978; 24 CFR Part 51 Subpart B	Yes No	This project consists only of the purchase and installation of a 40 x 8 feet Greenery Container for an agricultural site. The project does not include new construction for residential use or rehabilitation of an existing residential property. The site is rural in nature and there will be no impact to or from the surrounding area from a noise perspective. This topic is in compliance with this citation without further evaluation.
Sole Source Aquifers  Safe Drinking Water Act of 1974, as amended, particularly section 1424(e); 40 CFR Part 149	Yes No	There are no EPA sole source aquifers in Puerto Rico. The project is in compliance with this citation without further evaluation.
Wetlands Protection  Executive Order 11990, particularly sections 2 and 5	Yes No	There are no wetlands near the project site. Therefore, no wetland will be affected by the project undertaking. The project is in compliance with Executive Order 11990. See the attached Wetlands map, Figure 11
Wild and Scenic Rivers  Wild and Scenic Rivers Act of 1968, particularly section 7(b) and (c)	Yes No	This project is not within proximity of a NWSRS river. The project is in compliance with the Wild and Scenic Rivers Act. The project is located 250,685 feet from the nearest Wild and Scenic River. See Map, Figure 12)
ENVIRONMENTAL JUSTICE		

Executive Order 12898	Yes No	Based on the scope of work for this project, there will be no additional impact on low-income or minority residents. This proposed activity will not have a negative impact on Environmental Justice. Therefore, the proposed activity complies with this section.
-----------------------	--------	--

**Environmental Assessment Factors** [24 CFR 58.40; Ref. 40 CFR 1508.8 &1508.27] Recorded below is the qualitative and quantitative significance of the effects of the proposal on the character, features and resources of the project area. Each factor has been evaluated and documented, as appropriate and in proportion to its relevance to the proposed action. Verifiable source documentation has been provided and described in support of each determination, as appropriate. Credible, traceable and supportive source documentation for each authority has been provided. Where applicable, the necessary reviews or consultations have been completed and applicable permits of approvals have been obtained or noted. Citations, dates/names/titles of contacts, and page references are clear. Additional documentation is attached, as appropriate. **All conditions, attenuation or mitigation measures have been clearly identified.** 

**Impact Codes**: Use an impact code from the following list to make the determination of impact for each factor.

- (1) Minor beneficial impact
- (2) No impact anticipated
- (3) Minor Adverse Impact May require mitigation
- **(4)** Significant or potentially significant impact requiring avoidance or modification which may require an Environmental Impact Statement

Environmental	Impact	
Assessment Factor	Code	Impact Evaluation
LAND DEVELOP	MENT	
Conformance with Plans / Compatible Land Use and Zoning /	2	The proposed action is continued agricultural use of property which is compatible with a zoning code of RI (Intermediate Residential) and existing land use of SU

Scale and Urban Design		(Urban Soli). There is no urban design associated with this rural, agricultural site.
Soil Suitability/ Slope/ Erosion/ Drainage/ Storm Water Runoff	2	The soil is currently being used for agriculture purposes. There is no change in land use since the land will continue to be used to agriculture purposes. The landslide data indicates low landslide susceptibility, and no erosion is expected to occur from this project. The project will not affect the drainage in the area. There will be little to no additional runoff associated with the project. See Landslide Susceptibility Map, Figure 13)
Hazards and Nuisances including Site Safety and Noise	2	There are no specific environmental hazards that have been identified for this site. The site is not in a high Noise Level area, nor will the project generate any additional noise. Additionally, the project does not include housing or such to where inhabitants would be affected.
Energy Consumption	2	The project should not trigger any additional energy consumption since the project is a purchase and installation of a 40 x 8 feet Greenery Container on an existing agricultural farm and will not require any expansion to existing power facilities.
Environmental Assessment Factor	Impact Code	Impact Evaluation
SOCIOECONON	AIC .	
Employment and Income Patterns	2	The project is not anticipated to have a significant impact on Employment and Income Patterns. However, since the project will include an economic component, it may aid in restoring some employment opportunities and income patterns.
Demographic Character Changes, Displacement	2	The proposed project will not alter the demographic characteristics of Manatí, PR. The applicant is already located at this location and the project will provide opportunities for the continuous agricultural growth of the business.

Environmental Assessment Factor	Impact Code	Impact Evaluation
COMMUNITY FA	CILITIES A	AND SERVICES
Educational and Cultural Facilities	2	The project consists of the purchase and installation of a 40 x 8 feet Greenery Container for an agricultural site and will have no impact on educational and cultural facilities.
Commercial Facilities	2	The proposed project may aid in restoring the demand for local commercial services; however, not to the point of putting undue pressure on commercial facilities.
Health Care and Social Services	2	The project consists of the purchase and installation of a 40 x 8 feet Greenery Container for an agricultural site and will have no impact on Health Care and Social Services.
Solid Waste Disposal / Recycling	2	The proposed project will have no impact on Solid Waste Disposal / Recycling services. The products and by-products are agricultural, and any waste would be biodegradable. The remaining construction solid waste materials would be collected for transport to the local landfill.
Wastewater / Sanitary Sewers	2	The proposed project will have no impact on Wastewater / Sanitary Sewers.
Water Supply	2	The proposed project will not require an additional water supply. No new connections will be provided for potable water, is going to be taken from an existing water intake on the property. The proposed project will have no impact on the water supply.
Public Safety - Police, Fire and Emergency Medical	2	The project consists of the purchase and installation of a 40 x 8 feet Greenery Container for an agricultural site and will have no impact on Public Safety.
Parks, Open Space and Recreation	2	The proposed project will have no impact on Parks, Open Space and Recreation. The property being used is agricultural and it will continue as agricultural use.

Transportation and Accessibility	2	The project consists of the purchase and installation of a 40 x 8 feet Greenery Container for an agricultural site and will have no impact on transportation and accessibility.

Environmental Assessment Factor	Impact Code	Impact Evaluation
NATURAL FEATURES		
Unique Natural Features, Water Resources	2	The proposed project will be situated on previous agriculture property and will have no impact to unique natural features or water resources.
Vegetation, Wildlife	2	The proposed project will occur on land previously used for agricultural purposes and will continue in that capacity. There may be wildlife attracted to the greenhouse but no negative impact on wildlife.
Climate Change	2	There will be no impact on the climate as a result of this project as land use does not change. The project site was used for agricultural purposes.

**Field Inspection** (Date and completed by): March 24, 2023, Jaqueline Lopez, SOI-Qualified Archaeologist

#### List of Sources, Agencies and Persons Consulted [40 CFR 1508.9(b)]:

FAA, National Plan for Integrated Airport Systems: <a href="https://www.faa.gov/airports/planning\_capacity/npias/reports/NPIAS-Report-2017-2021-Appendix-B-Part6.pdf">www.faa.gov/airports/planning\_capacity/npias/reports/NPIAS-Report-2017-2021-Appendix-B-Part6.pdf</a>

John H. Chafee Coastal Barrier Resources System, Puerto Rico map. www.fws.gov/CBRA/Maps/Locator/PR.pdf

National Park Service, National Registry of Natural Landmarks. <a href="https://www.nature.nps.gov/nnl/docs/NNLRegistry.pdf">www.nature.nps.gov/nnl/docs/NNLRegistry.pdf</a>

US Fish and Wildlife Service, Wild and Scenic Rivers – correspondence to Agency on October 16, 2018

National Wild and Scenic Rivers System: <a href="https://www.rivers.gov/puerto-rico.php">www.rivers.gov/puerto-rico.php</a>

Puerto Rico Community Development Block Grant Disaster Recovery Action Plan, July

#### 2018. www.cdbg-dr.pr.gov/en/action-plan/

Programmatic Agreement among the Federal Emergency Management Agency, the Puerto Rico State Historic Preservation Office and the Central Office for Recovery, Reconstruction and Resilience – amended to include the Puerto Rico Department of Housing.

Sierra Research for Office of Mobile Sources. US Environmental Protection Agency. Report No. SR93-03-02, Evaluation of Methodologies to Estimate Nonroad Mobile Source Usage, March 19, 1993: http://nepis.epa.gov/Exe/ZyPURL.cgi?Dockey=9100UR51.txt

US Environmental Protection Agency, National Ambient Air Quality Standards, Nonattainment Areas for Criteria Pollutants (Green Book): www3.epa.gov/airquality/greenbook/anayo\_pr.html

US EPA, Environmental Topics, Air Topics: <a href="https://www.epa.gov/environmental-topics/air-topics">www.epa.gov/environmental-topics/air-topics</a>

US Fish and Wildlife Service, Environmental Conservation Online System: <a href="https://ecos.fws.gov/ecp0/reports/species-listed-by-state-report?state=PR&status=listed-by-state-report?state-report.state-report.state-report.state-report.st

Federal Emergency Management Agency, Flood Mapping Service: <a href="https://msc.fema.gov/portal/home">https://msc.fema.gov/portal/home</a> (compilation of numerous maps)

Puerto Rico Planning Board, Communication regarding Floodplain Management, November 29, 2018.

US Fish and Wildlife Service, National Wetlands Inventory: <a href="https://www.fws.gov/wetlands/data/mapper.html">www.fws.gov/wetlands/data/mapper.html</a> (compilation of numerous maps)

US Army Corps of Engineers, Jacksonville District, Antilles Section, Communication regarding Wetlands Management, November 13, 2018.

Puerto Rico Coastal Zone Management Program Plan, September 2009.

Puerto Rico Planning Board, Communication regarding Coastal Zone Management, November 16, 2018 (No response).

US EPA, Sole Source Aquifers. Esri HERE, Garmin, NOAA, USGS, EPA.

US Fish and Wildlife Service, Caribbean Ecological Services Field Office. E-mail communication regarding October 23, 2018 letter on Threatened and Endangered Species and Critical Habitats.

NOAA Fisheries / National Marine Fisheries Service, NEPA Coordinator Southeast Regional Office. Communication on October 16, 2018 regarding designated critical habitat. (No response).

US Geological Survey, Data Release of May Showing Concentration of Landslides Caused by Hurricane Maria, <a href="https://doi:10.5066/F7JD4VRF">https://doi:10.5066/F7JD4VRF</a>

**List of Permits Obtained:** None required.

**Public Outreach** [24 CFR 58.43]: Puerto Rico Department of Agriculture has worked closely with the agricultural community. This project includes a FONSI/NOI-RROF in compliance with NEPA regulations for HUD.

**Cumulative Impact Analysis** [24 CFR 58.32]: In accordance with 24 CFR 58.32 (Aggregation), there are no cumulative impacts associated with the purchase and installation of a 40 x 8 feet Greenery Container for an agricultural site.

#### **Alternatives** [24 CFR 58.40(e); 40 CFR 1508.9]

The "Alternative" action would mean that the applicant would build a standard greenhouse, but does not have enough space and has no other property which it could use. With this alternative, the applicant would not be able to experience the growth needed to recover and expand their agriculture activities. The Alternative action would not allow for this economic development for this applicant. A provision of the grant allows for economic development for businesses and will allow the applicant to start cultivating different types of lettuce in the new greenhouse. The location for the placement of the greenhouse will be in the backyard of an existing residential structure, approximately 200 feet from the entrance to the property. The existing area for the proposed placements is used for agricultural purposes.

#### **No Action Alternative** [24 CFR 58.40(e)]:

The 'No-Action' alternative would mean that the applicant would not receive federal funding to provide for the purchase and installation of a 40 x 8 feet Greenery Container for an agricultural site which would inhibit the economic growth opportunity that the applicant would not otherwise have under the PRDOH Re-Grow Puerto Rico program. As a result, these owners may not be able to experience the growth needed to recover and expand their agriculture activities. A provision of the grant allows for economic development for businesses. The No-Action alternative would not allow for the economic development for this applicant.

**Summary of Findings and Conclusions:** The proposed activity has been found to not have any adverse effects on the environmental nor is there the requirement for further consultation with any agency. There are no environmental review topics addressed that result in the need for formal compliance steps or the requirement for mitigation.

### Mitigation Measures and Conditions [40 CFR 1505.2(c)]

Summarize below all mitigation measures adopted by the Responsible Entity to reduce, avoid, or eliminate adverse environmental impacts and to avoid non-compliance or non-conformance with the above-listed authorities and factors. These measures/conditions must be incorporated into project contracts, development agreements, and other relevant documents. The staff responsible for implementing and monitoring mitigation measures should be clearly identified in the mitigation plan.

Law, Authority, or Factor	Mitigation Measure

Determination:
Finding of No Significant Impact [24 CFR 58.40(g)(1); 40 CFR 1508.27]
The project will not result in a significant impact on the quality of the human environment.
Finding of Significant Impact [24 CFR 58.40(g)(2); 40 CFR 1508.27]
The project may significantly affect the quality of the human environment.
Preparer Signature:Date:5/5/2023
Name/Title/Organization: <u>Patricia Carmenatty / Environmental Specialist/ Behar Ybarro</u> <u>&amp; Associates LLC</u>
Certifying Officer Signature:
Name/Title: Janette Cambrelén, Permit and Environmental Compliance Specialist

This original, signed document and related supporting material must be retained on file by the Responsible Entity in an Environmental Review Record (ERR) for the activity/project (ref: 24 CFR Part 58.38) and in accordance with recordkeeping requirements for the HUD program(s).



**Figures** 



# Location: Aerial Map Puerto Rico Department of Housing ReGrow

### Application ID: PR-RGRW-01098

JW FRESH FIELDS LLC Bo Boquilla Sector El Alto Carr 685 Km 4.9 Int Calle Dolores Natal Manati, PR 00674 Catastro: 016-000-006-32-001

Lat: 18.468425, Lon: -66.490161



#### Legend



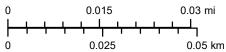
PR-RGRW-01098



PR-RGRW-01098 Parcel



**CRIM Parcels** 



Service Layer Credits: Sources: Esri, HERE, DeLorme, USGS, Intermap, increment P Corp., NRCAN, Esri Japan, METI, Esri China (Hong Kong), Esri (Thailand), MapmyIndia, © OpenStreetMap contributors, and the GIS User Community Source: Esri, Maxar, Earthstar Geographics, and the GIS User Community and Google Earth



#### Source

Centro de Recaudación de Ingresos Municipales (CRIM) https://catastro.crimpr.net/cdprpc/

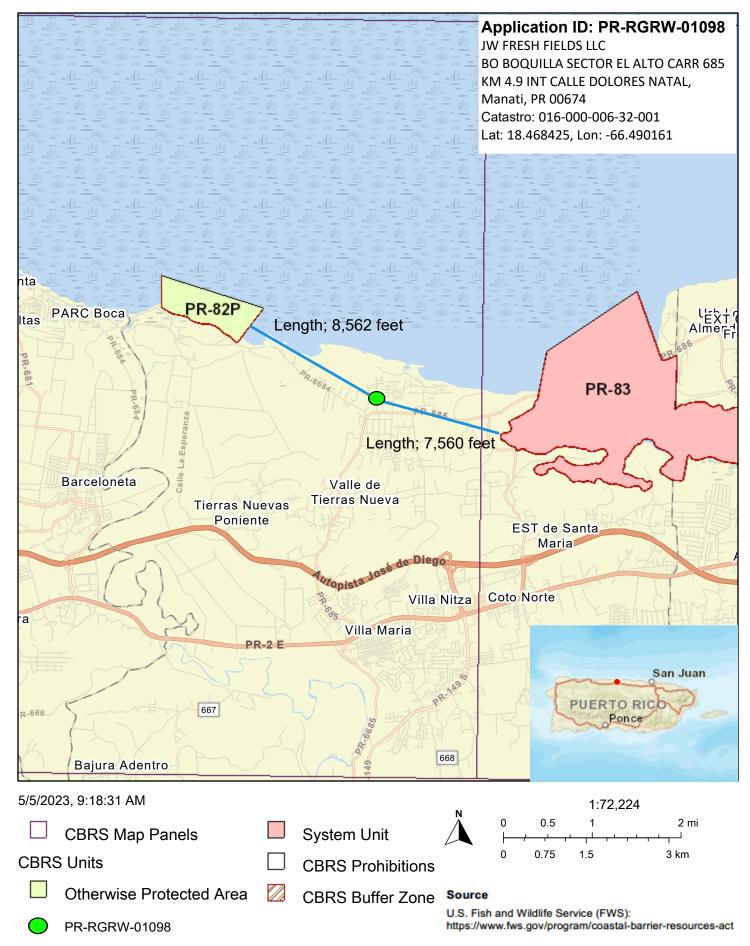


### Figure 2 PR-RGRW-01098 Airport





# Figure 3 PR-RGRW-01098 CBRS



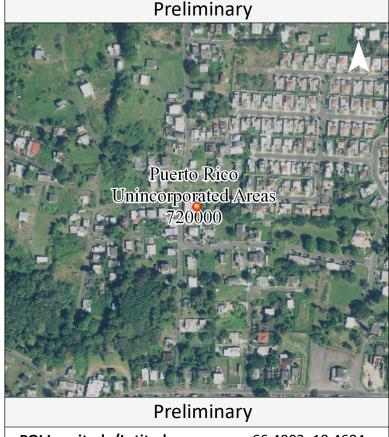
### Comparison of Flood Hazard BYA BEHAR-YBARRA & ASSOCIATES LLCC CONGULTING ENGINEERS ARCHITECTS AND PLANKERS CONG



Effective & Preliminary Flood Hazards

Figure 4





POI Longitude/Latitude	-66.4903, 18.4684
Preliminary FIRM Panel	72000C0280J
Preliminary Issue Date	11/16/2018
Flood Zone	Not Available
Estimated Static BFE*	Not Available
Estimated Flood Depth	Not Available
Vertical Datum	Not Available

\* A Base Flood Elevation is the expected elevation of flood water during the 1% annual chance storm event. Structures below the estimated water surface elevation may experience flooding during a base flood event.

Not Available

Not Available

Not Available

#### **Hazard Level**

#### **Flood Hazard Zone**

High Flood Hazard

Static BFE\*

**Flood Depth** 

**Vertical Datum** 

AE, A, AH, AO, VE and V Zones. Properties in these flood zones have a 1% chance of flooding each year. This represents a 26% chance of flooding over the life of a 30-year mortgage.

Moderate Flood Hazard

Shaded Zone X. Properties in the moderate flood risk areas also have a chance of flooding from storm events that have a less than 1% chance of occuring each year. Moderate flood risk indicates an area that may be provided flood risk reduction due to a flood control system or an area that is prone to flooding during a 0.2% annual chance storm event. These areas may have been indicated as areas of shallow flooding by your community.

Unshaded Zone X. Properties on higher ground and away from local flooding sources have a reduced flood risk when compared to the Moderate and High Flood Risk categories. Structures in these areas may be affected by larger storm events, in excess of the 0.2% annual chance storm event.

Low Flood Hazard

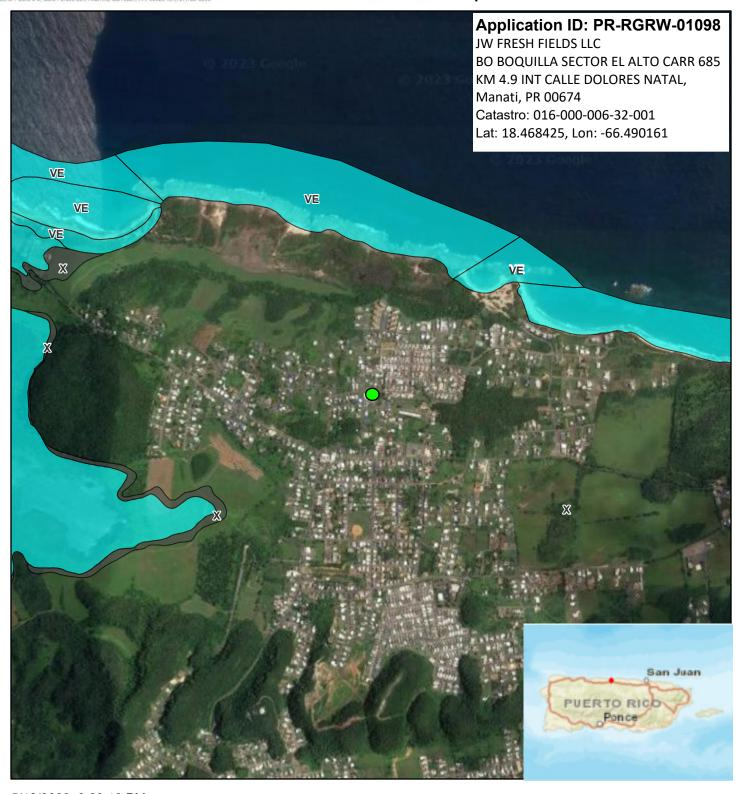
Insurance Note: High Risk Areas are called 'Special Flood Hazard Areas' and flood insurance is mandatory for federally backed mortgage holders. Properties in Moderate and Low Flood Risk areas may purchase flood insurance at a lower-cost rate, known as Preferred Risk Policies. See your local insurance agent or visit https://www.fema.gov/national-flood-insurance-program for more information.

Disclaimer: This report is for informational purposes only and is not authorized for official use. The positional accuracy may be compromised in some areas. Please contact your local floodplain administrator for more information or go to msc.fema.gov to view an official copy of the Flood Insurance Rate Maps.

Service Laver Credits: USGS, USDA



# Figure 4.1 Flood Hazard Map




5/12/2023, 3:29:18 PM

FEMA\_FIRM - FEMA\_FLOOD\_HAZARD\_AREAS

Special Flood Hazard Areas

Other Flood Areas

Other Areas



#### Source

Federal Emergency Management Agency (FEMA) FEMA's National Flood Hazard Layer https://www.fema.gov/flood-maps/national-flood-hazard-layer

PR-RGRW-01098




# Figure 5 PR-RGRW-01098 CZM



5/5/2023, 9:41:44 AM



PR-RGRW-01098

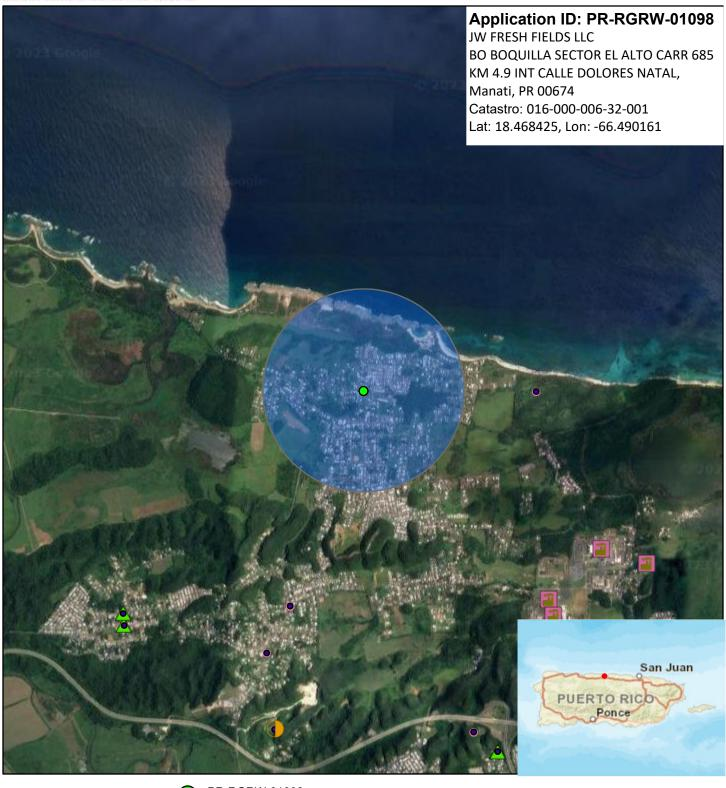


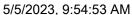
#### Source

National Oceanic and Atmospheric Administration (NOAA) NOAA Office for Coastal Management (NOAA/OCM) https://www.fisheries.noaa.gov/inport/item/53132



### Figure 6 PR-RGRW-01098 Toxic





PR-RGRW-01098

3000ft Buffer

**NCDB** 

AIR

AIR AQS

RCRA




**RCRA ACTIVE** 

FACILITY INTERESTS

**ICIS** 





#### Source

U.S. Environmental Protection Agency (EPA) Facility Registry Service (FRS) https://www.epa.gov/frs




# Figure 7 PR-RGRW-01098 Endangered Species



Critical Habitat for Threatened & Endangered Species





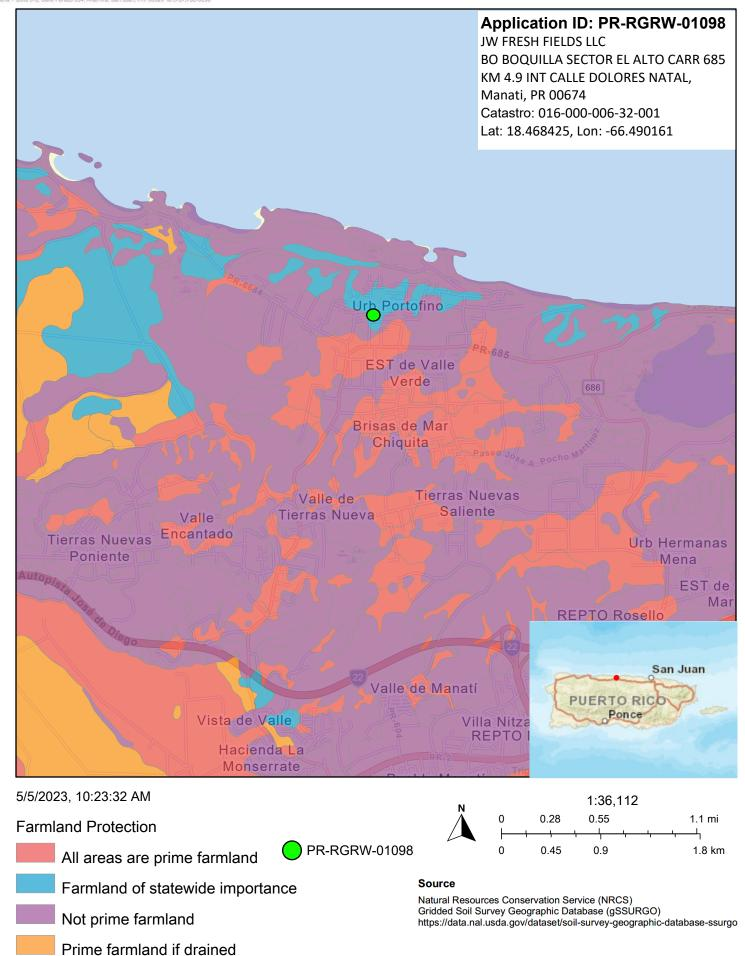


#### Source

National Oceanic and Atmospheric Administration (NOAA) Office of Response and Restoration https://response.restoration.noaa.gov/



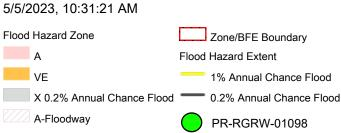
### Figure 8 PR-RGRW-01098 Farmland






### Figure 9 PR-RGRW-01098 ABFE







#### Source

Federal Emergency Management Agency (FEMA) FEMA's National Flood Hazard Layer https://www.fema.gov/flood-maps/national-flood-hazard-layer



# Figure 10 PR-RGRW-01098 Historic Preservation



5/5/2023, 10:37:43 AM




Cultural\_Resourses - Archeological Resourses



PR-RGRW-01098



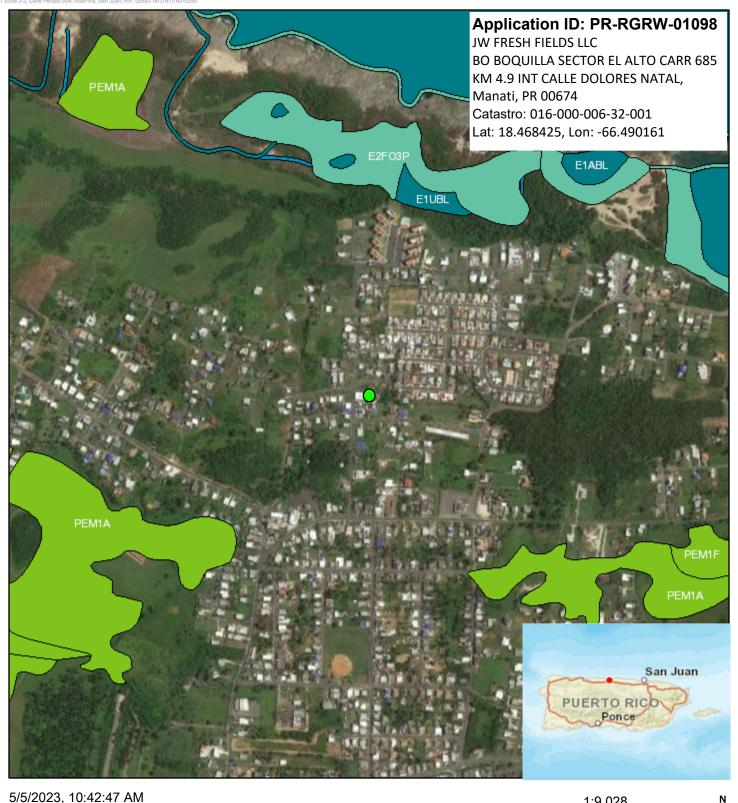



#### Source

National Park Service (NPS) - National Register of Historic Places (NRHP) https://www.nps.gov/subjects/nationalregister/index.htm State Historic Preservation Office (SHPO) https://oech.pr.gov/Pages/default.aspx



# Figure 11 PR-RGRW-01098 Wetland








# Figure 12 PR-RGRW-01098 Wild and Scenic Rivers



5/5/2023, 10:48:02 AM

National Wild and Scenic River Line

PR-RGRW-01098

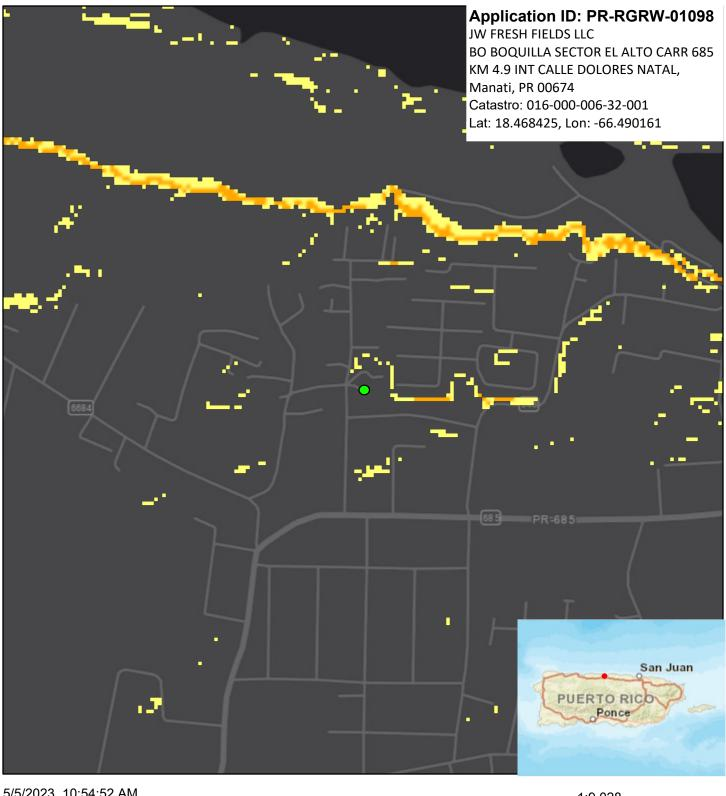



#### Source

U.S. Fish and Wildlife Service (FWS) National Wild and Scenic Rivers System https://www.rivers.gov/mapping-gis.php



## Figure 13 Landslide







**Appendix 1** 



### **GOVERNMENT OF PUERTO RICO**

STATE HISTORIC PRESERVATION OFFICE

Executive Director I Carlos A. Rubio-Cancela I carubio@prshpo.pr.gov

May 1, 2023

### Lauren Bair Poche

HORNE- Architectural Historian Manager 10000 Perkins Rowe, Suite 610 Bldg G Baton Rouge, LA 70810

SHPO: 04-10-23-09 PUERTO RICO DISASTER RECOVERY, CDBG-DR RE-GROW PR URBAN-RURAL AGRICULTURAL RE-GROW PROGRAM, PR-RGRW-01098, JW FRESH FIELDS LLC, BO. BOQUILLA, SECTOR EL ALTO, CARR. 685 KM 4.9 INT. CALLE DOLORES NATAL, MANATÍ, PUERTO RICO

Dear Ms. Poche,

Our Office has received and reviewed the above referenced project in accordance with 54 USC 306108 (commonly known as Section 106 of the National Historic Preservation Act, as amended) and 36 CFR Part 800: Protection of Historic Properties from the Advisory Council on Historic Preservation. The State Historic Preservation Officer (SHPO) is to advise and assist federal agencies and other responsible entities when identifying historic properties, assessing effects upon them, and considering alternatives to avoid or reduce the project's effects.

Our records support your finding of **no historic properties affected** within the project's area of potential effects.

Please note that should the Agency discover other historic properties at any point during project implementation, you should notify the SHPO immediately. If you have any questions concerning our comments, do not hesitate to contact our Office.

Sincerely,

Carlos A. Rubio-Cancela

State Historic Preservation Officer

ally afforbir

CARC/GMO/LGC





April 10, 2023

Carlos A. Rubio Cancela Director Ejecutivo Oficina Estatal de Conservación Histórica Cuartel de Ballajá (Tercer Piso) San Juan, PR 00902-3935

Puerto Rico Disaster Recovery, CDBG-DR Re-Grow PR Urban-Rural Agricultural (Re-Grow PR) Program

Section 106 NHPA Effect Determination Submittal: PR-RGRW-01098 – JW Fresh Fields LLC – Bo. Boquilla, Sector El Alto, Carr 685 Km 4.9 Int. Calle Dolores Natal, Manatí, Puerto Rico – *No Historic Properties Affected* 

Dear Architect Rubio Cancela,

In accordance with Section 106 of the National Historic Preservation Act and its implementing regulations, 36 CFR Part 800, HORNE is providing information for your review and requesting your concurrence regarding the above-referenced projects on behalf of the Puerto Rico Department of Housing (PRDOH) and the Home Repair, Reconstruction, or Relocation (R3) Program. On February 9, 2018, an allocation of Community Development Block Grant - Disaster Recovery (CDBG-DR) funds was approved by the United States Department of Housing and Urban Development (HUD) under the Federal Register Volume 83, No. 28, 83 FR 5844, to assist the Commonwealth of Puerto Rico in meeting unmet needs in the wake of Hurricanes Irma and Maria. On August 14, 2018, an additional \$8.22 billion recovery allocation was allocated to Puerto Rico under the Federal Register Volume 83, No. 157, 83 FR 40314. With these funding allocations, the Puerto Rico Department of Housing (Housing) aims to lead a comprehensive and transparent recovery for the benefit of Puerto Rico residents.

On behalf of PRDOH and the subrecipient, the Puerto Rico Department of Agriculture, we are submitting documentation for activities proposed by JW Fresh Fields LLC at Carr. 685 Km 4.9 Int. Calle Dolores in Sector El Alto of Bo. Boquilla in the municipality of Manatí. The proposed project consists of the purchase and installation of a 40' x 8' Greenery Container for a Controlled Environment Vertical Harvest Module. The container will be anchored to 8 supports buried 2 feet deep. Additional ground disturbance is expected for the underground electrical connection. Based on the submitted documentation, the Program requests a concurrence that a determination of No Historic Properties Affected is appropriate for this proposed project.

Please contact me by email at <a href="mailto:lauren.poche@horne.com">lauren.poche@horne.com</a> or phone at 225-405-7676 with any questions or concerns.

Kindest regards,

famen D. Yocke

Lauren Bair Poche, M.A.

Architectural Historian, Historic Preservation Senior Manager

Attachments

PUERTO RICO 2017 DISASTER RECOVERY, CDBG-DR PROGRAM

**REGROW PUERTO RICO PROGRAM** 

Section 106 NHPA Effect Determination

**Subrecipient: JW Fresh Fields LLC** 

PR-RGRW-01098

Project Location (Street Address): Bo. Boquilla Sector El Alto Carr 685 Km 4.9 Int.

Calle Dolores Natal

City: Manatí, PR

GOVERNMENT OF PUERTO RICO

Project Location: Bo. Boquilla Sector El Alto Carr 685 Km 4.9 Int. Calle Dolores Natal

Project Coordinates: 18.468425, -66.490161

TPID (Número de Catastro): 016-000-006-32-001

Type of Undertaking:

☐ Substantial Repair

☑ New Construction

**Construction Date** (AH est.): n/a **Property Size** (acres): 0.21

**SOI-Qualified Archaeologist**: Site Visit by: Jaqueline López Meléndez

Date Reviewed: March 24, 2023

In compliance with Section 106 of the National Historic Preservation Act (NHPA), the Program is responsible for identifying historic properties listed in the NRHP and any properties not listed that would be considered eligible for listing that are located within the geographic area of potential effects (APE) of the proposed project and assessing the potential effects of its undertakings on these historic properties.

#### **Project Description (Undertaking)**

The undertaking consists of the purchase and installation of 40 x 8 feet Greenery Container for a Controlled Environment Vertical Harvest Module. The container will be used for protected cultivation, a process of growing crops in a controlled environment (where factors such as light, CO2, temperature/humidity, and airflow are regulated) and includes cultivation in vertical farming and greenhouses where environmental factors are tightly controlled. Because CEA grows cops indoors, it is labor-saving, allows for the reduced use of pesticides, and can be set up just about anywhere. The container will be anchored to 8 supports buried 2 feet deep. The little water needed (5 gallons of water per day) for cultivation will be taken from an existing water intake on the property. The power needed to operate the module will come from an existing PREPA connection located approximately 30 feet from the container. Additional ground disturbance is expected for the underground electrical connection. Since the system recycle the water, every 3 months the system must be cleaned disposing an approximately 50 gallon of water that could be used for irrigation. No sewer connection is required for any discharge from the module.

#### **Area of Potential Effects**

As defined in 36 CFR §800.16(d), the area of potential effects (APE) is the geographic area or areas within which an undertaking may directly or indirectly cause changes in the character or use of historic properties if any such properties exist. Based on this definition and the nature and scope of the Undertaking, the APE has been defined as the area potentially impacted by ground disturbing activities related to the installation of the new greenhouse. The area of potential effects (APE) measures 353 square meters.

PUERTO RICO 2017 DISASTER RECOVERY, CDBG-DR PROGRAM
REGROW PUERTO RICO PROGRAM
Section 106 NHPA Effect Determination

Subrecipient: JW Fresh Fields LLC
PR-RGRW-01098

Project Location (Street Address): Bo. Boquilla Sector El Alto Carr 685 Km 4.9 Int.
Calle Dolores Natal

#### Identification of Historic Properties – Archaeology

A Program contracted Historic Preservation Specialist meeting the Secretary of the Interior's Professional Qualification Standards (36 CFR Part 61), conducted background research to identify archaeological surveys, previously recorded archaeological sites, and National Register districts within a 0.25 miles radius. Background research indicates no resources are present within the 0.25 miles study area. The closest archaeological sites to the project area are two Pre-Columbian sites: Caño de los Machos (MA0100017) located 0.27 miles northeast and the Playa Mar Chiquita site, deposit 4 (MA0100044) located 0.28 miles north.

There are three (3) archaeological studies within a 0.25-miles radius of the proposed project area, one with positive results. Martí (1990) reported eight Pre-Columbian archaeological sites for the Mar Chiquita Resort project. Of the sites reported by Martí the closest to the RGRW-01098 project are: MA0100017 located 0.27 miles northeast and MA0100044 located 0.28 miles north (see table).

The project area does not have cultural resources that are included in or eligible for the National Register of Historic Places (NRHP) or in a Traditional Urban Center or Historic District.

On March 11, 2023, we visually inspected the project area. The project will be developed in the backyard of a residence. The greenhouse will be placed in the northeast corner of the yard. The topography is flat and the surface is grassy, although there are some areas where there is good visibility. No structures of any kind are visible in the area where the greenhouse will be placed.

#### **Determination**

The closest archaeological resources to the project area are two Pre-Columbian sites MA0100017 located 0.27 miles northeast and MA0100044 located 0.28 miles north. Of the three archaeological evaluations conducted within the 0.25-mile radius, only one yielded positive result for cultural resources. Marti reported eight archaeological sites the closest being sites MA0100017 and MA0100044, located outside the 0.25 miles radius. The closest archaeological survey to the RGRW-01098 project conducted by Gonzalez in 2001 yielded negative results. This survey was conducted 0.05 miles northeast. The third survey conducted within the 0.25-mile radius was conducted by Ayes in 2000, located 0.18 miles north and yielded negative results.

Review of existing archaeological background information and the results of the surface walkover to the project area indicate that there are no historic properties or cultural resources within the 0.50-miles radius study area or within the project APE.

Review of existing background information found that the proposed project area is not within the boundaries or visual APE of an eligible / listed National Register of Historic Places (NRHP)

PUERTO RICO 2017 DISASTER RECOVERY, CDBG-DR PROGRAM			
ReGrow Puerto Rico Program	GOVERNMENT OF PUERTO RICO		
Section 106 NHPA Effect Determination			
Subrecipient: JW Fresh Fields LLC			
PR-RGRW-01098			
<b>Project Location</b> (Street Address): Bo. Boquilla Sector El Alto Carr 685 Km 4.9 Int. Calle Dolores Natal	City: Manatí, PR		

nor to a Traditional Urban Center / Historic District. Visual inspection of the APE of the building and its surroundings found no evidence of cultural materials.

We have concluded that the undertaking will not affect any historic properties and that a determination of No Historic Properties Affected is appropriate for this project.

#### Recommendation (Please keep on same page as SHPO Staff Section)

☑ No Historic Properties Affected

□ No Adverse Effect

The Puerto Rico Department of Housing requests that the Puerto Rico SHPO concur that the following determination is appropriate for the undertaking (Choose One):

Condition (it applicable):				
☐ Adverse Effect				
Proposed Resolution (if appliable)				
This Section is to be Completed by SHPO Sta	iff Only			
The Puerto Rico State Historic Preservation Office has reviewed the above information				
and:				
□ <b>Concurs</b> with the information provided.				
□ <b>Does not concur</b> with the information provided.				
Comments:				
Comments.				
Carles Bulgio Caracala				
Carlos Rubio-Cancela				
State Historic Preservation Officer	Date:			

REGROW PUERTO RICO PROGRAM

Section 106 NHPA Effect Determination

Subrecipient: JW Fresh Fields LLC

PR-RGRW-01098

**Project Location** (Street Address): Bo. Boquilla Sector El Alto Carr 685 Km 4.9 Int.

Calle Dolores Natal

City: Manatí, PR

GOVERNMENT OF PUERTO RICO

### Case ID: PR-RGRW-01098

# Table of archaeological sites, historic properties and historic districts located within the project area or within a 0.25-miles radius

Name	SHPO id #	IPRC id #	Distance/Direction	Description	NRHP (listed, eligible, non-eligible, no data)
None	-	-	-	-	-

## Table of cultural resources surveys conducted within the project area or within a 0.25-miles radius.

Author	Phase/Title	Year SHPO / IPR		Results	Distance/ Direction
Juan González	IA-IB/ Mar Chiquita View	2001	ICP/CAT- MT-01-10- 05	Negative	0.05 mi NE
Armando Martí	IA/ Mar Chiquita Beach Resort	1990	ICP/CAT- MT-90-02- 03	Positive. Eight Pre-Columbian sites located more than 0.25 miles away. The nearest are MA0100017 and MA0100044	0.15 mi N
Carlos Ayes	IA-IB/ Vista del Atlántico	2000	ICT/CAT- MT-00-09- 04	Negative	0.18 mi N

REGROW PUERTO RICO PROGRAM

**Section 106 NHPA Effect Determination** 

**Subrecipient: JW Fresh Fields LLC** 

PR-RGRW-01098

Project Location (Street Address): Bo. Boquilla Sector El Alto Carr 685 Km 4.9 Int.

Calle Dolores Natal

City: Manatí, PR

GOVERNMENT OF PUERTO RICO

## Project (PR-RGRW-01098) Location – Area of Potential Effect Map (Aerial)



## Area of Potential Effect

Puerto Rico Department of Housing ReGrow

#### Application ID: PR-RGRW-01098

JW FRESH FIELDS LLC Bo Boquilla Sector El Alto Carr 685 Km 4.9 Int Calle Dolores Natal Manati, PR 00674 Catastro: 016-000-006-32-001 Lat: 18.468425, Lon: -66.490161



## Legend

PR-RGRW-01098 Applicant Structure

Area of Potential Effect PR-RGRW-01098 Parcel

CRIM Parcels





Centro de Recaudación de Ingresos Municipales (CRIM) https://catastro.crimpr.net/cdprpc/

REGROW PUERTO RICO PROGRAM

**Section 106 NHPA Effect Determination** 

**Subrecipient: JW Fresh Fields LLC** 

PR-RGRW-01098

Project Location (Street Address): Bo. Boquilla Sector El Alto Carr 685 Km 4.9 Int.

Calle Dolores Natal

City: Manatí, PR

GOVERNMENT OF PUERTO RICO

## Project (PR-RGRW-01098) Location - Aerial Map



## Location: Aerial Map

Puerto Rico Department of Housing ReGrow

### Application ID: PR-RGRW-01098

JW FRESH FIELDS LLC Bo Boquilla Sector El Alto Carr 685 Km 4.9 Int Calle Dolores Natal Manati, PR 00674 Catastro: 016-000-006-32-001 Lat: 18.468425, Lon: -66.490161





PR-RGRW-01098

PR-RGRW-01098 Parcel CRIM Parcels





#### Source

Centro de Recaudación de Ingresos Municipales (CRIM) https://catastro.crimpr.net/cdprpc/

REGROW PUERTO RICO PROGRAM

**Section 106 NHPA Effect Determination** 

**Subrecipient: JW Fresh Fields LLC** 

PR-RGRW-01098


**Project Location** (Street Address): Bo. Boquilla Sector El Alto Carr 685 Km 4.9 Int.

Calle Dolores Natal

City: Manatí, PR

GOVERNMENT OF PUERTO RICO

## Project (PR-RGRW-01098) Location - USGS Topographic Map



REGROW PUERTO RICO PROGRAM

**Section 106 NHPA Effect Determination** 

**Subrecipient: JW Fresh Fields LLC** 

PR-RGRW-01098

Project Location (Street Address): Bo. Boquilla Sector El Alto Carr 685 Km 4.9 Int.

Calle Dolores Natal



City: Manatí, PR

## Project (PR-RGRW-01098) Location – Soils Map



## Soils Map

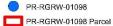
Puerto Rico Department of Housing ReGrow

#### Application ID: PR-RGRW-01098

JW FRESH FIELDS LLC Bo Boquilla Sector El Alto Carr 685 Km 4.9 Int Calle Dolores Natal Manati, PR 00674 Catastro: 016-000-006-32-001 Lat: 18.468425, Lon: -66.490161



#### Legend



Soil Map Unit Symbol

0.025 0.05 km

#### Soil Map Unit Symbol

- \* CcE Caracoles loam, 20 to 40 percent slopes
- GeC Guerrero sand, 2 to 12 percent slopes
- \* IsC Islote sandy clay loam, 2 to 12 percent slopes

#### Source

Natural Resources Conservation Service (NRCS) Gridded Soil Survey Geographic Database (gSSURGO) https://data.nal.usda.gov/dataset/soil-survey-geographic-database-ssurgo



PR-RGRW-01098

**Project Location** (Street Address): Bo. Boquilla Sector El Alto Carr 685 Km 4.9 Int.

Calle Dolores Natal

City: Manatí, PR

GOVERNMENT OF PUERTO RICO

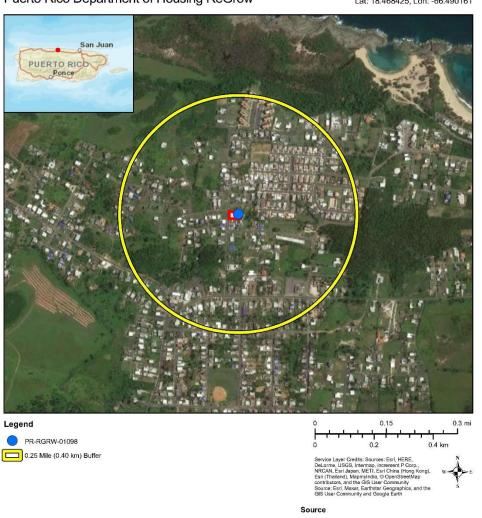
## Project (PR-RGRW-01098) Location with Previous Investigations - Aerial Map



## Previous Investigations: Aerial Map Puerto Rico Department of Housing ReGrow

#### Application ID: PR-RGRW-01098

JW FRESH FIELDS LLC Bo Boquilla Sector El Alto Carr 685 Km 4.9 Int Calle Dolores Natal Manati, PR 00674 Catastro: 016-000-006-32-001 Lat: 18.468425, Lon: -66.490161



REGROW PUERTO RICO PROGRAM

**Section 106 NHPA Effect Determination** 



PR-RGRW-01098

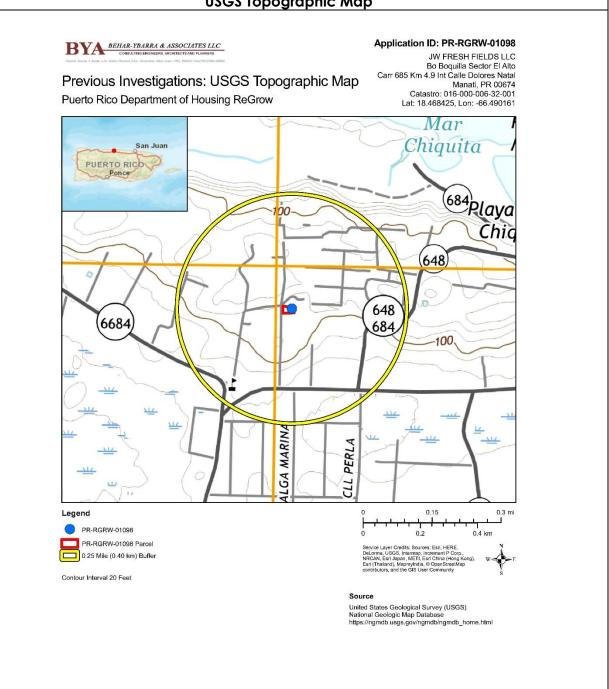
**Project Location** (Street Address): Bo. Boquilla Sector El Alto Carr 685 Km 4.9 Int.

Calle Dolores Natal

City: Manatí, PR

GOVERNMENT OF PUERTO RICO

# Project (Parcel) Location with Previously Recorded Cultural Resources USGS Topographic Map



REGROW PUERTO RICO PROGRAM

**Section 106 NHPA Effect Determination** 

Subrecipient: JW Fresh Fields LLC

PR-RGRW-01098

**Project Location** (Street Address): Bo. Boquilla Sector El Alto Carr 685 Km 4.9 Int. Calle Dolores Natal



City: Manatí, PR

## Photograph Key



REGROW PUERTO RICO PROGRAM

Section 106 NHPA Effect Determination

Subrecipient: JW Fresh Fields LLC

PR-RGRW-01098

**Project Location** (Street Address): Bo. Boquilla Sector El Alto Carr 685 Km 4.9 Int.

Calle Dolores Natal

City: Manatí, PR

GOVERNMENT OF PUERTO RICO DEPARTMENT OF HOUSING



Photo #: 1

Date: March 11 2023

**Description (include direction):** Area where the new greenhouse will be placed, looking west.



Photo #: 2

Date: Date: March 11, 2023

**Description (include direction):** Project area, looking northwest.

12



October 20, 2022

## Arch. Carlos A. Rubio Cancela

Executive Director State Historic Preservation Officer Cuartel de Ballajá Bldg. San Juan, Puerto Rico

Re: Authorization to Submit Documents

Dear Arch. Rubio Cancela:

The U.S. Department of Housing (HUD) approved the allocations of Community Development Block Grant (CDBG-DR) funds on February 9, 2018. It also approved the allocation of Community Development Block Grant Mitigation (CDBG-MIT) funds on January 27, 2020. The purpose of these allocations is to address unsatisfied needs as a result of Hurricanes Irma and Maria in September 2017; and to carry out strategic and high-impact activities to mitigate disaster risks and reduce future losses.

To comply with the environmental requirements established by HUD, the Department of Housing of Puerto Rico (PRDOH) contracted Horne Federal LLC to provide environmental registry review services, among others, that will support the objectives of the agenda for both CDBG-DR and CDBG -MIT Programs.

In line to expedite the processes, Horne Federal LLC, is authorized to submit to the State Historic Preservation Officer, documentation of projects related to both the CDBG-DR and CDBG-MIT on behalf of PRDOH.

Cordially,

Juan C Pérez Bofill, P.E. M.Eng Director of Disaster Recovery CDBG DR-MIT



**Appendix 2** 



You are here: EPA Home > Green Book > National Area and County-Level Multi-Pollutant Information > Puerto Rico Nonattainment/Maintenance Status for Each County by Year for All Criteria Pollutants

## Puerto Rico Nonattainment/Maintenance Status for Each County by Year for All Criteria Pollutants

Data is current as of March 31, 2023

Listed by County, NAAQS, Area. The 8-hour Ozone (1997) standard was revoked on April 6, 2015 and the 1-hour Ozone (1979) standard was revoked on June 15, 2005.

\* The 1997 Primary Annual PM-2.5 NAAQS (level of 15  $\mu$ g/m³) is revoked in attainment and maintenance areas for that NAAQS. For additional information see the PM-2.5 NAAQS SIP Requirements Final Rule, effective October 24, 2016. (81 FR 58009)

Change the State:	
PUERTO RICO 🕶	GO

Important Notes Download National Dataset: dbf   xls   Da					Data	dictionary	(PDF)	
	NAAQS	Area Name	Nonattainment in Year	Redesignation to Maintenance	Classification	Whole or/ Part County	Population (2010)	State/ County FIPS Codes
<b>PUERTO</b>	RICO							
Arecibo Municipio	(2008)	Arecibo, PR	11 12 13 14 15 16 17 18 19 20 21 22 23	//		Part	32,185	72/013
Bayamon Municipio	Sulfur Dioxide (2010)	San Juan, PR	181920212223	//		Part	22,921	72/021
G-4	Sulfur	San Juan, PR	181920212223	//		Whole	28,140	72/033
Guaynabo Municipio	PM-10	Mun. of Guaynabo, PR	929394959697989900010203040506070809	02/11/2010	Moderate	Part	90,470	72/061
Guaynabo Municipio	Sulfur Dioxide (2010)	San Juan, PR	181920212223	//		Part	23,802	72/061
Colinga	Dioxide	Guayama-	181920212223	//		Part	23,401	72/123
San Juan Municipio	Sulfur	Con Iuon	181920212223	//		Part	147,963	72/127
Toa Baja Municipio		San Juan, PR	181920212223	//		Part	52,441	72/137

Important Notes

Discover. Connect. Ask.