# Environmental Assessment Determinations and Compliance Findings for HUD-assisted Projects 24 CFR Part 58

### **Project Information**

Project ID: PR-RGRW-20833059

Project Name: Terra Viva Finca Don Tono

Responsible Entity: Puerto Rico Department of Housing

Grant Recipient (if different than Responsible Entity): Not Applicable

**Program:** Re-Grow Puerto Rico Urban-Rural Agriculture Program

State/Local Identifier: Puerto Rico / Municipio of Barranquitas

**Preparer:** Steve Swick, RPG

Certifying Officer Name and Title: Sally Acevedo Cosme, Pedro De Leon Rodriguez,

Maria T. Torres-Bregon, Permit and Environmental Compliance Officers

Consultant (if applicable): HORNE LLP

Direct Comments to: Sally Acevedo Cosme

Project Location: SR 770, Km. 3, Barranquitas, PR 00794

Greenhouse latitude 18.220182, longitude -66.346695

Parcel cadastral # 220-000-008-29-000; 220-000-008-28

**Description of the Proposed Project** [24 CFR 58.32; 40 CFR 1508.25]: Purchase of greenhouse structure including tables, irrigation lines, PVC, crop profiles, tanks, pumps, and timer, 20-foot shipping container for storage, and solar system with capacity to produce 20kw daily, batteries, inverter, and plates. The greenhouse and the photovoltaic system will be placed on bare ground in close proximity to each other.

A Site Map is included, illustrating the location of the greenhouse and the photovoltaic system on the property.

**Statement of Purpose and Need for the Proposal** [40 CFR 1508.9(b)]: The Re-Grow Puerto Rico Urban-Rural Agriculture Program (Re-Build) will build agricultural capacity and is focused on promoting and increasing food security island wide and enhancing and expanding agricultural production related to economic revitalization and sustainable development activities. This agricultural project associated with the greenhouse placement is in keeping with the overall objectives of the economic development program.

**Existing Conditions and Trends** [24 CFR 58.40(a)]: The existing area for the proposed greenhouse placement is used for agricultural purposes. Therefore, there is no change in land use associated with this greenhouse placement.

## **Funding Information**

Grant Number	HUD Program	Funding Amount
B-18-DP-72-0001	CDBG-DR, Re-Grow Puerto Rico Urban-Rural Agriculture Program	\$41,279,480

Estimated Total HUD Funded Amount: \$63,167.82

Estimated Total Project Cost (HUD and non-HUD funds) [24 CFR 58.32(d)]: \$63,167.82

### Compliance with 24 CFR 58.5 and 58.6 Laws and Authorities

Record below the compliance or conformance determinations for each statute, executive order, or regulation. Provide credible, traceable, and supportive source documentation for each authority. Where applicable, complete the necessary reviews or consultations and obtain or note applicable permits of approvals. Clearly note citations, dates/names/titles of contacts, and page references. Attach additional documentation as appropriate.

Compliance Factors: Statutes, Executive Orders, and Regulations listed at 24 CFR §58.5 and §58.6	Are formal compliance steps or mitigation required?	Compliance determinations
STATUTES, EXECUTIVE ORDERS,	AND REGULATI	ONS LISTED AT 24 CFR 58.6
Airport Hazards  24 CFR Part 51 Subpart D	Yes No	This project consists only of purchase and installation of greenhouse and separate photovoltaic system along with a storage trailer for an agricultural project and will have no impact on any Airports. This topic is in compliance with the HUD's Airport Hazard regulations without further evaluation. The site is located 103,697 feet from the nearest airport. See the attached Airport map Runway Protection Zone.
Coastal Barrier Resources  Coastal Barrier Resources Act, as amended by the Coastal Barrier Improvement Act of 1990 [16 USC 3501]	Yes No	This project is not located in a CBRS Unit. The project is located 90,173 feet southeast of the nearest CBRS. Therefore, this project has no potential to impact a CBRS Unit and is in compliance with the Coastal Barrier Resources Act. See the attached CBRS map.
Flood Insurance Flood Disaster Protection Act of 1973 and National Flood Insurance Reform Act of 1994 [42 USC 4001-4128 and 42 USC 5154a]	Yes No	The project site is located in a Zone X, Panel 72000C1155H, 4/19/2005. The project does not require flood insurance or is excepted from flood insurance. See the attached Flood Map.

STATUTES, EXECUTIVE ORDERS,	AND RE	GULATI	ONS LISTED AT 24 CFR 58.5
Clean Air  Clean Air Act, as amended, particularly section 176(c) & (d); 40 CFR Parts 6, 51, 93	Yes	No	This project consists only of purchase and installation of equipment (greenhouse, storage trailer, photovoltaic system) for an agricultural site. The installation and operation of this project will have no impact and is in compliance with the Clean Air Act without further evaluation.
Coastal Zone Management Coastal Zone Management Act, sections 307(c) & (d)	Yes	No	This project is located 85,838 feet from the nearest Coastal Zone Management area and does not affect a Coastal Zone as defined in the state Coastal Management Plan. The project is in compliance with the Coastal Zone Management Act. See the attached CZMA map.
Contamination and Toxic Substances 24 CFR Part 58.5(i)(2)	Yes	No	This project consists of purchase and installation of equipment for an agricultural project and there are no toxic sites located within 3,000 feet of the project area. See the attached Toxics map.
Endangered Species Act of 1973, particularly section 7; 50 CFR Part 402	Yes	No 🔀	This project and proposed activity will have No Effect on listed species due to the nature of the activities involved in the project. The scope of work includes continued agricultural use of the property with no intention to cut down trees. Additionally, the project has no critical habitats in the area. This project is in compliance with the Endangered Species Act. See attached T&E Species map.
Explosive and Flammable Hazards  24 CFR Part 51 Subpart C	Yes	No	This project consists only of purchase and installation of a greenhouse, a storage trailer, and photovoltaic system. This project is in compliance with this citation without further evaluation.
Farmlands Protection	Yes	No	This project does not include any activities that could potentially convert

Farmland Protection Policy Act of 1981, particularly sections 1504(b) and 1541; 7 CFR Part 658		agricultural land to non-agricultural use. The project is in compliance with the Farmland Protection Policy Act. See the attached Farmlands map.
Floodplain Management  Executive Order 11988, particularly section 2(a); 24  CFR Part 55	Yes No	The project site is located in a Zone X, Panel 72000C1155H, 4/19/2005. The project is in compliance with Flood plain management requirements.
Historic Preservation  National Historic Preservation Act of 1966, particularly sections 106 and 110; 36 CFR Part 800	Yes No	The site was visited on 9/2/2021 by an SOI-qualified archaeologist. Documentation with photographs and maps was subsequently submitted to SHPO (attached). SHPO sent PRDOH documentation on October 4, 2021 with a finding of no historic properties affected with the project's Area of Potential Effects (See attached). This property is not considered historic or contributing to an historic district (See attached Historical map). The greenhouse will be installed on bare soil and the photovoltaic system will be installed on bare soil next to the greenhouse. There will be no ground disturbance. Therefore, this activity is in compliance.
Noise Abatement and Control  Noise Control Act of 1972, as amended by the Quiet Communities Act of 1978; 24 CFR Part 51 Subpart B	Yes No	This project consists only of purchase and installation of a greenhouse, storage trailer plus a photovoltaic system for an agricultural site. There will be no impact to or from the surrounding area from a noise perspective. This topic is in compliance with this citation without further evaluation.
Sole Source Aquifers  Safe Drinking Water Act of 1974, as amended, particularly section 1424(e); 40 CFR Part 149	Yes No	There are no sole source aquifers in Puerto Rico. The project is in compliance with this citation without further evaluation.

Wetlands Protection  Executive Order 11990, particularly sections 2 and 5		No	There are no wetlands within or in the vicinity of the project area. The project is in compliance with Executive Order 11990. See the attached Wetlands map.
Wild and Scenic Rivers  Wild and Scenic Rivers Act of 1968, particularly section 7(b) and (c)		No	The nearest Wild and Scenic River is 193,527 feet east of the project site. Therefore, this topic is in compliance with the citation. See the attached map.
ENVIRONMENTAL JUSTICE			
Environmental Justice  Executive Order 12898		No	Based on the scope of work for this project, there will be no impact on low-income or minority residents. The project is located in a rural area with little housing or other potentially sensitive areas nearby and has no negative implications on Environmental Justice. Therefore, the proposed activity complies with this section.

**Environmental Assessment Factors** [24 CFR 58.40; Ref. 40 CFR 1508.8 &1508.27] Recorded below is the qualitative and quantitative significance of the effects of the proposal on the character, features and resources of the project area. Each factor has been evaluated and documented, as appropriate and in proportion to its relevance to the proposed action. Verifiable source documentation has been provided and described in support of each determination, as appropriate. Credible, traceable and supportive source documentation for each authority has been provided. Where applicable, the necessary reviews or consultations have been completed and applicable permits of approvals have been obtained or noted. Citations, dates/names/titles of contacts, and page references are clear. Additional documentation is attached, as appropriate. **All conditions, attenuation or mitigation measures have been clearly identified.** 

**Impact Codes**: Use an impact code from the following list to make the determination of impact for each factor.

- (1) Minor beneficial impact
- (2) No impact anticipated
- (3) Minor Adverse Impact May require mitigation
- **(4)** Significant or potentially significant impact requiring avoidance or modification which may require an Environmental Impact Statement

	Impact		
Environmental Assessment Factor	Impact Code	Impact Evaluation	
LAND DEVELOP	MENT	<u>I</u>	
Conformance with Plans / Compatible Land Use and Zoning / Scale and Urban Design	2	The proposed action is continued agricultural use of property which is compatible with existing land use. There is no urban design associated with this rural, agricultural site.	
Soil Suitability/ Slope/ Erosion/ Drainage/ Storm Water Runoff	2	The soil is currently in agriculture. The landscape is characterized with steep slopes and the ground surface is eroded. Landslide susceptibility on the project site is moderate (see Landslide Susceptibility map).	
Hazards and Nuisances including Site Safety and Noise	2	There are no specific environmental hazards that have been identified for this site. The site is not in a high Noise Level area, nor will the project generate any additional noise. Additionally, the project does not include housing or such to where inhabitants would be affected.	
Energy Consumption	2	The project should not trigger any additional energy consumption since the project is agricultural and includes a photovoltaic system to offset the need for additional energy.	
Environmental Assessment Factor	Impact Code	Impact Evaluation	
SOCIOECONOA	AIC .		
Employment and Income Patterns	1	The project is not anticipated to have a significar impact on Employment and Income Pattern However, since the project will include an economi component, it may aid in restoring some employmen opportunities and income patterns.	
Demographic Character Changes, Displacement	2	The proposed project will not alter the demographic characteristics of Barranquitas, PR. The project wallow for displaced community members to return to agricultural activities.	

Environmental Assessment Factor	Impact Code	Impact Evaluation			
COMMUNITY FA	COMMUNITY FACILITIES AND SERVICES				
Educational and Cultural Facilities	2	The proposed project will have no impact on educational or cultural facilities.			
Commercial Facilities	2	The proposed project may aid in restoring the demand for local commercial services; however, not to the point of putting undue pressure on commercial facilities.			
Health Care and Social Services	2	The proposed project will have no impact on Health Care and Social Services.			
Solid Waste Disposal / Recycling	2	The proposed project will have no impact on Solid Waste Disposal / Recycling services. The products and by-products are agricultural, and any waste would be biodegradable.			
Wastewater / Sanitary Sewers	2	The proposed project will have no impact on Wastewater / Sanitary Sewers. There will be little to no additional runoff associated with the project.			
Water Supply	2	The proposed project will require additional water supply but not from a municipal water the supply. The water will come from onsite water wells. The amount of water needed to irrigate the agriculture associated with the greenhouse would not cause on undue burden on the aquifer associated with the private water well.			
Public Safety - Police, Fire and Emergency Medical	2	The proposed project will have no impact on Public Safety.			
Parks, Open Space and Recreation	2	The proposed project will have no impact to Parks, Open Space and Recreation. The property being used is agricultural and it will continue as agricultural use.			
Transportation and Accessibility	2	The proposed project will have no impact to Transportation and Accessibility nor any infrastructure on Puerto Rico.			

Environmental Assessment Factor	Impact Code	Impact Evaluation
NATURAL FEATURES		
Unique Natural Features, Water Resources	2	The proposed project will be situated on previous agriculture property and will have no impact to unique natural features or water resources.
Vegetation, Wildlife	2	The proposed project will occur in land previously used for agricultural purposes and will continue in that capacity. There may be wildlife attracted to the greenhouse but no negative impact on wildlife.
Other Factors		Not applicable.

Additional Studies Performed: Not applicable

**Field Inspection** (Date and completed by): September 2, 2021, Eminett Jimenez Ramos, SOI-qualified Archaeologist.

#### List of Sources, Agencies and Persons Consulted [40 CFR 1508.9(b)]:

FAA, National Plan for Integrated Airport Systems: www.faa.gov/airports/planning\_capacity/npias/reports/NPIAS-Report-2017-2021-Appendix-B-Part6.pdf

John H. Chafee Coastal Barrier Resources System, Puerto Rico map. www.fws.gov/CBRA/Maps/Locator/PR.pdf

National Park Service, National Registry of Natural Landmarks. <a href="https://www.nature.nps.gov/nnl/docs/NNLRegistry.pdf">www.nature.nps.gov/nnl/docs/NNLRegistry.pdf</a>

US Fish and Wildlife Service, Wild and Scenic Rivers – correspondence to Agency on October 16, 2018

National Wild and Scenic Rivers System: <a href="https://www.rivers.gov/puerto-rico.php">www.rivers.gov/puerto-rico.php</a>

Puerto Rico Community Development Block Grant Disaster Recovery Action Plan, July 2018. www.cdbg-dr.pr.gov/en/action-plan/

Programmatic Agreement among the Federal Emergency Management Agency, the Puerto Rico State Historic Preservation Office and the Central Office for Recovery,

Reconstruction and Resilience – amended to include the Puerto Rico Department of Housing. (Appendix F)

Sierra Research for Office of Mobile Sources. US Environmental Protection Agency. Report No. SR93-03-02, Evaluation of Methodologies to Estimate Nonroad Mobile Source Usage, March 19, 1993: <a href="http://nepis.epa.gov/Exe/ZyPURL.cgi?Dockey=9100UR51.txt">http://nepis.epa.gov/Exe/ZyPURL.cgi?Dockey=9100UR51.txt</a>

US Environmental Protection Agency, National Ambient Air Quality Standards, Nonattainment Areas for Criteria Pollutants (Green Book): www3.epa.gov/airquality/greenbook/anayo\_pr.html

US EPA, Environmental Topics, Air Topics: <a href="https://www.epa.gov/environmental-topics/air-topics">www.epa.gov/environmental-topics/air-topics</a>

US Fish and Wildlife Service, Environmental Conservation Online System: https://ecos.fws.gov/ecp0/reports/species-listed-by-state-report?state=PR&status=listed

Federal Emergency Management Agency, Flood Mapping Service: https://msc.fema.gov/portal/home (compilation of numerous maps)

Puerto Rico Planning Board, Communication regarding Floodplain Management, November 29, 2018.

US Fish and Wildlife Service, National Wetlands Inventory: www.fws.gov/wetlands/data/mapper.html (compilation of numerous maps)

US Army Corps of Engineers, Jacksonville District, Antilles Section, Communication regarding Wetlands Management, November 13, 2018.

Puerto Rico Coastal Zone Management Program Plan, September 2009.

Puerto Rico Planning Board, Communication regarding Coastal Zone Management, November 16, 2018 (No response).

US EPA, Sole Source Aquifers. Esri HERE, Garmin, NOAA, USGS, EPA.

US Fish and Wildlife Service, Caribbean Ecological Services Field Office. E-mail communication regarding October 23, 2018 letter on Threatened and Endangered Species and Critical Habitats.

NOAA Fisheries / National Marine Fisheries Service, NEPA Coordinator Southeast Regional Office. Communication on October 16, 2018 regarding designated critical habitat. (No response).

US Geological Survey, Data Release of May Showing Concentration of Landslides Caused by Hurricane Maria, https://doi:10.5066/F7JD4VRF

**List of Permits Obtained:** None required.

**Public Outreach** [24 CFR 58.43]: The local community has been very proactive in the recovery process. PRSTRT has worked closely with the agricultural community.

**Cumulative Impact Analysis** [24 CFR 58.32]: In accordance with 24 CFR 58.32 (Aggregation), there are no cumulative impacts associated with the placement of the greenhouse on this agricultural site.

**Alternatives** [24 CFR 58.40(e); 40 CFR 1508.9]

No Action Alternative [24 CFR 58.40(e)]:

The 'No-Action' alternative would mean that the applicant would not receive federal funding to provide for the greenhouse and equipment which would inhibit the economic growth opportunity that the applicant would not otherwise have under the PRDOH Re-Grow Puerto Rico program. As a result, these owners may not be able to experience the growth needed to recover and expand their agriculture activities. A provision of the grant allows for economic development for businesses. The No-Action alternative would not allow for this economic development for this applicant.

**Summary of Findings and Conclusions:** The proposed activity has been found to not have any adverse effects on the environment nor is there the requirement for further consultation with any agency. There are no environmental review topics addressed that result in the need for formal compliance steps or the requirement for mitigation.

## Mitigation Measures and Conditions [40 CFR 1505.2(c)]

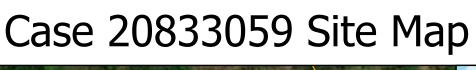
Summarize below all mitigation measures adopted by the Responsible Entity to reduce, avoid, or eliminate adverse environmental impacts and to avoid non-compliance or non-conformance with the above-listed authorities and factors. These measures/conditions must be incorporated into project contracts, development agreements, and other relevant documents. The staff responsible for implementing and monitoring mitigation measures should be clearly identified in the mitigation plan.

Law, Authority, or Factor	Mitigation Measure

Determination:
Finding of No Significant Impact [24 CFR 58.40(g)(1); 40 CFR 1508.27]
The project will not result in a significant impact on the quality of the human environment.
Finding of Significant Impact [24 CFR 58.40(g)(2); 40 CFR 1508.27]
The project may significantly affect the quality of the human environment.
Preparer Signature: Date: 10/12/2021
Name/Title/Organization: Steve Swick, RPG; Senior Manager; HORNE LLP
Certifying Officer Signature: Value Date: Oct. 13, 2021
Name/Title: Maria T. Torres-Bregon, Permits and Environmental Compliance Officer

This original, signed document and related supporting material must be retained on file by the Responsible Entity in an Environmental Review Record (ERR) for the activity/project (ref: 24 CFR Part 58.38) and in accordance with recordkeeping requirements for the HUD program(s).



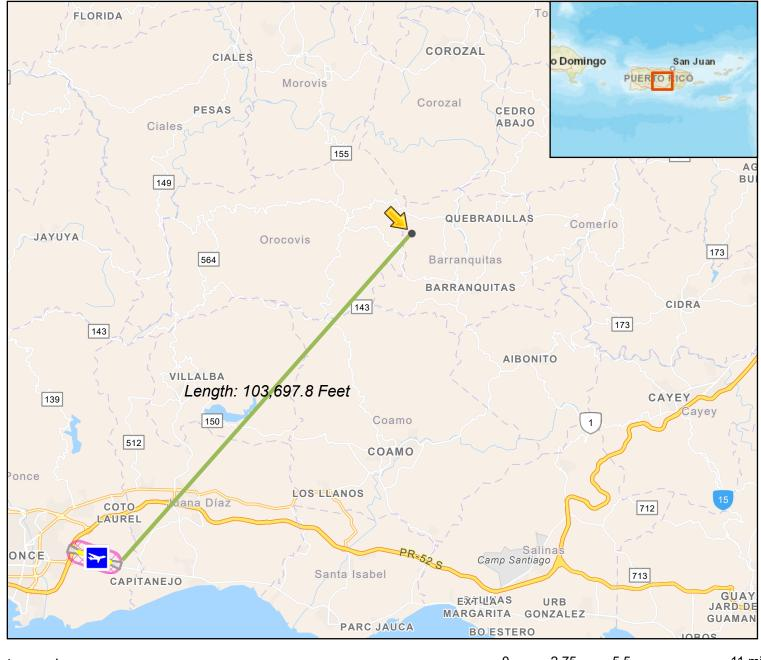














Military Airports 15,000ft Buffer

Civilian Airports 2,500ft Buffer

Military Accident Protection Zones APZ 2

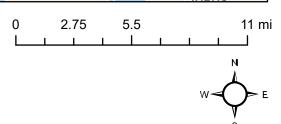
Military Accident Protection Zones APZ 1

Runway Protection Zones

Airport Runways

Major

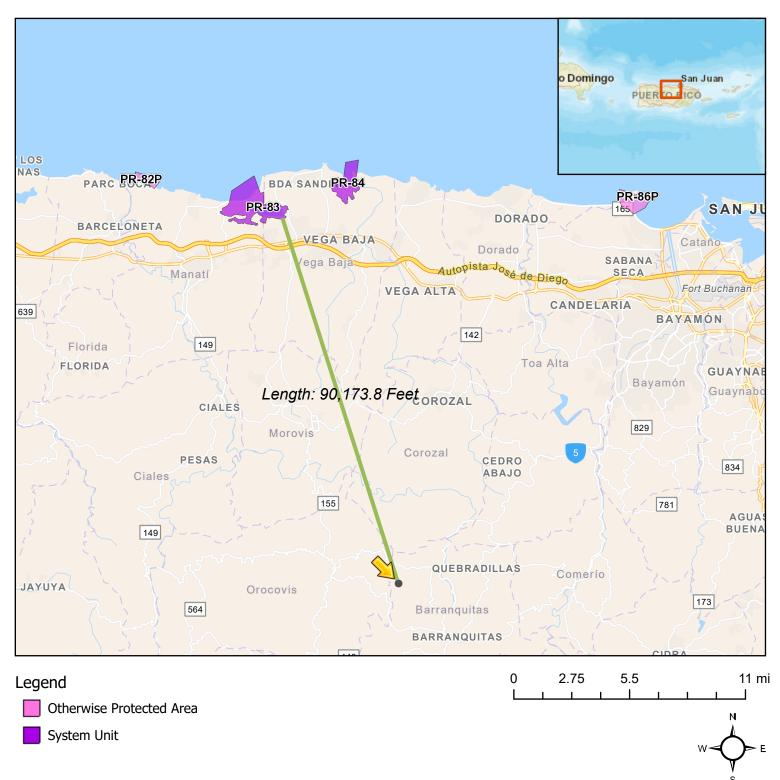
Minor Airport



Runway Protection Zones Major Civil and Military Airports

Terra Viva Finca Don Tono SR 770, Km. 3, Barranquitas, PR 00794 220-000-008-29-000 18.219885, -66.346762

## Case 20833059 CBRS

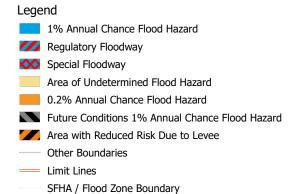


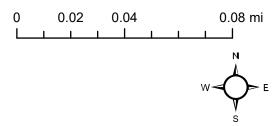
U.S. Fish and Wildlife Service Coastal Barrier Resources Act Program

Terra Viva Finca Don Tono SR 770, Km. 3, Barranquitas, PR 00794 220-000-008-29-000 18.219885, -66.346762

## Case 20833059 Flood Map







FEMA Map Service Flood Insurance Rate Maps



## Case 20833059 CZM



Coastal Zone Management Act

**NOAA** 

## **Toxic and Hazardous Facilities Puerto Rico Department of Housing ReGrow**

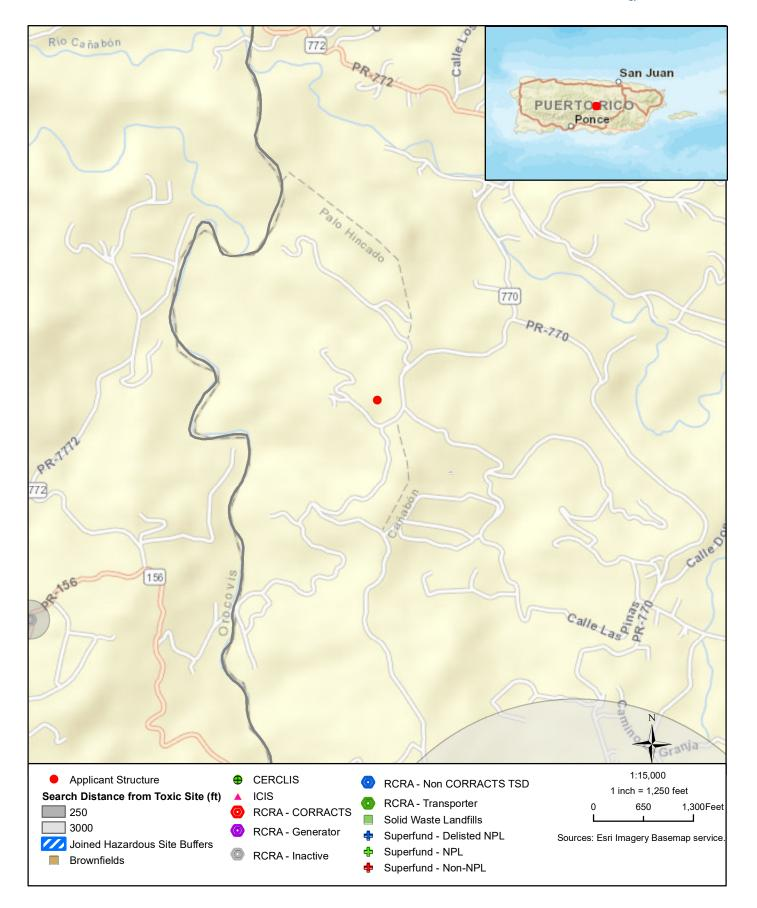
Latitude: 18.2198 Longitude: -66.3467



(H) HORNE

Application ID#: PR-RGRW-20833059

Address: State Rd 770 KM 3, Barranquitas, PR 00794

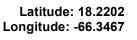


## **Endangered Species Puerto Rico Department of Housing**

## **ReGrow**

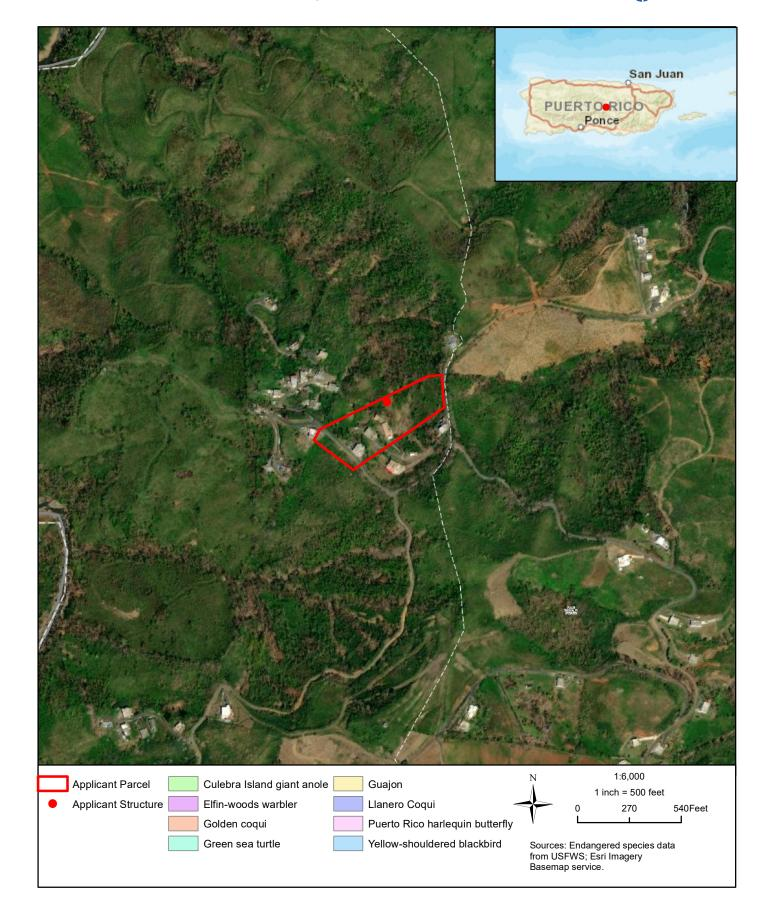
Application ID#: PR-RGRW-20833059

Address: State Rd 770 KM 3, Barranquitas, PR 00794





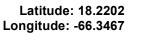




## **Farmland Protection Puerto Rico Department of Housing ReGrow**

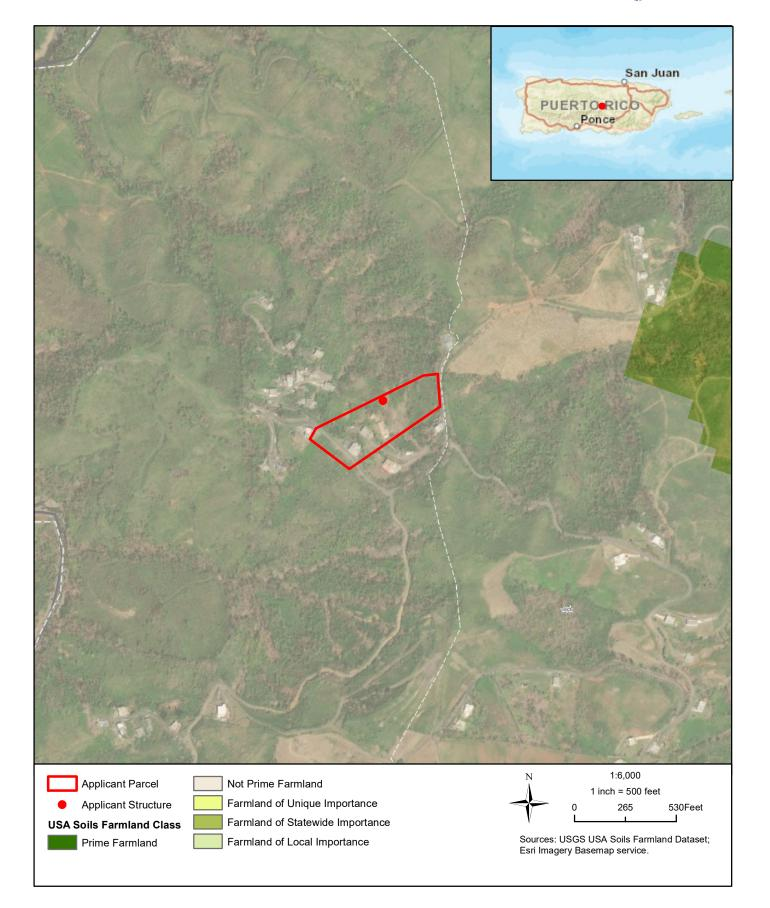
Application ID#: PR-RGRW-20833059

Address: State Rd 770 KM 3, Barranquitas, PR 00794





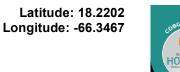
(H) HORNE



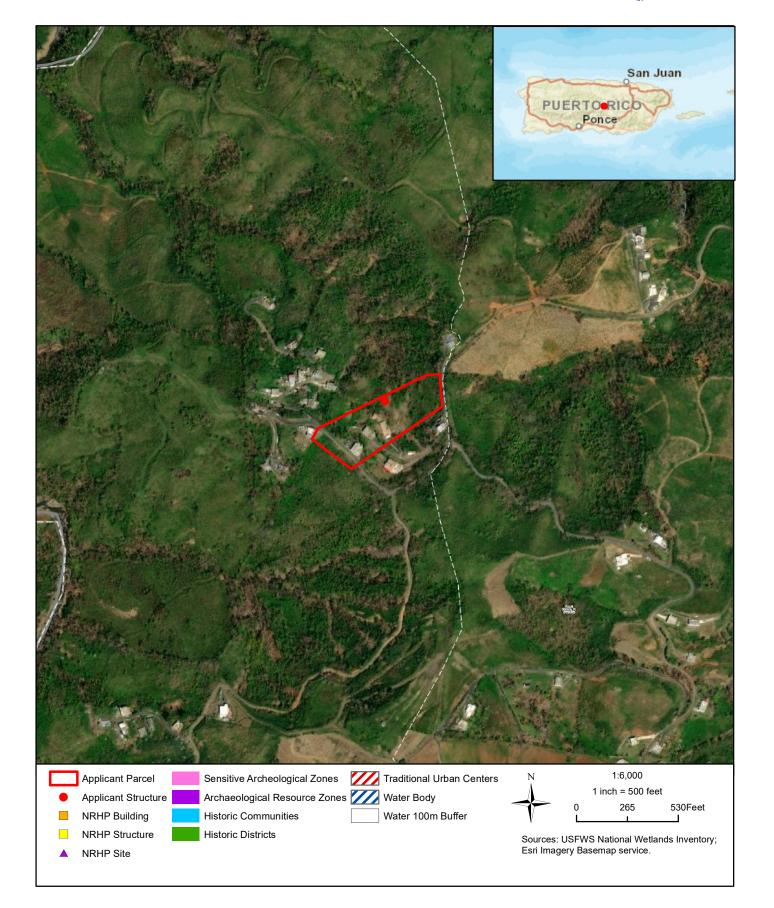
## Historic Preservation Puerto Rico Department of Housing ReGrow

Application ID#: PR-RGRW-20833059

Address: State Rd 770 KM 3, Barranquitas, PR 00794

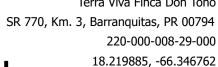




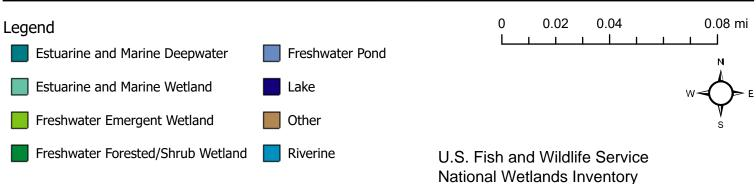




## Case 20833059 Wetlands









## Case 20833059 Wild & Scenic 18.219885, -66.346762



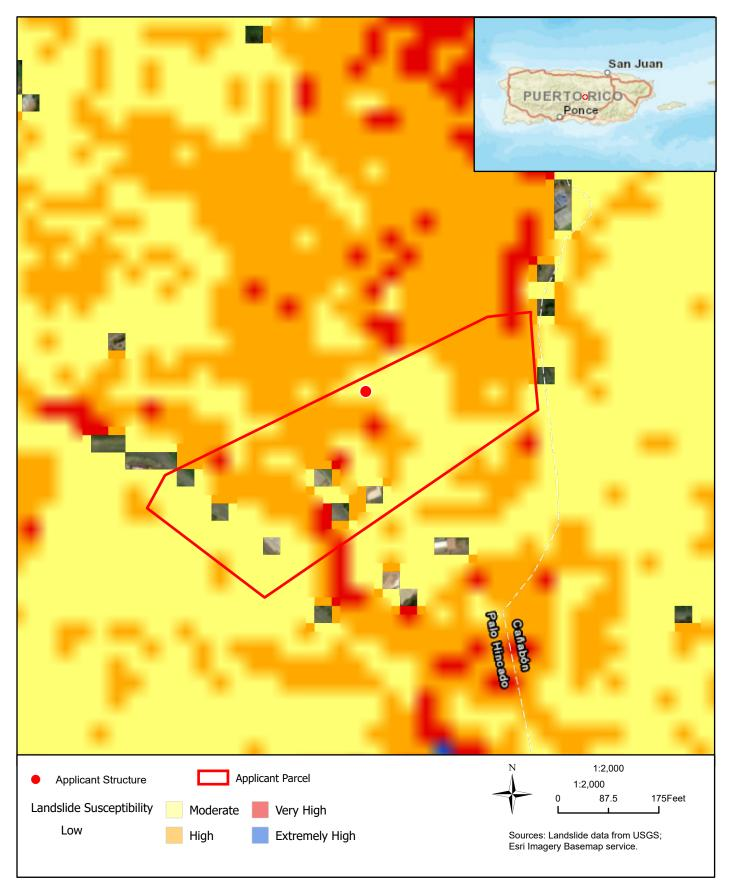
National Wild and Scenic Rivers System National Park Service

## Landslide Susceptibility Puerto Rico Department of Housing ReGrow

Application ID#: PR-RGRW-20833059

Address: State Rd 770 KM 3, Barranquitas, PR 00794





PUERTO RICO 2017 DISASTER RECOVERY, CDBG-DR PROGRAM REGROW PUERTO RICO PROGRAM Section 106 NHPA Effect Determination	GOVERNMENT OF PUERTO RICO DEPARTMENT OF HOUSEACT
Applicant: Terra Viva Finca Don Toño	,
Project Location (Street Address): SR 770, KM. 3	City: Barranquitas

<b>TPID</b> (Número de Catastro): 220-000-008-28-000 & 220-000-008-29-000		
Type of Undertaking:		
□ Substantial Repair		
✓ New Construction		
Property Size (acres): 5.65		

SOI-Qualified Archaeologist: Site Visit by: Eminett Jimenez Ramos

Date Reviewed: Site visited on: September 2, 2021.

In compliance with Section 106 of the National Historic Preservation Act (NHPA), the Program is responsible for identifying historic properties listed in the NRHP and any properties not listed that would be considered eligible for listing that are located within the geographic area of potential effects (APE) of the proposed project and assessing the potential effects of its undertakings on these historic properties.

#### **Project Description (Undertaking)**

The undertaking consists of the construction of a new greenhouse and the installation of new solar panels near the boundary of the combined parcels. The land is organized in terraces and the owners will construct the proposed structures on the middle terrace close to the property boundary.

#### **Area of Potential Effects**

As defined in 36 CFR §800.16(d), the area of potential effects (APE) is the geographic area or areas within which an undertaking may directly or indirectly cause changes in the character or use of historic properties if any such properties exist. Based on this definition and the nature and scope of the Undertaking, the APE has been defined as the area potentially impacted by ground disturbing activities related to the construction of the new greenhouse and solar panels (see Area of Potential Effect Map).

#### **Identification of Historic Properties – Archaeology**

A Program contracted Historic Preservation Specialist meeting the Secretary of the Interior's Professional Qualification Standards (36 CFR Part 61) conducted background research to identify archaeological surveys, previously recorded archaeological sites, and National Register districts within a 0.5-mile radius. Background research indicates no resources are present within the 0.5-mile study area. The closest identified cultural resources, Cueva del Indio to the northeast and Palo Hincado to the south, are both approximately 2-miles from the project APE.

The landscape is characterized as steep and is not suitable for settlement activities of prehistoric cultures. Additionally, the review of existing background information found that the proposed project area is not within the boundaries of a National Register of Historic Places (NRHP)-eligible /listed nor to a Traditional Urban Center / Historic District.

Applicant: Terra Viva Finca Don Toño  Project Location (Street Address): SR 770, KM. 3	City: Barranguitas
Applicants Torre Vive Fines Dan Torre	•
Section 106 NHPA Effect Determination	
ReGrow Puerto Rico Program	GOVERNMENT OF PUERTO RICO
PUERTO RICO 2017 DISASTER RECOVERY, CDBG-DR PROGRAM	

The proposed construction APE was visually inspected on September 2, 2021. The ground surface was eroded with moderate to good surface visibility. Visual inspection of the exposed surface found no evidence of cultural materials within the construction APE.

#### **Determination:**

The review of existing background information and the results of an archaeological site visit indicate no historic properties or cultural resources are within the 0.5-mile radius study area or within the construction APE. Visual inspection of the construction APE found no evidence of cultural materials. Impacts from residential construction and generational land use for agriculture have altered the landscape. In addition, landslides occurred in the area following Hurricane María and were subsequently cleaned and leveled where possible and in some locations filled and stabilized with gravel. Characterized by steep slopes over 30 degrees (57.7%), the topography is considered excessive for prehistoric settlement patterns.

The review of existing background information found that the proposed project area is not within the boundaries or visual APE of a National Register of Historic Places (NRHP)-eligible /listed nor to a Traditional Urban Center / Historic District.

The Program has determined the undertaking will not affect any historic properties and that a determination of **No Historic Properties Affected** is appropriate for this project.

PUERTO RICO 2017 DISASTER RECOVERY, CDBG-DR PROGRAM	
REGROW PUERTO RICO PROGRAM	GOVERNMENT OF PUERTO RICO
Section 106 NHPA Effect Determination	SEPARIMENT OF HOUSE
Applicant: Terra Viva Finca Don Toño	
Project Location (Street Address): SR 770, KM. 3	City: Barranquitas

### Recommendation (Please keep on same page as SHPO Staff Section)

Recommendation (Freuse Reep on Same page as Sin & Stan Section)
The Puerto Rico Department of Housing requests that the Puerto Rico SHPO concur that the following determination is appropriate for the undertaking (Choose One):
<ul> <li>☑ No Historic Properties Affected</li> <li>☐ No Adverse Effect</li> <li>Condition (if applicable):</li> </ul>
☐ Adverse Effect Proposed Resolution (if appliable)

## This Section is to be Completed by SHPO Staff Only

2000	•,
The Puerto Rico State Historic Preservation Office has reviewe and:	d the above information
$\square$ <b>Concurs</b> with the information provided.	
$\square$ <b>Does not concur</b> with the information provided.	
Comments:	
Carlos Rubio-Cancela State Historic Preservation Officer	Date:



Applicant: Terra Viva Finca Don Toño

Project Location (Street Address): SR 770, KM. 3

City: Barranquitas

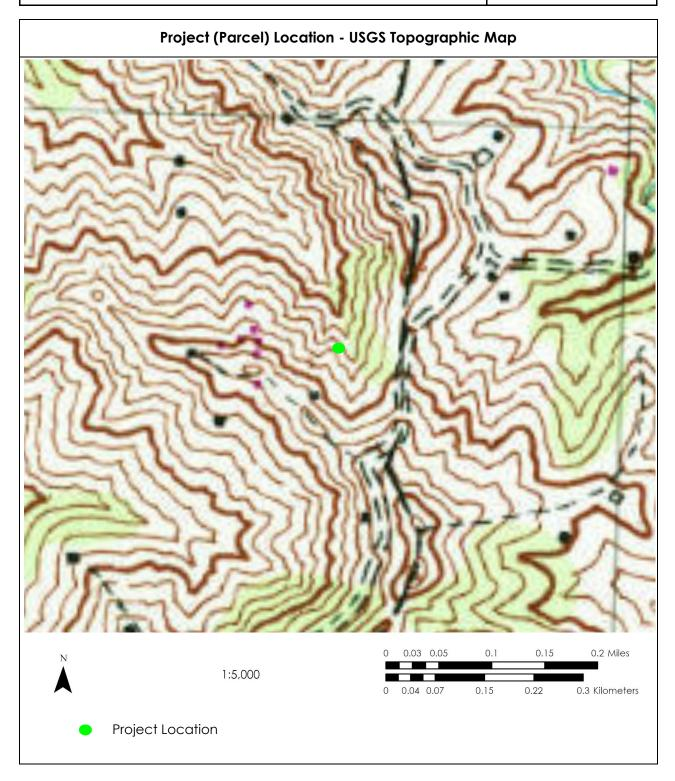
## Proposed Project Location - Aerial Map





Applicant: Terra Viva Finca Don Toño

Project Location (Street Address): SR 770, KM. 3 City: Barranquitas





Applicant: Terra Viva Finca Don Toño

Project Location (Street Address): SR 770, KM. 3

City: Barranquitas

## Project (Parcel) Location – Area of Potential Effect Map (Aerial) Image © 2021 Maxar Technologies 200 Feet 1:1,000 30 0 5 10 40 Meters **Project Location** Area of Potential Effect Location of Existing greenhouse



Applicant: Terra Viva Finca Don Toño

Project Location (Street Address): SR 770, KM. 3

City: Barranquitas



Photo #:1

**Date:** 9/2/2021

**Description (include direction):** Northeast

View from the house towards the proposed project main entrance.



**Photo #:** 2

**Description (include direction):** Southeast

**Date:** 9/2/2021

View of the house and terrace. Yellow arrow points to a gabion wall. The red arrow points at the slope to the left of the photo.



Applicant: Terra Viva Finca Don Toño

Project Location (Street Address): SR 770, KM. 3

**City: Barranquitas** 



**Photo #:** 3

) 1

**Description (include direction):** West

**Date:** 9/2/2021

View of the existent greenhouse.



**Photo #:** 4

**Description (include direction):** Northwest

**Date:** 9/2/2021

Behind the greenhouse towards the property limits.



Applicant: Terra Viva Finca Don Toño

Project Location (Street Address): SR 770, KM. 3 City: Barranquitas



**Photo #:** 5

**Date:** 9/2/2021

**Description (include direction):** East Image of the lower side of farm, owners' home at the top right of image.



**Photo #:** 6

**Date:** 9/2/2021

**Description (include direction):** Northwest

Image of the lower side of farm. Area where the arrow is place will be cut and leveled to accommodate the solar panels.



Applicant: Terra Viva Finca Don Toño

Project Location (Street Address): SR 770, KM. 3 City: Barranquitas



**Photo #:** 7

**Description (include direction):** Southwest

**Date:** 9/2/2021

View up towards the house.



**Photo #:** 8

**Description (include direction):** Northeast

**Date:** 9/2/2021

The area in red is where the additional greenhouse and the solar panels will be located.



### **GOVERNMENT OF PUERTO RICO**

STATE HISTORIC PRESERVATION OFFICE

Executive Director I Carlos A. Rubio-Cancela I carubio@prshpo.pr.gov

October 04, 2021

### Lauren Bair Poche

HORNE- Architectural Historian Manager 10000 Perkins Rowe, Suite 610 Bldg G Baton Rouge, LA 70810

SHPO: 10-04-21-02 SUBMISSIONS 20210916 PUERTO RICO DISASTER RECOVERY, CDBG-DR RE-GROW PR URBAN-RURAL AGRICULTURAL PROGRAM, PR-RGRW-2083059, TERRA VIVA-FINCA DON TOÑO, PR-770 KM 3, BARRANQUITAS, PUERTO RICO

Dear Ms. Poche.

Our Office has received and reviewed the above referenced project in accordance with 54 USC 306108 (commonly known as Section 106 of the National Historic Preservation Act, as amended) and 36 CFR Part 800: Protection of Historic Properties from the Advisory Council on Historic Preservation. The State Historic Preservation Officer (SHPO) is to advise and assist federal agencies and other responsible entities when identifying historic properties, assessing effects upon them, and considering alternatives to avoid or reduce the project's effects.

Our records support your finding of **no historic properties affected** within the project's Area of Potential Effects.

Please note that should the Agency discover other historic properties at any point during project implementation, you should notify the SHPO immediately. If you have any questions concerning our comments, do not hesitate to contact our Office.

Sincerely,

Carlos A. Rubio-Cancela

my afantis

State Historic Preservation Officer

CARC/GMO/LGC





September 16, 2021

Carlos A. Rubio Cancela Director Ejecutivo Oficina Estatal de Conservación Histórica Cuartel de Ballajá (Tercer Piso)

Puerto Rico Disaster Recovery, CDBG-DR Re-Grow PR Urban-Rural Agricultural (Re-Grow PR) Program

Section 106 NHPA Effect Determination Submittal: SR 770, KM. 3, Barranquitas, Puerto Rico (Case PR-RGRW-2083059) and SR 453 Piletas Castro, Lares, Puerto Rico (Case PR-RGRW-21534182)

Dear Architect Rubio Cancela,

On February 9, 2018, an allocation of Community Development Block Grant - Disaster Recovery (CDBG-DR) funds was approved by the United States Department of Housing and Urban Development (HUD) under the Federal Register Volume 83, No. 28, 83 FR 5844, to assist the Commonwealth of Puerto Rico in meeting unmet needs in the wake of Hurricanes Irma and Maria. On August 14, 2018, an additional \$8.22 billion recovery allocation was allocated to Puerto Rico under the Federal Register Volume 83, No. 157, 83 FR 40314. With these funding allocations, the Puerto Rico Department of Housing (PRDOH) aims to lead a comprehensive and transparent recovery for the benefit of Puerto Rico residents. To faithfully comply with HUD's environmental requirements, the Puerto Rico Department of Housing contracted Horne Federal, LLC (HORNE) to provide environmental records review services that will support the Department's objectives Puerto Rico Housing (PRDOH) for CDBG-DR. The purpose of the Re-Grow PR Program is to promote and increase food security island-wide, enhance and expand agricultural production related to economic revitalization and development activity.

On behalf of PRDOH and the subrecipient, the Puerto Rico Science, Technology and Research Trust (PRSTRT), we are submitting documentation for new construction activities proposed at SR 453 Piletas Castro, Lares and SF 770, KM. 3, Barranquitas.

At SF 770, KM. 3, Barranquitas (PR-RGRW-2083059), the undertaking consists of the construction of a new greenhouse and the installation of new solar panels near the boundary of the combined parcels that compose the property. The land is organized in terraces and the owners will construct the proposed structures on the middle terrace close to the property boundary.

At SR 453 Piletas Castro, Lares (Case PR-RGRW-21534182), the undertaking consists of the construction of an additional greenhouse to the West of the present Green House. The terrain consists of calcareous rock and the owners had to break the rock to level and accommodate the existing greenhouse. It is anticipated that similar site preparation work will be required for the construction of the new greenhouse.



Based on the submitted documentation, the Program requests a concurrence with a determination of No Historic Properties Affected is appropriate for both proposed projects

Please contact me by email at <a href="mailto:lauren.poche@hornellp.com">lauren.poche@hornellp.com</a> or phone at 225-405-7676, or Ms. Eminett Jimenez Ramos by email at <a href="mailto:lauren.poche@hornellp.com">lauren.poche@hornellp.com</a> or by phone at 939-236-6275 with any questions or concerns.

Kindest regards,

Lauren Bair Poche

Architectural Historian, Historic Preservation Manager

**Enclosures** 

PUERTO RICO 2017 DISASTER RECOVERY, CDBG-DR PROGRAM REGROW PUERTO RICO PROGRAM Section 106 NHPA Effect Determination	GOVERNMENT OF PUERTO RICO DEPARTMENT OF HOUSING
Applicant: Terra Viva Finca Don Toño	,
Project Location (Street Address): SR 770, KM. 3	City: Barranquitas

TPID (Número de Catastro): 220-000-008-28-000 & 220-000-008-29-000		
Type of Undertaking:		
☐ Substantial Repair		
✓ New Construction		
Construction Date (AH est.): n/a	Property Size (acres): 5.65	

SOI-Qualified Archaeologist: Site Visit by: Eminett Jimenez Ramos

Date Reviewed: Site visited on: September 2, 2021.

In compliance with Section 106 of the National Historic Preservation Act (NHPA), the Program is responsible for identifying historic properties listed in the NRHP and any properties not listed that would be considered eligible for listing that are located within the geographic area of potential effects (APE) of the proposed project and assessing the potential effects of its undertakings on these historic properties.

## **Project Description (Undertaking)**

The undertaking consists of the construction of a new greenhouse and the installation of new solar panels near the boundary of the combined parcels. The land is organized in terraces and the owners will construct the proposed structures on the middle terrace close to the property boundary.

## **Area of Potential Effects**

As defined in 36 CFR §800.16(d), the area of potential effects (APE) is the geographic area or areas within which an undertaking may directly or indirectly cause changes in the character or use of historic properties if any such properties exist. Based on this definition and the nature and scope of the Undertaking, the APE has been defined as the area potentially impacted by ground disturbing activities related to the construction of the new greenhouse and solar panels (see Area of Potential Effect Map).

## **Identification of Historic Properties – Archaeology**

A Program contracted Historic Preservation Specialist meeting the Secretary of the Interior's Professional Qualification Standards (36 CFR Part 61) conducted background research to identify archaeological surveys, previously recorded archaeological sites, and National Register districts within a 0.5-mile radius. Background research indicates no resources are present within the 0.5-mile study area. The closest identified cultural resources, Cueva del Indio to the northeast and Palo Hincado to the south, are both approximately 2-miles from the project APE.

The landscape is characterized as steep and is not suitable for settlement activities of prehistoric cultures. Additionally, the review of existing background information found that the proposed project area is not within the boundaries of a National Register of Historic Places (NRHP)-eligible /listed nor to a Traditional Urban Center / Historic District.

PUERTO RICO 2017 DISASTER RECOVERY, CDBG-DR PROGRAM REGROW PUERTO RICO PROGRAM Section 106 NHPA Effect Determination	GOVERNMENT OF FUERTO RICO DEPARTMENT OF HOUSING
Applicant: Terra Viva Finca Don Toño	1 7
Project Location (Street Address): SR 770, KM. 3	City: Barranquitas

The proposed construction APE was visually inspected on September 2, 2021. The ground surface was eroded with moderate to good surface visibility. Visual inspection of the exposed surface found no evidence of cultural materials within the construction APE.

#### **Determination:**

The review of existing background information and the results of an archaeological site visit indicate no historic properties or cultural resources are within the 0.5-mile radius study area or within the construction APE. Visual inspection of the construction APE found no evidence of cultural materials. Impacts from residential construction and generational land use for agriculture have altered the landscape. In addition, landslides occurred in the area following Hurricane María and were subsequently cleaned and leveled where possible and in some locations filled and stabilized with gravel. Characterized by steep slopes over 30 degrees (57.7%), the topography is considered excessive for prehistoric settlement patterns.

The review of existing background information found that the proposed project area is not within the boundaries or visual APE of a National Register of Historic Places (NRHP)-eligible /listed nor to a Traditional Urban Center / Historic District.

The Program has determined the undertaking will not affect any historic properties and that a determination of **No Historic Properties Affected** is appropriate for this project.

PUERTO RICO 2017 DISASTER RECOVERY, CDBG-DR PROGRAM	
REGROW PUERTO RICO PROGRAM	GOVERNMENT OF PUERTO RICO
Section 106 NHPA Effect Determination	SEPARIMENT OF HOUSE
Applicant: Terra Viva Finca Don Toño	
Project Location (Street Address): SR 770, KM. 3	City: Barranquitas

# Recommendation (Please keep on same page as SHPO Staff Section)

Recommendation (Freuse Reep on Same page as Sin & Stan Section)
The Puerto Rico Department of Housing requests that the Puerto Rico SHPO concur that the following determination is appropriate for the undertaking (Choose One):
<ul> <li>☑ No Historic Properties Affected</li> <li>☐ No Adverse Effect</li> <li>Condition (if applicable):</li> </ul>
☐ Adverse Effect Proposed Resolution (if appliable)

# This Section is to be Completed by SHPO Staff Only

2000	•,
The Puerto Rico State Historic Preservation Office has reviewe and:	d the above information
$\square$ <b>Concurs</b> with the information provided.	
$\square$ <b>Does not concur</b> with the information provided.	
Comments:	
Carlos Rubio-Cancela State Historic Preservation Officer	Date:



Applicant: Terra Viva Finca Don Toño

Project Location (Street Address): SR 770, KM. 3

City: Barranquitas

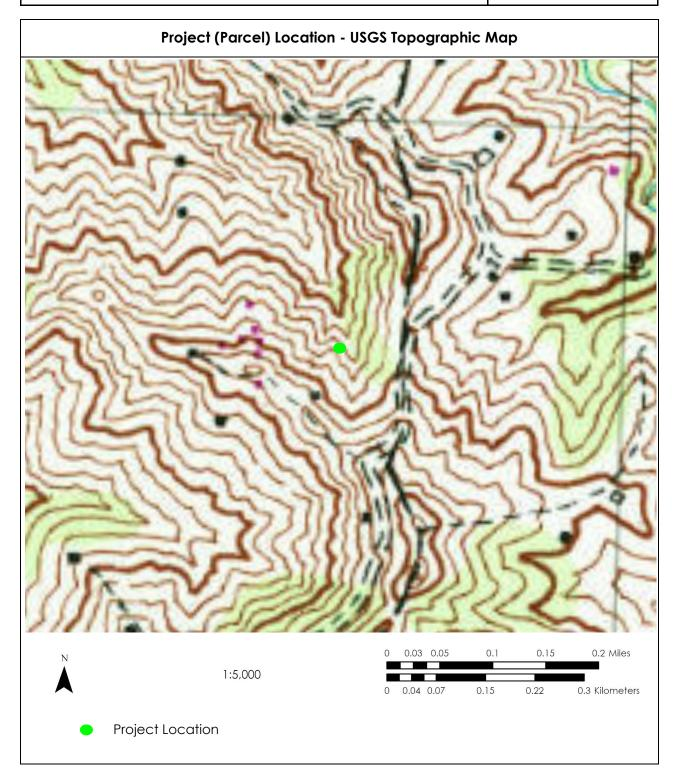
# Proposed Project Location - Aerial Map





Applicant: Terra Viva Finca Don Toño

Project Location (Street Address): SR 770, KM. 3 City: Barranquitas





Applicant: Terra Viva Finca Don Toño

Project Location (Street Address): SR 770, KM. 3

City: Barranquitas

# Project (Parcel) Location – Area of Potential Effect Map (Aerial) Image © 2021 Maxar Technologies 200 Feet 1:1,000 30 0 5 10 40 Meters **Project Location** Area of Potential Effect Location of Existing greenhouse



Applicant: Terra Viva Finca Don Toño

Project Location (Street Address): SR 770, KM. 3

City: Barranquitas




Photo #:1

**Date:** 9/2/2021

**Description (include direction):** Northeast

View from the house towards the proposed project main entrance.



**Photo #:** 2

**Description (include direction):** Southeast

**Date:** 9/2/2021

View of the house and terrace. Yellow arrow points to a gabion wall. The red arrow points at the slope to the left of the photo.



Applicant: Terra Viva Finca Don Toño

Project Location (Street Address): SR 770, KM. 3

**City: Barranquitas** 



**Photo #:** 3

) 1

**Description (include direction):** West

**Date:** 9/2/2021

View of the existent greenhouse.



**Photo #:** 4

**Description (include direction):** Northwest

**Date:** 9/2/2021

Behind the greenhouse towards the property limits.



Applicant: Terra Viva Finca Don Toño

Project Location (Street Address): SR 770, KM. 3 City: Barranquitas



**Photo #:** 5

**Date:** 9/2/2021

**Description (include direction):** East Image of the lower side of farm, owners' home at the top right of image.



**Photo #:** 6

**Date:** 9/2/2021

**Description (include direction):** Northwest

Image of the lower side of farm. Area where the arrow is place will be cut and leveled to accommodate the solar panels.



Applicant: Terra Viva Finca Don Toño

Project Location (Street Address): SR 770, KM. 3 City: Barranquitas



**Photo #:** 7

**Description (include direction):** Southwest

**Date:** 9/2/2021

View up towards the house.



**Photo #:** 8

**Description (include direction):** Northeast

**Date:** 9/2/2021

The area in red is where the additional greenhouse and the solar panels will be located.



13 de enero de 2020

Arq. Carlos A. Rubio Cancela Director Ejecutivo Oficina Estatal de Conservación Histórica Cuartel de Ballajá (Tercer Piso) Calle Norzagaray, Esquina Beneficiencia San Juan, Puerto Rico

Re: Autorización para Someter Documentos

Estimado Arq. Rubio Cancela:

El Departamento de Vivienda y Desarrollo Urbano (HUD, por sus siglas en inglés) de los Estados Unidos aprobó una asignación de fondos tipo Subvención en Bloque para el Desarrollo Comunitario (CDBG-DR, por sus siglas en inglés) el 9 de febrero de 2018. El objetivo de esta asignación es atender necesidades insatisfechas a consecuencia del paso de los huracanes Irma y María ocurrido en septiembre de 2017.

Para cumplir con los requisitos ambientales que establece HUD, el Departamento de Vivienda de Puerto Rico contrató a Horne Federal, LLC para proporcionar servicios de revisión de registros ambientales, entre otros, que respaldarán los objetivos de la agencia para el Programa CDBG-DR.

En el ánimo de agilizar los procesos se autoriza a Horne Federal, LLC, a presentar ante la Oficina Estatal de Preservación Histórica, documentación de los casos relacionada al Programa CDBG-DR en representación del Departamento de Vivienda.

Cordialmente.



Subsecretario

Programa CDBG-DR

