

# U.S. Department of Housing and Urban Development

451 Seventh Street, SW Washington, DC 20410 www.hud.gov espanol.hud.gov

# Environmental Review for Activity/Project that is Categorically Excluded Subject to Section 58.5 Pursuant to 24 CFR 58.35(a)

# **Project Information**

Project Name: PR-SBF-02608

**HEROS Number:** 900000010286590

State / Local Identifier:

**Project Location:** , Carolina, PR 00979

#### **Additional Location Information:**

The project is located at latitude 18.444717, longitude -66.029518 at the address given above. Tax ID Number: 041-076-014-49-128

#### Description of the Proposed Project [24 CFR 50.12 & 58.32; 40 CFR 1508.25]:

This project (PR-SBF-02608) entails the award of a small business recovery grant to Juan M. Joaquin Hidalgo HNC Juan M. Joaquin, CPA (Accounting, Auditing and Related Services) at 4633 AVE. ISLA VERDE, COND. CASTILLO DEL MAR, LOCAL 2, Carolina, PR 00979. Tax ID Number: 041-076-014-49-128. Coordinates (latitude 18.444717, longitude -66.029518). The specific scope of work for this project includes the purchase of equipment including: an affixed AC Unit 36,000BTU, Executive Chairs, Side File 5 Drawers, DesktopWork systems, Wooden Desk, 900AVBatteryBackup, Lenova Yoga 2 in 1 Laptop, HP Printer Pro 9015e, Coffee Table A062743, FurnitureAG34502-2, Armchairs A079701, Table Corner A062744. Project funding amount: \$22,702.17

#### **Level of Environment Review Determination:**

Categorically Excluded per 24 CFR 58.35(a), and subject to laws and authorities at §58.5:

#### **Funding Information**

<b>Grant Number</b>	HUD Program	Program Name		
		CDBG-DR Puerto Rico Small Business Financing		
B-17-DM-72-0001	Other	Program		
		CDBG-DR Puerto Rico Small Business Financing		
B-18-DP-72-0001	Other	Program		

**Estimated Total HUD Funded Amount:** \$22,702.17

**Estimated Total Project Cost [24 CFR 58.2 (a) (5)]:** \$22,702.17

# Mitigation Measures and Conditions [CFR 1505.2(c)]:

Summarized below are all mitigation measures adopted by the Responsible Entity to reduce, avoid or eliminate adverse environmental impacts and to avoid non-compliance or non-conformance with the above-listed authorities and factors. These measures/conditions must be incorporated into project contracts, development agreements and other relevant documents. The staff responsible for implementing and monitoring mitigation measures should be clearly identified in the mitigation plan.

Law, Authority, or Factor	Mitigation Measure or Condition	Comments on Completed Measures	Complete
Flood Insurance	For loans, loan insurance or guarantees, the amount of flood insurance coverage must at least equal the outstanding principal balance of the loan or the maximum limit of coverage made available under the National Flood Insurance Program, whichever is less. For grants and other non-loan forms of financial assistance, flood insurance coverage must be continued for the life of the building irrespective of the transfer of ownership. The amount of coverage must at least equal the total project cost or the maximum coverage limit of the National Flood Insurance Program, whichever is less.	N/A	The applicant must purchase flood insurance to comply with the mitigation plan
Floodplain Management	Flood Map Number 72000C0360J, effective on 11/18/2009: This project is located in a 100-year floodplain. The 5-Step Process is applicable per 55.12(a)(1-4). With the 5-Step Process the project will be in compliance with Executive Order 11988.	N/A	5-steps process

#### **Determination:**

This categorically excluded activity/project converts to <b>EXEMPT</b> per Section 58.34(a)(12), because it does not require any mitigation for compliance with any listed statutes or authorities, nor requires any formal permit or license; <b>Funds may be committed and drawn down after certification of this part</b> for this (now) EXEMPT project; OR
This categorically excluded activity/project cannot convert to Exempt status because one or more statutes or authorities listed at Section 58.5 requires formal consultation or mitigation. Complete consultation/mitigation protocol requirements, <b>publish NOI/RROF and obtain "Authority to Use Grant Funds"</b> (HUD 7015.16) per Section 58.70 and 58.71 before committing or drawing down any funds; OR

10/18/2022 10:40 Page 2 of 3

	This project is not categorically excluded OR, if originally categorically excluded, is now subject to a full Environmental Assessment according to Part 58 Subpart E due to extraordinary circumstances (Section 58.35(c)).					
Prepar	er Signature:	J. Loung	Date: Oct. 18, 2022			
Name ,	/ Title/ Organiza	tion: Ivelisse Lorenzo / / Departm	ent of Housing - Puerto Rico			
Respor	nsible Entity Age	ncy Official Signature:	Date: Oct. 18, 2022			
Name/	Title: Ivelisse	e Lorenzo, Permits and Enviror	nmental Compliance Officer			

This original, signed document and related supporting material must be retained on file by the Responsible Entity in an Environment Review Record (ERR) for the activity / project (ref: 24 CFR Part 58.38) and in accordance with recordkeeping requirements for the HUD program(s).

10/18/2022 10:40 Page 3 of 3



U.S. Department of Housing and Urban Development

451 Seventh Street, SW Washington, DC 20410 www.hud.gov espanol.hud.gov

# Environmental Review for Activity/Project that is Categorically Excluded Subject to Section 58.5 Pursuant to 24 CFR 58.35(a)

Dro	+	Info	rmation
PIO	lect	11110	rmation

**Project Name:** PR-SBF-02608

**HEROS Number:** 900000010286590

**Responsible Entity (RE):** Department of Housing - Puerto Rico, P.O. Box 21365 San

Juan PR, 00928

State / Local Identifier:

**RE Preparer:** Ivelisse Lorenzo

**Certifying Office** 

r:

**Grant Recipient (if different than Responsible Ent** 

ity):

**Point of Contact:** 

Consultant (if applicabl HORNE LLP

e):

**Point of Contact:** Justin Neely

**Project Location:** , Carolina, PR 00979

#### **Additional Location Information:**

The project is located at latitude 18.444717, longitude -66.029518 at the address

given above. Tax ID Number: 041-076-014-49-128

**Direct Comments to:** 

# Description of the Proposed Project [24 CFR 50.12 & 58.32; 40 CFR 1508.25]:

This project (PR-SBF-02608) entails the award of a small business recovery grant to Juan M. Joaquin Hidalgo HNC Juan M. Joaquin, CPA (Accounting, Auditing and Related Services) at 4633 AVE. ISLA VERDE, COND. CASTILLO DEL MAR, LOCAL 2, Carolina, PR 00979. Tax ID Number: 041-076-014-49-128. Coordinates (latitude 18.444717, longitude -66.029518). The specific scope of work for this project includes the purchase of equipment including: an affixed AC Unit 36,000BTU, Executive Chairs, Side File 5 Drawers, DesktopWork systems, Wooden Desk, 900AVBatteryBackup, Lenova Yoga 2 in 1 Laptop, HP Printer Pro 9015e, Coffee Table A062743, FurnitureAG34502-2, Armchairs A079701, Table Corner A062744. Project funding amount: \$22,702.17

Maps, photographs, and other documentation of project location and description:

Level of Environmental Review Determination: Categorically Excluded per 24 CFR 58.35(a), and subject to laws and authorities at 58.5:

#### **Determination:**

	This categorically excluded activity/project converts to <b>EXEMPT</b> per Section 58.34(a)(12), because it does not require any mitigation for compliance with any listed statutes or authorities, nor requires any formal permit or license; <b>Funds may be committed and drawn down after certification of this part</b> for this (now) EXEMPT project; OR
<b>√</b>	This categorically excluded activity/project cannot convert to Exempt status because one or more statutes or authorities listed at Section 58.5 requires formal consultation or mitigation. Complete consultation/mitigation protocol requirements, <b>publish NOI/RROF</b> and obtain "Authority to Use Grant Funds" (HUD 7015.16) per Section 58.70 and 58.71 before committing or drawing down any funds; OR
	This project is not categorically excluded OR, if originally categorically excluded, is now subject to a full Environmental Assessment according to Part 58 Subpart E due to extraordinary circumstances (Section 58.35(c)).

#### **Approval Documents:**

PR-SBF-02608 SIGNATURE PAGE.pdf

7015.15 certified by Certifying Officer on:

**7015.16** certified by Authorizing Officer on:

# **Funding Information**

Grant / Project Identification Number	HUD Program	Program Name
		CDBG-DR Puerto Rico Small Business Financing
B-17-DM-72-0001	Other	Program
		CDBG-DR Puerto Rico Small Business Financing
B-18-DP-72-0001	Other	Program

Estimated Total HUD Funded, Assisted or Insured Amount:

\$22,702.17

**Estimated Total Project Cost:** 

\$22,702.17

# Compliance with 24 CFR §50.4, §58.5 and §58.6 Laws and Authorities

Compliance Factors: Statutes, Executive Orders, and Regulations listed at 24 CFR §50.4, §58.5, and §58.6	Are formal compliance steps or mitigation required?	Compliance determination (See Appendix A for source determinations)		
STATUTES, EXECUTIVE ORE	DERS, AND REGULATIO	ONS LISTED AT 24 CFR §50.4 & § 58.6		
Airport Hazards Clear Zones and Accident Potential Zones; 24 CFR Part 51 Subpart D	□ Yes ☑ No	The project is within 15,000 feet of a military airport or within 2,500 of a civilian airport. However, it is not within an APZ or RPZ/CZ. The nearest airport RPZ/CZ is approximately 3,112.4 in feet away. The project is in compliance with Airport Hazards requirements.		
Coastal Barrier Resources Act Coastal Barrier Resources Act, as amended by the Coastal Barrier Improvement Act of 1990 [16 USC 3501]	□ Yes ☑ No	This project is not located in a CBRS Unit. It is 14,195.9 feet from a protected area. Therefore, this project has no potential to impact a CBRS Unit and is in compliance with the Coastal Barrier Resources Act.		
Flood Insurance Flood Disaster Protection Act of 1973 and National Flood Insurance Reform Act of 1994 [42 USC 4001- 4128 and 42 USC 5154a]	☑ Yes □ No	Flood Map Number 72000C0360J, effective on 11/18/2009: The structure or insurable property is located in a FEMA-designated Special Flood Hazard Area. The community is participating in		

		the National Flood Insurance Program. For loans, loan insurance or guarantees, the amount of flood insurance coverage must at least equal the outstanding principal balance of the loan or the maximum limit of coverage made available under the National Flood Insurance Program, whichever is less. For grants and other non-loan forms of financial assistance, flood insurance coverage must be continued for the life of the building irrespective of the transfer of ownership. The amount of coverage must at least equal the total project cost or the maximum coverage limit of the National Flood Insurance Program, whichever is less. With flood insurance the project is in compliance with flood insurance requirements.
STATUTES, EXECUTIVE ORD	DERS, AND REGULATIO	ONS LISTED AT 24 CFR §50.4 & § 58.5
Air Quality Clean Air Act, as amended, particularly section 176(c) & (d); 40 CFR Parts 6, 51, 93  Coastal Zone Management Act	☐ Yes ☑ No	Based on the project description, this project includes no activities that would require further evaluation under the Clean Air Act. The project is in compliance with the Clean Air Act.  The project is located in the coastal
Coastal Zone Management Act, sections 307(c) & (d)		zone but will have no effect because it does not include new construction, conversion, major rehabilitation, or substantial improvement activities.  Based on the project description the project does not include any activities that would affect a Coastal Zone. The project is in compliance with the Coastal Zone Management Act.
Contamination and Toxic Substances	☐ Yes ☑ No	
24 CFR 50.3(i) & 58.5(i)(2)]		
Endangered Species Act Endangered Species Act of 1973, particularly section 7; 50 CFR Part 402	□ Yes ☑ No	This project will have No Effect on listed species due to the nature of the activities involved in the project. The project is 56,750.5 feet from the nearest endangered species critical habitat. This project is in compliance with the Endangered Species Act.

Evalority and Floremakla Hazarda	□ Voc □ No	Pasad on the project description the
Explosive and Flammable Hazards Above-Ground Tanks)[24 CFR Part 51 Subpart C	□ Yes ☑ No	Based on the project description the project includes no activities that would require further evaluation under this section. The project is in compliance with explosive and flammable hazard requirements.
Farmlands Protection Farmland Protection Policy Act of 1981, particularly sections 1504(b) and 1541; 7 CFR Part 658	□ Yes ☑ No	This project does not include any activities that could potentially convert agricultural land to a non-agricultural use. The project is in compliance with the Farmland Protection Policy Act.
Floodplain Management Executive Order 11988, particularly section 2(a); 24 CFR Part 55	□ Yes ☑ No	Flood Map Number 72000C0360J, effective on 11/18/2009: This project is located in a 100-year floodplain. The 5-Step Process is applicable per 55.12(a)(1-4). With the 5-Step Process the project will be in compliance with Executive Order 11988.
Historic Preservation National Historic Preservation Act of 1966, particularly sections 106 and 110; 36 CFR Part 800	□ Yes ☑ No	Based on the project description the project is covered by a Programmatic Agreement that includes an applicable exemption that exempts this project from the requirements of Section 106. The project is in compliance with Section 106.
Noise Abatement and Control Noise Control Act of 1972, as amended by the Quiet Communities Act of 1978; 24 CFR Part 51 Subpart B	□ Yes ☑ No	Based on the project description, this project includes no activities that would require further evaluation under HUD's noise regulation. The project is in compliance with HUD's Noise regulation.
Sole Source Aquifers Safe Drinking Water Act of 1974, as amended, particularly section 1424(e); 40 CFR Part 149	□ Yes ☑ No	Based on the project description, the project consists of activities that are unlikely to have an adverse impact on groundwater resources. The project is in compliance with Sole Source Aquifer requirements.
Wetlands Protection Executive Order 11990, particularly sections 2 and 5	☐ Yes ☑ No	Based on the project description this project includes no activities that would require further evaluation under this section. The project is in compliance with Executive Order 11990.
Wild and Scenic Rivers Act Wild and Scenic Rivers Act of 1968, particularly section 7(b) and (c)	☐ Yes ☑ No	This project is not within proximity of a NWSRS river. The project is located 97,067.9 feet from the nearest Wild and Scenic River. The project is in

compliance with the Wi Rivers Act.		compliance with the Wild and Scenic Rivers Act.		
HUD HOUSING ENVIRONMENTAL STANDARDS				
ENVIRONMENTAL JUSTICE				
<b>Environmental Justice</b> Executive Order 12898	☐ Yes ☑ No	No adverse environmental impacts were identified in the project's total environmental review. The project is in		
		compliance with Executive Order 12898.		

# Mitigation Measures and Conditions [40 CFR 1505.2(c)]:

Summarized below are all mitigation measures adopted by the Responsible Entity to reduce, avoid or eliminate adverse environmental impacts and to avoid non-compliance or non-conformance with the above-listed authorities and factors. These measures/conditions must be incorporated into project contracts, development agreements and other relevant documents. The staff responsible for implementing and monitoring mitigation measures should be clearly identified in the mitigation plan.

Law, Authority, or Factor	Mitigation Measure or Condition	Comments on Completed Measures	Mitigation Plan	Complete
Flood Insurance	For loans, loan insurance or guarantees, the amount of flood insurance coverage must at least equal the outstanding principal balance of the loan or the maximum limit of coverage made available under the National Flood Insurance Program, whichever is less. For grants and other non-loan forms of financial assistance, flood insurance coverage must be continued for the life of the building irrespective of the transfer of ownership. The amount of coverage must at least equal the total project cost or the maximum coverage limit of the National Flood Insurance Program, whichever is less.	N/A	The applicant must purchase flood insurance to comply with the mitigation plan	
Floodplain Management	Flood Map Number 72000C0360J, effective on 11/18/2009: This project is located in a 100-year floodplain.	N/A	5-steps process	

The 5-Step Process is applicable
per 55.12(a)(1-4). With the 5-
Step Process the project will be
in compliance with Executive
Order 11988.

# **Project Mitigation Plan**

Buyer must purchase flood insurance because the grant exceeds \$10,000 and the site is located in a Special Flood Hazard Area.

**Supporting documentation on completed measures** 

# **APPENDIX A: Related Federal Laws and Authorities**

# **Airport Hazards**

General policy	Legislation	Regulation
It is HUD's policy to apply standards to		24 CFR Part 51 Subpart D
prevent incompatible development		
around civil airports and military airfields.		

1. To ensure compatible land use development, you must determine your site's proximity to civil and military airports. Is your project within 15,000 feet of a military airport or 2,500 feet of a civilian airport?

No

✓ Yes

2. Is your project located within a Runway Projection Zone/Clear Zone (RPZ/CZ) or Accident Potential Zone (APZ) ?

Yes, project is in an APZ

Yes, project is an RPZ/CZ

✓ No, project is not within an APZ or RPZ/CZ

Based on the response, the review is in compliance with this section. Document and upload the map showing that the site is not within either zone below.

#### Screen Summary

# **Compliance Determination**

The project is within 15,000 feet of a military airport or within 2,500 of a civilian airport. However, it is not within an APZ or RPZ/CZ. The nearest airport RPZ/CZ is approximately 3,112.4 in feet away. The project is in compliance with Airport Hazards requirements.

#### **Supporting documentation**

# PR-SBF-02608 Airports.pdf

Are formal compliance steps or mitigation required?

Yes

# **Coastal Barrier Resources**

General requirements	Legislation	Regulation
HUD financial assistance may not be	Coastal Barrier Resources Act	
used for most activities in units of the	(CBRA) of 1982, as amended by	
Coastal Barrier Resources System	the Coastal Barrier Improvement	
(CBRS). See 16 USC 3504 for limitations	Act of 1990 (16 USC 3501)	
on federal expenditures affecting the		
CBRS.		

# 1. Is the project located in a CBRS Unit?

√ No

Document and upload map and documentation below.

Yes

# **Screen Summary**

# **Compliance Determination**

This project is not located in a CBRS Unit. It is 14,195.9 feet from a protected area. Therefore, this project has no potential to impact a CBRS Unit and is in compliance with the Coastal Barrier Resources Act.

#### **Supporting documentation**

# PR-SBF-02608 CBRS.pdf

Are formal compliance steps or mitigation required?

Yes

#### Flood Insurance

General requirements	Legislation	Regulation
Certain types of federal financial assistance may not be	Flood Disaster	24 CFR 50.4(b)(1)
used in floodplains unless the community participates	Protection Act of 1973	and 24 CFR 58.6(a)
in National Flood Insurance Program and flood	as amended (42 USC	and (b); 24 CFR
insurance is both obtained and maintained.	4001-4128)	55.1(b).

1. Does this project involve <u>financial assistance for construction, rehabilitation, or acquisition of a mobile home, building, or insurable personal property?</u>

No. This project does not require flood insurance or is excepted from flood insurance.

✓ Yes

2. Upload a FEMA/FIRM map showing the site here:

PR-SBF-02608 Flood Map.pdf

The Federal Emergency Management Agency (FEMA) designates floodplains. The <u>FEMA Map Service Center</u> provides this information in the form of FEMA Flood Insurance Rate Maps (FIRMs). For projects in areas not mapped by FEMA, use the best available information to determine floodplain information. Include documentation, including a discussion of why this is the best available information for the site. Provide FEMA/FIRM floodplain zone designation, panel number, and date within your documentation.

Is the structure, part of the structure, or insurable property located in a FEMA-designated Special Flood Hazard Area?

No

✓ Yes

- 3. Is the community participating in the National Flood Insurance Program or has less than one year passed since FEMA notification of Special Flood Hazards?
  - ✓ Yes, the community is participating in the National Flood Insurance Program.

Based on the response, the review is in compliance with this section. Flood insurance under the National Flood Insurance Program must be obtained and maintained for the economic life of the project, in the amount of the total project cost or the maximum coverage limit, whichever is less.

Document and upload a copy of the flood insurance policy declaration or a paid receipt for the current annual flood insurance premium and a copy of the application for flood insurance below.

Yes, less than one year has passed since FEMA notification of Special Flood Hazards.

No. The community is not participating, or its participation has been suspended.

#### **Screen Summary**

#### **Compliance Determination**

Flood Map Number 72000C0360J, effective on 11/18/2009: The structure or insurable property is located in a FEMA-designated Special Flood Hazard Area. The community is participating in the National Flood Insurance Program. For loans, loan insurance or guarantees, the amount of flood insurance coverage must at least equal the outstanding principal balance of the loan or the maximum limit of coverage made available under the National Flood Insurance Program, whichever is less. For grants and other non-loan forms of financial assistance, flood insurance coverage must be continued for the life of the building irrespective of the transfer of ownership. The amount of coverage must at least equal the total project cost or the maximum coverage limit of the National Flood Insurance Program, whichever is less. With flood insurance the project is in compliance with flood insurance requirements.

#### Supporting documentation

Are formal compliance steps or mitigation required?



No

# **Air Quality**

General requirements	Legislation	Regulation
The Clean Air Act is administered	Clean Air Act (42 USC 7401 et	40 CFR Parts 6, 51
by the U.S. Environmental	seq.) as amended particularly	and 93
Protection Agency (EPA), which	Section 176(c) and (d) (42 USC	
sets national standards on	7506(c) and (d))	
ambient pollutants. In addition,		
the Clean Air Act is administered		
by States, which must develop		
State Implementation Plans (SIPs)		
to regulate their state air quality.		
Projects funded by HUD must		
demonstrate that they conform		
to the appropriate SIP.		

1. Does your project include new construction or conversion of land use facilitating the development of public, commercial, or industrial facilities OR five or more dwelling units?

Yes

✓ No

Based on the response, the review is in compliance with this section.

# **Screen Summary**

# **Compliance Determination**

Based on the project description, this project includes no activities that would require further evaluation under the Clean Air Act. The project is in compliance with the Clean Air Act.

# **Supporting documentation**

Are formal compliance steps or mitigation required?

Yes

**Coastal Zone Management Act** 

General requirements	Legislation	Regulation
Federal assistance to applicant	Coastal Zone Management	15 CFR Part 930
agencies for activities affecting	Act (16 USC 1451-1464),	
any coastal use or resource is	particularly section 307(c)	
granted only when such	and (d) (16 USC 1456(c) and	
activities are consistent with	(d))	
federally approved State		
Coastal Zone Management Act		
Plans.		

1.	Is the project located in, or does it affect, a Coastal Zone as defined in your state
Coastal	Management Plan?

✓	Yes

No

2. Does this project include new construction, conversion, major rehabilitation, or substantial improvement activities?

Yes

✓ No

Based on the response, the review is in compliance with this section.

# **Screen Summary**

#### **Compliance Determination**

The project is located in the coastal zone but will have no effect because it does not include new construction, conversion, major rehabilitation, or substantial improvement activities. Based on the project description the project does not include any activities that would affect a Coastal Zone. The project is in compliance with the Coastal Zone Management Act.

#### **Supporting documentation**

PR-SBF-02608 CZM.pdf

# Are formal compliance steps or mitigation required?

Yes

# **Contamination and Toxic Substances**

General requirements	Legislation	Regulations
It is HUD policy that all properties that are being		24 CFR 58.5(i)(2)
proposed for use in HUD programs be free of		24 CFR 50.3(i)
hazardous materials, contamination, toxic		
chemicals and gases, and radioactive		
substances, where a hazard could affect the		
health and safety of the occupants or conflict		
with the intended utilization of the property.		

1.	Evaluate the site for contamination. Were any on-site or nearby toxic, hazardous, or
radioac	tive substances found that could affect the health and safety of project occupants or
conflict	with the intended use of the property?

/		
✓	N	0

Yes

Check here if an ASTM Phase I Environmental Site Assessment (ESA) report was utilized. [Note: HUD regulations does not require an ASTM Phase I ESA report for single family homes]

<u>Screen Summary</u> Compliance Determination

**Supporting documentation** 

PR-SBF-02608 Toxic Table.pdf PR-SBF-02608 Toxics.pdf

Are formal compliance steps or mitigation required?

Yes

# **Endangered Species**

General requirements	ESA Legislation	Regulations
Section 7 of the Endangered Species Act (ESA)	The Endangered	50 CFR Part
mandates that federal agencies ensure that	Species Act of 1973	402
actions that they authorize, fund, or carry out	(16 U.S.C. 1531 et	
shall not jeopardize the continued existence of	seq.); particularly	
federally listed plants and animals or result in	section 7 (16 USC	
the adverse modification or destruction of	1536).	
designated critical habitat. Where their actions		
may affect resources protected by the ESA,		
agencies must consult with the Fish and Wildlife		
Service and/or the National Marine Fisheries		
Service ("FWS" and "NMFS" or "the Services").		

# 1. Does the project involve any activities that have the potential to affect specifies or habitats?

✓ No, the project will have No Effect due to the nature of the activities involved in the project.

This selection is only appropriate if none of the activities involved in the project have potential to affect species or habitats. Examples of actions without potential to affect listed species may include: purchasing existing buildings, completing interior renovations to existing buildings, and replacing exterior paint or siding on existing buildings.

Based on the response, the review is in compliance with this section.

No, the project will have No Effect based on a letter of understanding, memorandum of agreement, programmatic agreement, or checklist provided by local HUD office

Yes, the activities involved in the project have the potential to affect species and/or habitats.

#### Screen Summary

#### **Compliance Determination**

This project will have No Effect on listed species due to the nature of the activities involved in the project. The project is 56,750.5 feet from the nearest endangered species critical habitat. This project is in compliance with the Endangered Species Act.

#### Supporting documentation

# PR-SBF-02608 Endangered Species.pdf

Are formal compliance steps or mitigation required?

Yes

**Explosive and Flammable Hazards** 

General requirements	Legislation	Regulation
HUD-assisted projects must meet	N/A	24 CFR Part 51
Acceptable Separation Distance (ASD)		Subpart C
requirements to protect them from		
explosive and flammable hazards.		

1.	Is the proposed HUD-assisted project itself the development of a hazardous facility (a
facility	that mainly stores, handles or processes flammable or combustible chemicals such as
bulk fu	el storage facilities and refineries)?

✓	No
	Yes

2. Does this project include any of the following activities: development, construction, rehabilitation that will increase residential densities, or conversion?

✓	No
✓	No

Based on the response, the review is in compliance with this section.

Yes

#### **Screen Summary**

# **Compliance Determination**

Based on the project description the project includes no activities that would require further evaluation under this section. The project is in compliance with explosive and flammable hazard requirements.

# **Supporting documentation**

Are formal compliance steps or mitigation required?

Yes

# **Farmlands Protection**

General requirements	Legislation	Regulation
The Farmland Protection	Farmland Protection Policy	7 CFR Part 658
Policy Act (FPPA) discourages	Act of 1981 (7 U.S.C. 4201	
federal activities that would	et seq.)	
convert farmland to		
nonagricultural purposes.		

1. Does your project include any activities, including new construction, acquisition of undeveloped land or conversion, that could convert agricultural land to a non-agricultural use?

Yes



If your project includes new construction, acquisition of undeveloped land or conversion, explain how you determined that agricultural land would not be converted:

Based on the response, the review is in compliance with this section. Document and upload all documents used to make your determination below.

#### **Screen Summary**

#### **Compliance Determination**

This project does not include any activities that could potentially convert agricultural land to a non-agricultural use. The project is in compliance with the Farmland Protection Policy Act.

#### **Supporting documentation**

# PR-SBF-02608 Farmlands.pdf

Are formal compliance steps or mitigation required?

Yes



# Floodplain Management

General Requirements	Legislation	Regulation
Executive Order 11988,	Executive Order 11988	24 CFR 55
Floodplain Management,		
requires federal activities to		
avoid impacts to floodplains		
and to avoid direct and		
indirect support of floodplain		
development to the extent		
practicable.		

# 1. Do any of the following exemptions apply? Select the applicable citation? [only one selection possible]

55.12(c)(3)

55.12(c)(4)

55.12(c)(5)

55.12(c)(6)

55.12(c)(7)

55.12(c)(8)

55.12(c)(9)

55.12(c)(10)

55.12(c)(11)

✓ None of the above

#### 2. Upload a FEMA/FIRM map showing the site here:

#### PR-SBF-02608 Flood Map.pdf

The Federal Emergency Management Agency (FEMA) designates floodplains. The FEMA Map Service Center provides this information in the form of FEMA Flood Insurance Rate Maps (FIRMs). For projects in areas not mapped by FEMA, use **the best available information** to determine floodplain information. Include documentation, including a discussion of why this is the best available information for the site.

#### Does your project occur in a floodplain?

No

✓ Yes

Select the applicable floodplain using the FEMA map or the best available information:

Floodway

Coastal High Hazard Area (V Zone)

√ 100-year floodplain (A Zone)

500-year floodplain (B Zone or shaded X Zone)

#### **8-Step Process**

Does the 8-Step Process apply? Select one of the following options:

# **8-Step Process applies**

√ 5-Step Process is applicable per 55.12(a)(1-4). Provide documentation of 5-Step Process.

Document and upload the completed 5-Step Process below. Select the applicable citation: [only one can be selected]

55.12(a)(1)

55.12(a)(2)

55.12(a)(3)

✓ 55.12(a)(4)

**8-Step Process** is inapplicable per 55.12(b)(1-5).

#### **Mitigation**

For the project to be brought into compliance with this section, all adverse impacts must be mitigated. Explain in detail the exact measures that must be implemented to mitigate for the impact or effect, including the timeline for implementation. This information will be automatically included in the Mitigation summary for the

environmental review. If negative effects cannot be mitigated, cancel the project using the button at the bottom of this screen.

Flood Map Number 72000C0360J, effective on 11/18/2009: This project is located in a 100-year floodplain. The 5-Step Process is applicable per 55.12(a)(1-4). With the 5-Step Process the project will be in compliance with Executive Order 11988. Which of the following mitigation/minimization measures have been identified for

this project in the 8-Step or 5-Step Process? Select all that apply.

Permeable surfaces

Natural landscape enhancements that maintain or restore natural hydrology

Planting or restoring native plant species

**Bioswales** 

Evapotranspiration

Stormwater capture and reuse

Green or vegetative roofs with drainage provisions

Natural Resources Conservation Service conservation easements or similar easements

Floodproofing of structures

Elevating structures including freeboarding above the required base flood elevations

✓ Other

#### Screen Summary

#### **Compliance Determination**

Flood Map Number 72000C0360J, effective on 11/18/2009: This project is located in a 100-year floodplain. The 5-Step Process is applicable per 55.12(a)(1-4). With the 5-Step Process the project will be in compliance with Executive Order 11988.

#### Supporting documentation

PR-SBF-02608 5 Step.docx

Are formal compliance steps or mitigation required?

Yes

#### **Historic Preservation**

General requirements	Legislation	Regulation
Regulations under	Section 106 of the	36 CFR 800 "Protection of Historic
Section 106 of the	National Historic	Properties"
National Historic	Preservation Act	https://www.govinfo.gov/content/pkg/CF
Preservation Act	(16 U.S.C. 470f)	R-2012-title36-vol3/pdf/CFR-2012-title36-
(NHPA) require a		vol3-part800.pdf
consultative process		
to identify historic		
properties, assess		
project impacts on		
them, and avoid,		
minimize, or mitigate		
adverse effects		

# Threshold Is Section 106 review required for your project?

No, because the project consists solely of activities listed as exempt in a Programmatic Agreement (PA). (See the PA Database to find applicable PAs.) No, because the project consists solely of activities included in a No Potential to Cause Effects memo or other determination [36 CFR 800.3(a)(1)]. Yes, because the project includes activities with potential to cause effects (direct or indirect).

#### Threshold (a). Either upload the PA below or provide a link to it here:

https://www.hudexchange.info/sites/onecpd/assets/File/PR-FEMA-Prototype-2019-PA-Section-106.pdf

#### Upload exemption(s) below or copy and paste all applicable text here:

Architecture- Appendix B, Tier II, Allowance B.2.a: B. BUILDINGS AND STRUCTURES 2. Building Contents a. Repair or replacement of building contents including furniture, movable partitions, computers, cabinetry, supplies, and equipment and any other moveable items which are not character defining features of a historic property Tier II Architecture Programmatic Allowance applied by Lauren B. Poche, M.A. Architecture- Appendix B, Tier II, Allowance D.2.a: II. Second Tier Allowances D. UTILITIES, COMMUNICATIONS SYSTEMS AND TOWERS 2. Generators and Utilities a. In-kind repair or replacement, or minor upgrades, elevation, and/or installation of generators, HVAC systems, and similar equipment provided that activities occur within

previously disturbed soils and/or any roof mounted equipment is not visible from the ground level. Tier II Architecture Programmatic Allowance applied by Lauren B. Poche, M.A. Archaeology - n/a

Based on the response, the review is in compliance with this section.

#### **Screen Summary**

#### **Compliance Determination**

Based on the project description the project is covered by a Programmatic Agreement that includes an applicable exemption that exempts this project from the requirements of Section 106. The project is in compliance with Section 106.

# **Supporting documentation**

PR-SBF-02608 Historic.pdf

Are formal compliance steps or mitigation required?

Yes

# **Noise Abatement and Control**

General requirements	Legislation	Regulation
HUD's noise regulations protect	Noise Control Act of 1972	Title 24 CFR 51
residential properties from		Subpart B
excessive noise exposure. HUD	General Services Administration	
encourages mitigation as	Federal Management Circular	
appropriate.	75-2: "Compatible Land Uses at	
	Federal Airfields"	

#### 1. What activities does your project involve? Check all that apply:

New construction for residential use

Rehabilitation of an existing residential property

A research demonstration project which does not result in new construction or reconstruction

An interstate land sales registration

Any timely emergency assistance under disaster assistance provision or appropriations which are provided to save lives, protect property, protect public health and safety, remove debris and wreckage, or assistance that has the effect of restoring facilities substantially as they existed prior to the disaster

✓ None of the above

#### **Screen Summary**

#### **Compliance Determination**

Based on the project description, this project includes no activities that would require further evaluation under HUD's noise regulation. The project is in compliance with HUD's Noise regulation.

#### Supporting documentation

Are formal compliance steps or mitigation required?

Yes



# **Sole Source Aquifers**

General requirements	Legislation	Regulation
The Safe Drinking Water Act of 1974	Safe Drinking Water	40 CFR Part 149
protects drinking water systems	Act of 1974 (42 U.S.C.	
which are the sole or principal	201, 300f et seq., and	
drinking water source for an area	21 U.S.C. 349)	
and which, if contaminated, would		
create a significant hazard to public		
health.		

1.	Does the project consist solely o	f acquisition, l	easing, or rel	nabilitation of	an existing
building	g(s)?				

✓ Yes

Based on the response, the review is in compliance with this section.

No

# **Screen Summary**

# **Compliance Determination**

Based on the project description, the project consists of activities that are unlikely to have an adverse impact on groundwater resources. The project is in compliance with Sole Source Aquifer requirements.

# **Supporting documentation**

Are formal compliance steps or mitigation required?

Yes

# **Wetlands Protection**

General requirements	Legislation	Regulation
Executive Order 11990 discourages direct or	Executive Order	24 CFR 55.20 can be
indirect support of new construction impacting	11990	used for general
wetlands wherever there is a practicable		guidance regarding
alternative. The Fish and Wildlife Service's		the 8 Step Process.
National Wetlands Inventory can be used as a		
primary screening tool, but observed or known		
wetlands not indicated on NWI maps must also		
be processed Off-site impacts that result in		
draining, impounding, or destroying wetlands		
must also be processed.		

1. Does this project involve new construction as defined in Executive Order 11990, expansion of a building's footprint, or ground disturbance? The term "new construction" shall include draining, dredging, channelizing, filling, diking, impounding, and related activities and any structures or facilities begun or authorized after the effective date of the Order

✓ No

Based on the response, the review is in compliance with this section.

Yes

#### **Screen Summary**

#### **Compliance Determination**

Based on the project description this project includes no activities that would require further evaluation under this section. The project is in compliance with Executive Order 11990.

#### **Supporting documentation**

#### PR-SBF-02608 Wetlands.pdf

Are formal compliance steps or mitigation required?

Yes

√ No

# Wild and Scenic Rivers Act

General requirements	Legislation	Regulation
The Wild and Scenic Rivers Act	The Wild and Scenic Rivers	36 CFR Part 297
provides federal protection for	Act (16 U.S.C. 1271-1287),	
certain free-flowing, wild, scenic	particularly section 7(b) and	
and recreational rivers	(c) (16 U.S.C. 1278(b) and (c))	
designated as components or		
potential components of the		
National Wild and Scenic Rivers		
System (NWSRS) from the effects		
of construction or development.		

#### 1. Is your project within proximity of a NWSRS river?

✓ No

Yes, the project is in proximity of a Designated Wild and Scenic River or Study Wild and Scenic River.

Yes, the project is in proximity of a Nationwide Rivers Inventory (NRI) River.

#### **Screen Summary**

# **Compliance Determination**

This project is not within proximity of a NWSRS river. The project is located 97,067.9 feet from the nearest Wild and Scenic River. The project is in compliance with the Wild and Scenic Rivers Act.

#### **Supporting documentation**

# PR-SBF-02608 Wild and Scenic.pdf

Are formal compliance steps or mitigation required?

Yes

#### **Environmental Justice**

General requirements	Legislation	Regulation
Determine if the project	Executive Order 12898	
creates adverse environmental		
impacts upon a low-income or		
minority community. If it		
does, engage the community		
in meaningful participation		
about mitigating the impacts		
or move the project.		

HUD strongly encourages starting the Environmental Justice analysis only after all other laws and authorities, including Environmental Assessment factors if necessary, have been completed.

1. Were any adverse environmental impacts identified in any other compliance review portion of this project's total environmental review?

Yes



Based on the response, the review is in compliance with this section.

#### **Screen Summary**

# **Compliance Determination**

No adverse environmental impacts were identified in the project's total environmental review. The project is in compliance with Executive Order 12898.

# **Supporting documentation**

Are formal compliance steps or mitigation required?

Yes

# EXECUTIVE ORDER 11988 – FLOODPLAIN MANAGEMENT FIVE-STEP PROCESS AS PROVIDED BY 24 CFR §55.20 U.S. DEPARTMENT OF HOUSING AND URBAN DEVELOPMENT COMMUNITY DEVELOPMENT BLOCK GRANT – DISASTER RELIEF (CDBG-DR) PROGRAM

Puerto Rico Department of Housing (PRDOH)
Small Business Financing (SBF) Program Project No. PR-SBF-02608

Juan M. Joaquin Hidalgo HNC Juan M. Joaquin, CPA

#### Step 1: Determine whether the action is located in a 100-year floodplain (or a 500-year floodplain for critical actions).

The proposed project is intended to renovate the building as part of the Economic Development portion of the CDBG-DR grant. The renovation is intended to install an AC console 36,000BTU for the Small Business. The project is located at 4633 AVE. ISLA VERDE, COND. CASTILLO DEL MAR, LOCAL 2, Carolina, PR 00979. The Tax Parcel ID of the site is 041-076-014-49-128. The Latitude is 18.444717 and the Longitude is -66.029518. The project is located entirely within the 100-year floodplain. The property is shown as being within Zone AO on the Official Flood Insurance Rate Map (FIRM) Panel no. 72000C0360J, effective November 18, 2009.

Executive Order (EO) 11988 within HUD Regulations 24 CFR Part 55 details floodplain management. The purpose of EO 11988 is "to avoid to the extent possible the long- and short-term adverse impacts associated with the occupancy and modification of floodplains and to avoid direct or indirect support of floodplain development wherever there is a practicable alternative." The project is located within the 100-year floodplain and for this reason, EO 11988 applies. The subject property occupies 23,257 square feet of the floodplain. An evaluation of direct and indirect impacts associated with construction, occupancy, and modification of the floodplain is required.

The project is a renovation of a non-residential structure. The renovation is not considered substantial improvement in accordance with 24 CFR 55.2 nor is the footprint increased; therefore, per 24 CFR 55.12(a)(4), public notification of the proposed activity (Step 2), identification and evaluation of practicable alternatives (Step 3) and the determination of no practicable alternative and publication of a final notice (Step 7) do not need to be conducted.

### Step 2: Notify the public for early review of the proposal and involve the affected and interested public in the decision-making process.

The project is a renovation of a non-residential building. The building renovation is not considered substantial improvement and the building footprint is not being increased; therefore, per 24 CFR 55.12(a) (4), public notification of the proposed activity (Step 2 of the 8-Step Process) does not need to be conducted.

#### Step 3: Identify and evaluate practicable alternatives to locating in the base floodplain.

The project is a renovation of a non-residential building. The structure is not undergoing substantial improvement nor is the footprint increasing, therefore, per 24 CFR 55.12(a)(4), identification and evaluation of practicable alternatives to the proposed activity (Step 3 of the 8-Step Process) does not need to be conducted.

#### Step 4: Identify Potential Direct and Indirect Impacts of Associated with Floodplain Development.

The HUD-funded SBF program is intended to provide economic stimulus to Small Businesses for economic development. HUD's regulations limit what actions can be considered under the SBF program, including prohibition of any construction in the floodway. Descriptions of the potential impacts from the proposed action is below:

• Option A (Proposed Action) – This option would involve renovation of the non-residential building. The building is not undergoing substantial improvement and the footprint is not being increased; therefore, elevation is not required. The proposal does include a minor renovation of to install an AC console 36,000BTU with no ground disturbance.

# Step 5: Where practicable, design or modify the proposed action to minimize the potential adverse impacts to lives, property, and natural values within the floodplain and to restore, and preserve the values of the floodplain.

The PRDOH and the Puerto Rico Permits Management Office requires elevation or flood proofing of all "substantially damaged or improved" structures in the floodplain. When followed, these regulations will reduce the threat of flooding damage to properties located in the floodplain and reduce the impact of development on the floodplain. Applicants are required to adhere to the most recent floodplain elevation levels when considering reconstruction of their "substantially damaged or improved" property. It is noted; however, that because the property is not to be substantially improved and the footprint of the structure is not increased, floodplain management options are not required.

#### Step 6: Reevaluate the Proposed Action.

Option A would involve renovation of the non-residential building. This option would not adversely impact the floodplain and would help the small business benefit as part of the economic recovery needed because of Hurricanes Irma and Maria. This meets the program goals of revitalizing and supporting the economic development and recovery of Puerto Rico.

#### Step 7: Determination of No Practicable Alternative.

The project is a renovation of a non-residential structure. The structure is not undergoing substantial improvement nor is the footprint of the structure expanding; therefore, per 24 CFR 55.12(a)(4), the determination of no practicable alternative and publication of a final notice (Step 7 of the 8-Step Process) does not need to be conducted.

#### **Step 8: Implement the Proposed Action**

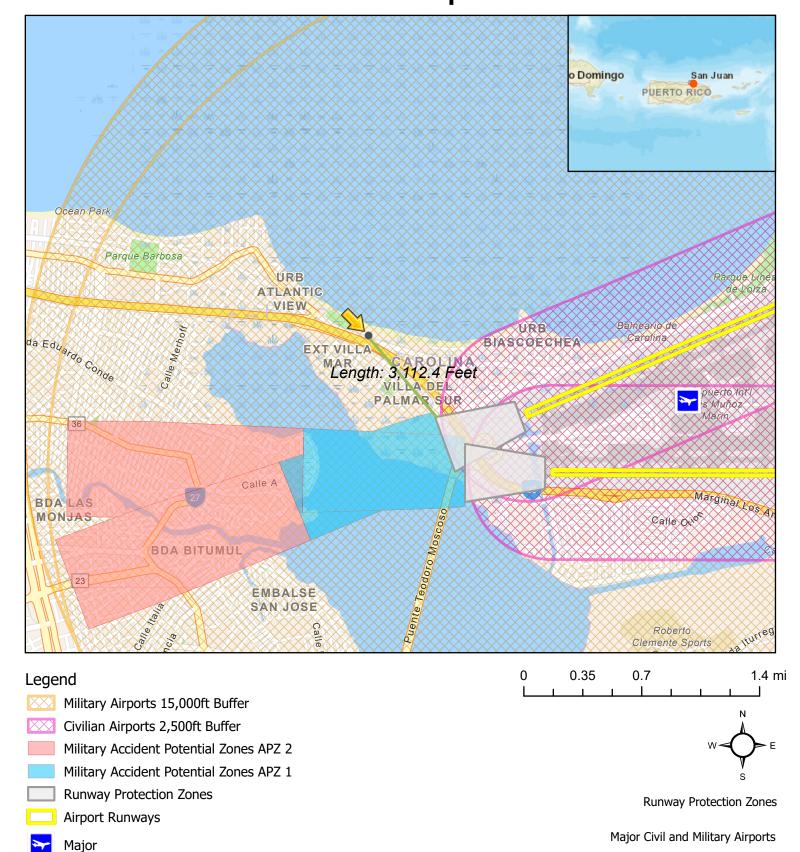
Step eight is implementation of the proposed action. The PRDOH will ensure that all measures prescribed in the steps above will be followed, as required.

Minor Airport

Juan M. Joaquin Hidalgo HNC Juan M. Joaquin, 4633 AVE. ISLA VERDE, COND. CASTILLO DEL Carolina, PR 00979

18.444717, -66.029518

## PR-SBF-02608 Airports



**CBRS Buffer Zone** 

Juan M. Joaquin Hidalgo HNC Juan M. Joaquin, 4633 AVE. ISLA VERDE, COND. CASTILLO DEL Carolina, PR 00979 18.444717, -66.029518

### PR-SBF-02608 CBRS

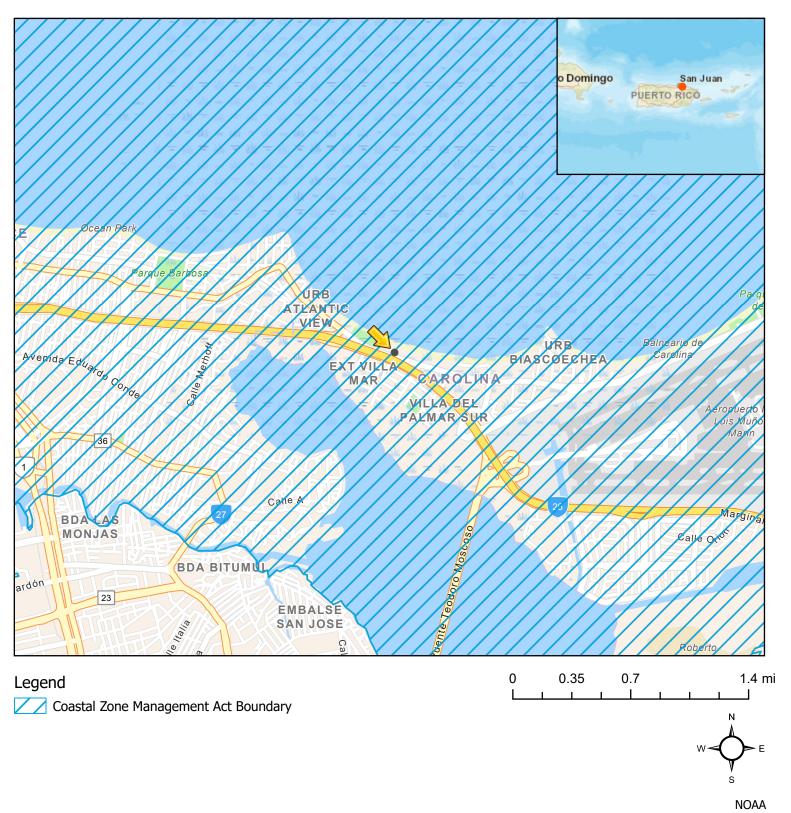


Coastal Barrier Resources Act Program

U.S. Fish and Wildlife Service

Juan M. Joaquin Hidalgo HNC Juan M. Joaquin, 4633 AVE. ISLA VERDE, COND. CASTILLO DEL Carolina, PR 00979 18.444717, -66.029518

### PR-SBF-02608 CZM



Coastal Zone Management Act

https://coast.noaa.gov/arcgis/rest/services/Hosted/CoastalZoneManagementAct/FeatureServer/0



# PR-SBF-02608 Endangered Species



**Endangered Species Habitat** 

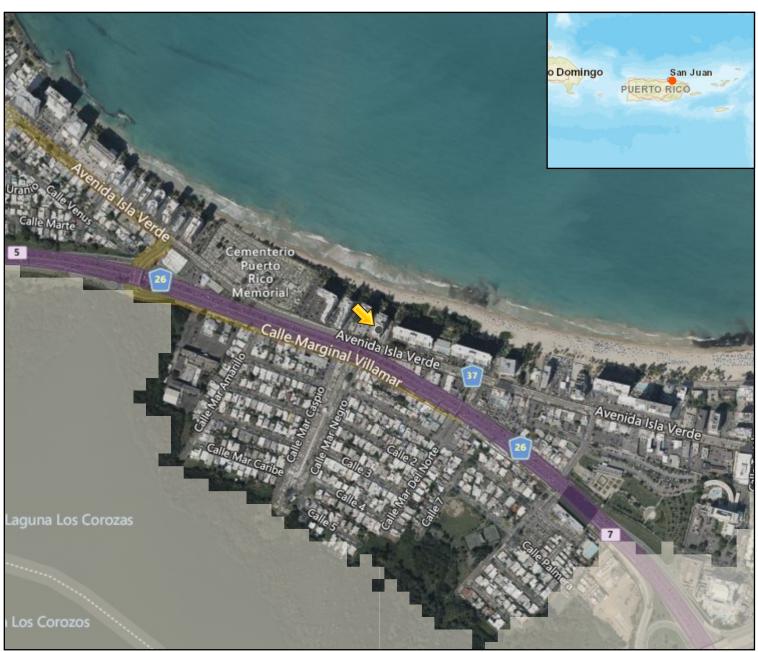
U.S. Fish and Wildlife Service

https://services.arcgis.com/QVENGdaPbd4LUkLV/arcgis/rest/services/USFWS\_Critical\_Habitat/FeatureServer/0



18.444717, -66.029518

### PR-SBF-02608 Farmlands





Farmland dataset

Juan M. Joaquin Hidalgo HNC Juan M. Joaquin, 4633 AVE. ISLA VERDE, COND. CASTILLO DEL Carolina, PR 00979

18.444717, -66.029518

# PR-SBF-02608 Flood Map





FEMA Map Service

Area of Undetermined Flood Hazard

0.2% Annual Chance Flood Hazard

Special Floodway

Future Conditions 1% Annual Chance Flood Hazard

Flood Insurance Rate Maps

Area with Reduced Risk Due to Levee

https://hazards.fema.gov/gis/nfhl/rest/services/public/NFHL/MapServer

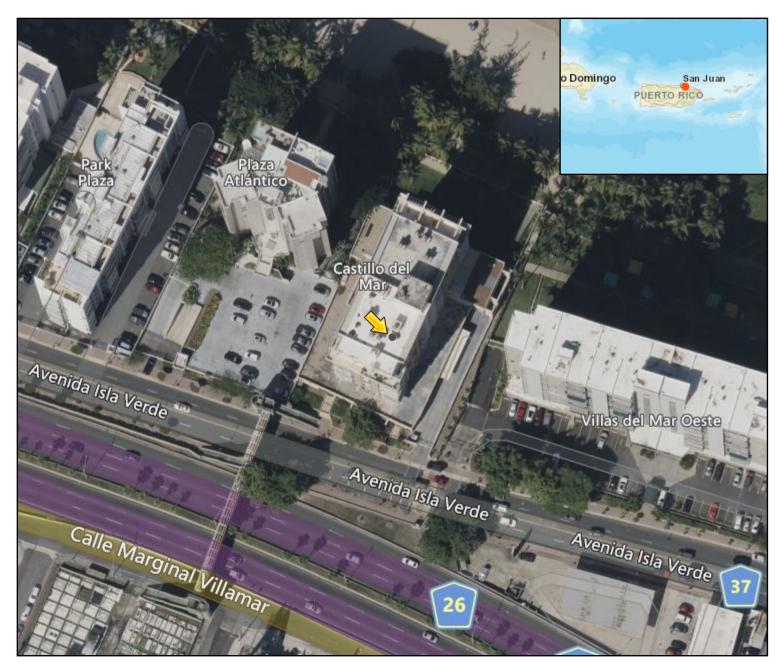
FEMA Floodzone Panels - Effective

10/5/2022 2:25 PM

Juan M. Joaquin Hidalgo HNC Juan M. Joaquin, 4633 AVE. ISLA VERDE, COND. CASTILLO DEL Carolina, PR 00979

18.444717, -66.029518

### PR-SBF-02608 Historic



#### Legend

- National Historic Landmark
- National Register of Historic Places

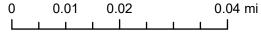
National Historic Landmark

National Register of Historic Places

National Register Of Historic Places Points

National Register of Historic Places Polygons

https://oech.pr.gov/ProgramaConservacionHistorica/Documents/Mapas% 20Cascos%20Remanentes%20y%20Comunidades.pdf https://oech.pr.gov/ProgramaConservacionHistorica/Documents/Mapas%20de% 20delimitaci%C3%B3n%20de%20cascos%20urbanos.pdf https://sigejp.pr.gov/portal/apps/webappviewer/index.html? id=b36c00df6e064b6a8f70a6593cf64b7e



 $W \longrightarrow S$ 

National Register of Historic Places

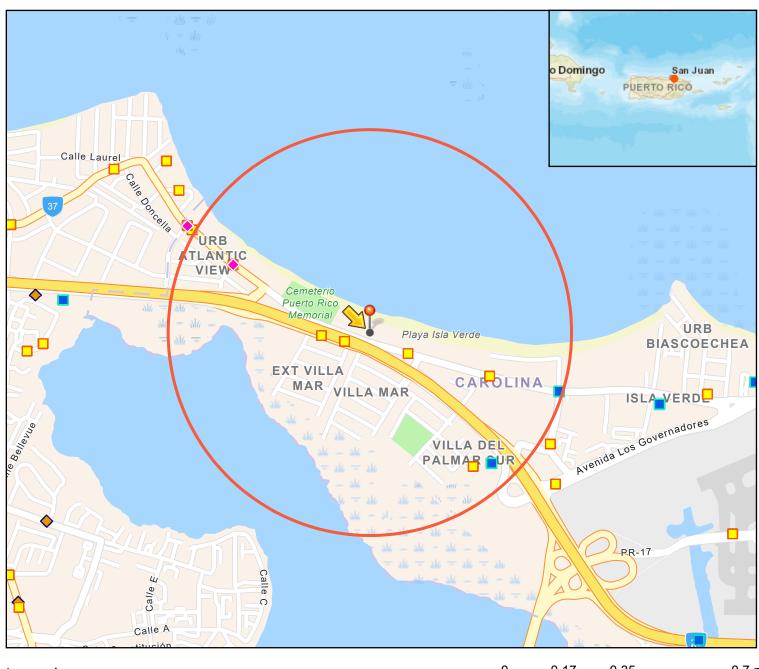
Local Historic Areas digitized by Horne

CaseID	Registry_ID	PGM_SYS_ID	Name	Location	Municipio	Latitude	Longitude Type	Report	Distance Imp	pact
PR-SBF-02608	110007822954	PRR000012948	ANTOINE DE PUERTO RICO	4780 ISLA VERDE AVE	CAROLINA	18.44386	-66.02788 RCRAIN	NFO https://echo.epa.gov/detailed-facility-report?fid=110007822954	647.2602076 No	
PR-SBF-02608	110037441505	PRR000021626	ESSO STANDARD OIL CO PR CO-177	CARR PR 190 KM 1.5	CAROLINA	18.440434	-66.030061 RCRAIN	NFO https://echo.epa.gov/detailed-facility-report?fid=110037441505	1565.158659 No	
PR-SBF-02608	110016713323	PRR000016725	WALGREENS #0156	5984 ISLA VERDE AVE	CAROLINA	18.44294	-66.02438 RCRAIN	NFO https://echo.epa.gov/detailed-facility-report?fid=110016713323	1893.760179 No	
PR-SBF-02608	110001661452	PR0000007212700314	LOIZA CLEANERS, INC.	AVE. ISLA VERDE #187	CAROLINA	18.44749	-66.03538 AIR	https://echo.epa.gov/detailed-facility-report?fid=110001661452	2266.830918 No	
PR-SBF-02608	110007819138	PRR000005629	SHELL CO PR LTD SS 804924 ISLA VERDE	ISLA VERDE AVE KM 2.4	CAROLINA	18.44749	-66.03538 RCRAIN	NFO https://echo.epa.gov/detailed-facility-report?fid=110007819138	2266.830918 No	
PR-SBF-02608	110032659193	PRR000020396	ANTOINE LAUNDRY	125 AVE ISLA VERDE	CAROLINA	18.44749	-66.03538 RCRAIN	NFO https://echo.epa.gov/detailed-facility-report?fid=110032659193	2266.830918 No	
PR-SBF-02608	110007821376	PRR000009613	READY MIX	CARR 3 KM 37.0 CANOVANILLA	CAROLINA	18.43927	-66.02509 RCRAIN	NFO https://echo.epa.gov/detailed-facility-report?fid=110007821376	2502.454487 No	
PR-SBF-02608	110007823114	PRR000013284	FARMACIA EL AMAL #61	CARR 3 KM 14 LOS COLOBOS	CAROLINA	18.43927	-66.02509 RCRAIN	NFO https://echo.epa.gov/detailed-facility-report?fid=110007823114	2502.454487 No	
PR-SBF-02608	110046338370	PRU000789	CONDOMINIO TROPICANA	TARTAK STREET # 5894	CAROLINA	18.44232	-66.0214 NPDES	https://echo.epa.gov/detailed-facility-report?fid=110046338370	2944.610805 No	

Juan M. Joaquin Hidalgo HNC Juan M. Joaquin, 4633 AVE. ISLA VERDE, COND. CASTILLO DEL Carolina, PR 00979

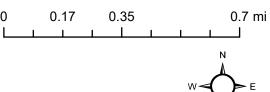
18.444717, -66.029518

### PR-SBF-02608 Toxics



#### Legend

- Toxic Substances Control Act
- Brownfields
- Hazardous waste
- Air pollution
- Water dischargers
- Toxic releases
- Superfund



**Envirofacts Facility Locations** 

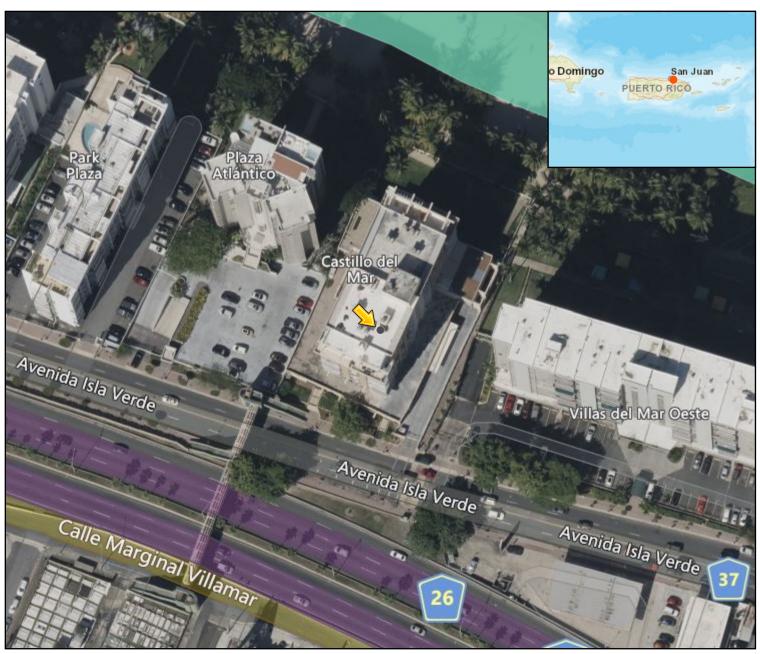
EPA

https://geopub.epa.gov/arcgis/rest/services/EMEF/efpoints/MapServer



18.444717, -66.029518

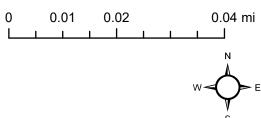
### PR-SBF-02608 Wetlands



Legend

Estuarine and Marine Deepwater

Estuarine and Marine Wetland



National Wetlands Inventory

U.S. Fish and Wildlife Service

https://www.fws.gov/wetlandsmapservice/rest/services/Wetlands/MapServer



## PR-SBF-02608 Wild and Scenic 18,444717, -66.029518



National Wild and Scenic River System

National Park Service

https://apps.fs.usda.gov/arcx/rest/services/EDW/EDW\_WildScenicRiverSegments\_01/MapServer/1