

U.S. Department of Housing and Urban Development

451 Seventh Street, SW Washington, DC 20410 www.hud.gov espanol.hud.gov

Environmental Review for Activity/Project that is Categorically Excluded Subject to Section 58.5 Pursuant to 24 CFR 58.35(a)

Project Information

Project Name: PR-SBF-07826

HEROS Number: 900000010305799

State / Local Identifier:

Project Location: , Vega Baja, PR 00963

Additional Location Information:

The project is located at latitude 18.44536004, longitude -66.38834535 at the address given above. Tax ID Number: 035-068-014-12-001

Description of the Proposed Project [24 CFR 50.12 & 58.32; 40 CFR 1508.25]:

This project (PR-SBF-07826) entails the award of a small business recovery grant to Antojitos Floy's, a restaurant business, at Calle JJ Acosta, Lote #76 PUEBLO WARD, Vega Baja, PR 00963. Tax ID Number: 035-068-014-12-001. Coordinates (latitude 18.44536004, longitude -66.38834535). The specific scope of work for this project includes payment of rent/mortgage, utilities, purchase of inventory, and the purchase of equipment including: installation of replacement vent hood, suppression system, extractor, 6 burner stove, and 40 lb floor fryer. Other non-affixed equipment: 2 door refrigerator, 2 door freezer, and a 27" Fogel sandwich unit. Project funding amount: \$30,466.15

Level of Environment Review Determination:

Categorically Excluded per 24 CFR 58.35(a), and subject to laws and authorities at §58.5: 58.35(a)(3)(iii)

Funding Information

Grant Number	HUD Program	Program Name	
		CDBG-DR Puerto Rico Small Business Financing	
B-17-DM-72-0001	Other	Program	
		CDBG-DR Puerto Rico Small Business Financing	
B-18-DP-72-0001	Other	Program	

Estimated Total HUD Funded Amount: \$30,466.15

Estimated Total Project Cost [24 CFR 58.2 (a) (5)]: \$30,466.15

Mitigation Measures and Conditions [CFR 1505.2(c)]:

Summarized below are all mitigation measures adopted by the Responsible Entity to reduce, avoid or eliminate adverse environmental impacts and to avoid non-compliance or non-conformance with the above-listed authorities and factors. These measures/conditions must be incorporated into project contracts, development agreements and other relevant documents. The staff responsible for implementing and monitoring mitigation measures should be clearly identified in the mitigation plan.

Law, Authority, or Factor	Mitigation Measure or Condition	Comments on Completed Measures	Complete
Floodplain Management	none	N/A	Applicant must buy Flood Insurance.

Determination:

	it does not require requires any formal	any mitigation for compliance v	o EXEMPT per Section 58.34(a)(12), because with any listed statutes or authorities, now y be committed and drawn down after t; OR
∀	statutes or authoritie consultation/mitigation	s listed at Section 58.5 requires for protocol requirements, publis	overt to Exempt status because one or more formal consultation or mitigation. Complete the NOI/RROF and obtain "Authority to Use 58.71 before committing or drawing down
		al Assessment according to Pa	ally categorically excluded, is now subject to art 58 Subpart E due to extraordinary
Prepai	er Signature:	J. Lownp	Date: <u>Feb. 7, 2023</u>
Name	/ Title/ Organization:	Ivelisse Lorenzo / / Departmer	nt of Housing - Puerto Rico
Respo	nsible Entity Agency O	fficial Signature:	Date: <u>Feb. 7, 2023</u>
Name	/ Title: <u> Ivelisse Lor</u>	enzo, Permits and Environm	nental Compliance Specialist
	• •	•	ial must be retained on file by the or the activity / project (ref: 24 CFR Part

58.38) and in accordance with recordkeeping requirements for the HUD program(s).

02/07/2023 11:06 Page 2 of 2



U.S. Department of Housing and Urban Development

451 Seventh Street, SW Washington, DC 20410 www.hud.gov espanol.hud.gov

Environmental Review for Activity/Project that is Categorically Excluded Subject to Section 58.5 Pursuant to 24 CFR 58.35(a)

Project Information

Project Name:	PR-SBF-0	07826
HEROS Number:	9000000	010305799
Responsible Entity		Department of Housing - Puerto Rico, P.O. Box 21365 San Juan PR 00928
State / Local Ident	ifier:	
RE Preparer: Ivel	lisse Lore	nzo
Certifying Officer:		
Grant Recipient (if	differen	t than Responsible Entity):
Point of Contact:		
Consultant (if app	licable):	HORNE LLP

Point of Contact: Justin Neely

Project Location: , Vega Baja, PR 00963

Additional Location Information:

The project is located at latitude 18.44536004, longitude -66.38834535 at the address given above. Tax ID Number: 035-068-014-12-001

Direct Comments to:

Description of the Proposed Project [24 CFR 50.12 & 58.32; 40 CFR 1508.25]:

This project (PR-SBF-07826) entails the award of a small business recovery grant to Antojitos Floy's, a restaurant business, at Calle JJ Acosta, Lote #76 PUEBLO WARD, Vega Baja, PR 00963. Tax ID Number: 035-068-014-12-001. Coordinates (latitude 18.44536004, longitude -66.38834535). The specific scope of work for

this project includes payment of rent/mortgage, utilities, purchase of inventory, and the purchase of equipment including: installation of replacement vent hood, suppression system, extractor, 6 burner stove, and 40 lb floor fryer. Other non-affixed equipment: 2 door refrigerator, 2 door freezer, and a 27" Fogel sandwich unit. Project funding amount: \$30,466.15

Maps, photographs, and other documentation of project location and description:

Level of Environmental Review Determination: Categorically Excluded per 24 CFR 58.35(a), and subject to laws and authorities at 58.5: 58.35(a)(3)(iii)

Determination:

	This categorically excluded activity/project converts to EXEMPT per Section 58.34(a)(12), because it does not require any mitigation for compliance with any listed statutes or authorities, nor requires any formal permit or license; Funds may be committed and drawn down after certification of this part for this (now) EXEMPT project; OR
	drawn down after certification of this part for this (flow) EXEMPT project, OK
✓	This categorically excluded activity/project cannot convert to Exempt status because one or more statutes or authorities listed at Section 58.5 requires formal consultation or mitigation. Complete consultation/mitigation protocol requirements, publish NOI/RROF and obtain "Authority to Use Grant Funds" (HUD 7015.16) per Section 58.70 and 58.71 before committing or drawing down any funds; OR
	This project is not categorically excluded OR, if originally categorically excluded, is now subject to a full Environmental Assessment according to Part 58 Subpart E due to extraordinary circumstances (Section 58.35(c)).

Approval Documents:

7015.15 certified by Certifying Officer on:

7015.16 certified by Authorizing Officer on:

Funding Information

Grant / Project Identification	HUD Program	Program Name	
Number			
B-17-DM-72-0001	Other	CDBG-DR Puerto Rico Small Business Financing	

		Program
		CDBG-DR Puerto Rico Small Business Financing
B-18-DP-72-0001	Other	Program

Estimated Total HUD Funded, Assisted \$30,466.15 or Insured Amount:

Estimated Total Project Cost: \$30,466.15

Compliance with 24 CFR §50.4, §58.5 and §58.6 Laws and Authorities

Compliance Factors: Statutes, Executive Orders, and Regulations listed at 24 CFR §50.4, §58.5, and §58.6	Are formal compliance steps or mitigation required?	Compliance determination (See Appendix A for source determinations)		
STATUTES, EXECUTIVE ORE	DERS, AND REGULATIO	NS LISTED AT 24 CFR §50.4 & § 58.6		
Airport Hazards Clear Zones and Accident Potential Zones; 24 CFR Part 51 Subpart D	s and Accident Potential approximately 94,515.7 feet away			
Coastal Barrier Resources Act Coastal Barrier Resources Act, as amended by the Coastal Barrier Improvement Act of 1990 [16 USC 3501]	□ Yes ☑ No	This project is not located in a CBRS Unit. It is 7,891.5 feet from a protected area. Therefore, this project has no potential to impact a CBRS Unit and is in compliance with the Coastal Barrier Resources Act.		
Flood Insurance Flood Disaster Protection Act of 1973 and National Flood Insurance Reform Act of 1994 [42 USC 4001- 4128 and 42 USC 5154a]	□ Yes ☑ No	Flood Map Number 72000C0285J, effective on 11/18/2009:The structure or insurable property is not located in a FEMA-designated Special Flood Hazard Area. While flood insurance may not be mandatory in this instance, HUD recommends that all insurable structures maintain flood insurance under the National Flood Insurance Program (NFIP). The project is in compliance with flood insurance requirements.		
STATUTES, EXECUTIVE ORDERS, AND REGULATIONS LISTED AT 24 CFR §50.4 & § 58.5				
Air Quality Clean Air Act, as amended,	☐ Yes ☑ No	Based on the project description, this project includes no activities that would		

particularly section 176(c) & (d); 40 CFR Parts 6, 51, 93		require further evaluation under the Clean Air Act. The project is in compliance with the Clean Air Act.	
Coastal Zone Management Act Coastal Zone Management Act, sections 307(c) & (d)	□ Yes ☑ No	This project is not located in or does no affect a Coastal Zone as defined in the state Coastal Management Plan. The project is located 4,112.4 feet from the coastal zone. The project is in compliance with the Coastal Zone Management Act.	
Contamination and Toxic Substances 24 CFR 50.3(i) & 58.5(i)(2)]	□ Yes ☑ No	Site contamination was evaluated as follows: None of the above. On-site or nearby toxic, hazardous, or radioactive substances that could affect the health and safety of project occupants or conflict with the intended use of the property were not found. The project is in compliance with contamination and toxic substances requirements.	
Endangered Species Act Endangered Species Act of 1973, particularly section 7; 50 CFR Part 402	☐ Yes ☑ No	This project will have No Effect on listed species due to the nature of the activities involved in the project. This project is in compliance with the Endangered Species Act. This project clears via the project criteria 4 of the USFWS Blanket Clearance Letter. "Rehabilitation of existing occupied single family homes, and buildings; provided that equipment storage or staging areas are not located on vacant property harboring a wetland and/or forested vegetation and that the lighting associated to the new facility is not visible directly or indirectly from a beach."	
Explosive and Flammable Hazards Above-Ground Tanks)[24 CFR Part 51 Subpart C	□ Yes ☑ No	Based on the project description the project includes no activities that would require further evaluation under this section. The project is in compliance with explosive and flammable hazard requirements.	
Farmlands Protection Farmland Protection Policy Act of 1981, particularly sections 1504(b) and 1541; 7 CFR Part 658	□ Yes ☑ No	This project does not include any activities that could potentially convert agricultural land to a non-agricultural use. The project is in compliance with the Farmland Protection Policy Act.	

Floodplain Management	☑ Yes □ No	Flood Map Number 72000C0285J,		
Executive Order 11988, particularly section 2(a); 24 CFR Part 55		effective on 11/18/2009: This project is located in a 100-year floodplain based on the ABFE map. The 5-Step Process is applicable per 55.12(a)(1-4). With the 5-Step Process the project will be in compliance with Executive Order 11988. Executive Order (EO) 11988 within HUD Regulations 24 CFR Part 55 details floodplain management. Applicant must buy Flood Insurance as part of the mitigation plan.		
Historic Preservation	☐ Yes ☑ No	(Circa 1928) Based on the project		
National Historic Preservation Act of 1966, particularly sections 106 and 110; 36 CFR Part 800		description the project is covered by a Programmatic Agreement that includes an applicable exemption that exempts this project from the requirements of Section 106. The project is in compliance with Section 106.		
Noise Abatement and Control	☐ Yes ☑ No	Based on the project description, this		
Noise Control Act of 1972, as amended by the Quiet Communities		project includes no activities that would require further evaluation under HUD's		
Act of 1978; 24 CFR Part 51 Subpart		noise regulation. The project is in		
B		compliance with HUD's Noise regulation.		
Sole Source Aquifers	☐ Yes ☑ No	Based on the project description, the		
Safe Drinking Water Act of 1974, as		project consists of activities that are		
amended, particularly section		unlikely to have an adverse impact on		
1424(e); 40 CFR Part 149		groundwater resources. According to		
		EPA, there are no sole source aquifers in		
		Puerto Rico. The project is in		
		compliance with Sole Source Aquifer requirements.		
Wetlands Protection	☐ Yes ☑ No	Based on the project description this		
Executive Order 11990, particularly		project includes no activities that would		
sections 2 and 5		require further evaluation under this		
		section. The project is in compliance with Executive Order 11990.		
Wild and Scenic Rivers Act	☐ Yes ☑ No	This project is not within proximity of a		
Wild and Scenic Rivers Act of 1968,	_ 103 = 110	NWSRS river. The project is located		
particularly section 7(b) and (c)		212,064.7 feet from the nearest Wild		
		and Scenic River. The project is in		
		compliance with the Wild and Scenic		
		Rivers Act.		
HUD HOUSING ENVIRONMENTAL STANDARDS				

ENVIRONMENTAL JUSTICE				
Environmental Justice				
Executive Order 12898 identified in the project's total		identified in the project's total		
	environmental review. The project is			
	compliance with Executive Order 128			

Mitigation Measures and Conditions [40 CFR 1505.2(c)]:

Summarized below are all mitigation measures adopted by the Responsible Entity to reduce, avoid or eliminate adverse environmental impacts and to avoid non-compliance or non-conformance with the above-listed authorities and factors. These measures/conditions must be incorporated into project contracts, development agreements and other relevant documents. The staff responsible for implementing and monitoring mitigation measures should be clearly identified in the mitigation plan.

Law, Authority, or Factor	Mitigation Measure or Condition	Comments on Completed Measures	Mitigation Plan	Complete
Floodplain Management	none	N/A	Applicant must buy Flood Insurance.	

Project Mitigation Plan

The structure is located in the ABFE Zone A (100 yr. floodplain), applicant must buy flood insurance for mitigation/minimization.

Supporting documentation on completed measures

APPENDIX A: Related Federal Laws and Authorities

Airport Hazards

General policy	Legislation	Regulation
It is HUD's policy to apply standards to		24 CFR Part 51 Subpart D
prevent incompatible development		
around civil airports and military airfields.		

1. To ensure compatible land use development, you must determine your site's proximity to civil and military airports. Is your project within 15,000 feet of a military airport or 2,500 feet of a civilian airport?

✓ No

Based on the response, the review is in compliance with this section. Document and upload the map showing that the site is not within the applicable distances to a military or civilian airport below

Yes

Screen Summary

Compliance Determination

The nearest airport RPZ/CZ is approximately 94,515.7 feet away. The project site is not within 15,000 feet of a military airport or 2,500 feet of a civilian airport. The project is in compliance with Airport Hazards requirements.

Supporting documentation

PR-SBF-07826 Airports.pdf

Are formal compliance steps or mitigation required?

Yes

Coastal Barrier Resources

General requirements	Legislation	Regulation
HUD financial assistance may not be	Coastal Barrier Resources Act	
used for most activities in units of the	(CBRA) of 1982, as amended by	
Coastal Barrier Resources System	the Coastal Barrier Improvement	
(CBRS). See 16 USC 3504 for limitations	Act of 1990 (16 USC 3501)	
on federal expenditures affecting the		
CBRS.		

1. Is the project located in a CBRS Unit?

✓ No

Document and upload map and documentation below.

Yes

Screen Summary

Compliance Determination

This project is not located in a CBRS Unit. It is 7,891.5 feet from a protected area. Therefore, this project has no potential to impact a CBRS Unit and is in compliance with the Coastal Barrier Resources Act.

Supporting documentation

PR-SBF-07826 CBRS.pdf

Are formal compliance steps or mitigation required?

Yes

Flood Insurance

General requirements	Legislation	Regulation
Certain types of federal financial assistance may not be	Flood Disaster	24 CFR 50.4(b)(1)
used in floodplains unless the community participates	Protection Act of 1973	and 24 CFR 58.6(a)
in National Flood Insurance Program and flood	as amended (42 USC	and (b); 24 CFR
insurance is both obtained and maintained.	4001-4128)	55.1(b).

1. Does this project involve <u>financial assistance for construction, rehabilitation, or acquisition of a mobile home, building, or insurable personal property?</u>

No. This project does not require flood insurance or is excepted from flood insurance.

✓ Yes

2. Upload a FEMA/FIRM map showing the site here:

PR-SBF-07826 ABFE.pdf PR-SBF-07826 Flood Map.pdf

The Federal Emergency Management Agency (FEMA) designates floodplains. The <u>FEMA Map Service Center</u> provides this information in the form of FEMA Flood Insurance Rate Maps (FIRMs). For projects in areas not mapped by FEMA, use the best available information to determine floodplain information. Include documentation, including a discussion of why this is the best available information for the site. Provide FEMA/FIRM floodplain zone designation, panel number, and date within your documentation.

Is the structure, part of the structure, or insurable property located in a FEMA-designated Special Flood Hazard Area?

✓ No

Based on the response, the review is in compliance with this section.

Yes

4. While flood insurance is not mandatory for this project, HUD strongly recommends that all insurable structures maintain flood insurance under the National Flood Insurance Program (NFIP). Will flood insurance be required as a mitigation measure or condition?

Yes

✓ No

Screen Summary

Compliance Determination

Flood Map Number 72000C0285J, effective on 11/18/2009:The structure or insurable property is not located in a FEMA-designated Special Flood Hazard Area. While flood insurance may not be mandatory in this instance, HUD recommends that all insurable structures maintain flood insurance under the National Flood Insurance Program (NFIP). The project is in compliance with flood insurance requirements.

Supporting documentation

Are formal compliance steps or mitigation required?

Yes

Air Quality

General requirements	Legislation	Regulation
The Clean Air Act is administered	Clean Air Act (42 USC 7401 et seq.)	40 CFR Parts 6, 51
by the U.S. Environmental	as amended particularly Section	and 93
Protection Agency (EPA), which	176(c) and (d) (42 USC 7506(c) and	
sets national standards on ambient	(d))	
pollutants. In addition, the Clean		
Air Act is administered by States,		
which must develop State		
Implementation Plans (SIPs) to		
regulate their state air quality.		
Projects funded by HUD must		
demonstrate that they conform to		
the appropriate SIP.		

1. Does your project include new construction or conversion of land use facilitating the development of public, commercial, or industrial facilities OR five or more dwelling units?

Yes

✓ No

Based on the response, the review is in compliance with this section.

Screen Summary

Compliance Determination

Based on the project description, this project includes no activities that would require further evaluation under the Clean Air Act. The project is in compliance with the Clean Air Act.

Supporting documentation

Are formal compliance steps or mitigation required?

Yes

Coastal Zone Management Act

General requirements	Legislation	Regulation
Federal assistance to applicant	Coastal Zone Management	15 CFR Part 930
agencies for activities affecting	Act (16 USC 1451-1464),	
any coastal use or resource is	particularly section 307(c) and	
granted only when such	(d) (16 USC 1456(c) and (d))	
activities are consistent with		
federally approved State Coastal		
Zone Management Act Plans.		

1. Is the project located in, or does it affect, a Coastal Zone as defined in your state Coastal Management Plan?

Yes

✓ No

Based on the response, the review is in compliance with this section. Document and upload all documents used to make your determination below.

Screen Summary

Compliance Determination

This project is not located in or does not affect a Coastal Zone as defined in the state Coastal Management Plan. The project is located 4,112.4 feet from the coastal zone. The project is in compliance with the Coastal Zone Management Act.

Supporting documentation

PR-SBF-07826 CZM.pdf

Are formal compliance steps or mitigation required?

Yes

Contamination and Toxic Substances

General requirements	Legislation	Regulations
It is HUD policy that all properties that are being		24 CFR 58.5(i)(2)
proposed for use in HUD programs be free of		24 CFR 50.3(i)
hazardous materials, contamination, toxic		
chemicals and gases, and radioactive substances,		
where a hazard could affect the health and safety		
of the occupants or conflict with the intended		
utilization of the property.		

1. How was site contamination evaluated? Select all that apply. Document and upload documentation and reports and evaluation explanation of site contamination below.

American Society for Testing and Materials (ASTM) Phase I Environmental Site Assessment (ESA)

ASTM Phase II ESA

Remediation or clean-up plan

ASTM Vapor Encroachment Screening

- ✓ None of the Above
- 2. Were any on-site or nearby toxic, hazardous, or radioactive substances found that could affect the health and safety of project occupants or conflict with the intended use of the property? (Were any recognized environmental conditions or RECs identified in a Phase I ESA and confirmed in a Phase II ESA?)

✓ No

Explain:

Based on ECHO reports for the facilities, there is no impact for the intended use of this project. See attached table.

Based on the response, the review is in compliance with this section.

Yes

Screen Summary

Compliance Determination

Site contamination was evaluated as follows: None of the above. On-site or nearby toxic, hazardous, or radioactive substances that could affect the health and safety of project occupants or conflict with the intended use of the property were not found. The project is in compliance with contamination and toxic substances requirements.

Supporting documentation

PR-SBF-07826 Toxics(1).pdf PR-SBF-07826 Toxics Table.pdf

Are formal compliance steps or mitigation required? Yes

Endangered Species

General requirements	ESA Legislation	Regulations
Section 7 of the Endangered Species Act (ESA)	The Endangered	50 CFR Part
mandates that federal agencies ensure that	Species Act of 1973 (16	402
actions that they authorize, fund, or carry out	U.S.C. 1531 et seq.);	
shall not jeopardize the continued existence of	particularly section 7	
federally listed plants and animals or result in the	(16 USC 1536).	
adverse modification or destruction of designated		
critical habitat. Where their actions may affect		
resources protected by the ESA, agencies must		
consult with the Fish and Wildlife Service and/or		
the National Marine Fisheries Service ("FWS" and		
"NMFS" or "the Services").		

1. Does the project involve any activities that have the potential to affect specifies or habitats?

✓ No, the project will have No Effect due to the nature of the activities involved in the project.

This selection is only appropriate if none of the activities involved in the project have potential to affect species or habitats. Examples of actions without potential to affect listed species may include: purchasing existing buildings, completing interior renovations to existing buildings, and replacing exterior paint or siding on existing buildings.

Based on the response, the review is in compliance with this section.

No, the project will have No Effect based on a letter of understanding, memorandum of agreement, programmatic agreement, or checklist provided by local HUD office

Yes, the activities involved in the project have the potential to affect species and/or habitats.

Screen Summary

Compliance Determination

This project will have No Effect on listed species due to the nature of the activities involved in the project. This project is in compliance with the Endangered Species Act. This project clears via the project criteria 4 of the USFWS Blanket Clearance Letter. "Rehabilitation of existing occupied single family homes, and buildings; provided that equipment storage or staging areas are not located on vacant property harboring a wetland and/or forested vegetation and that the lighting associated to the new facility is not visible directly or indirectly from a beach."

Supporting documentation

PR-SBF-07826 Endangered Species.pdf

Are formal compliance steps or mitigation required?
Yes

Explosive and Flammable Hazards

General requirements	Legislation	Regulation
HUD-assisted projects must meet	N/A	24 CFR Part 51
Acceptable Separation Distance (ASD)		Subpart C
requirements to protect them from		
explosive and flammable hazards.		

1.	Is the proposed HUD-assisted project itself the development of a hazardous facility (a
facility	that mainly stores, handles or processes flammable or combustible chemicals such as
bulk fu	el storage facilities and refineries)?

✓	No
	Yes

2. Does this project include any of the following activities: development, construction, rehabilitation that will increase residential densities, or conversion?

✓	No

Based on the response, the review is in compliance with this section.

Yes

Screen Summary

Compliance Determination

Based on the project description the project includes no activities that would require further evaluation under this section. The project is in compliance with explosive and flammable hazard requirements.

Supporting documentation

Are formal compliance steps or mitigation required?

Yes

Farmlands Protection

General requirements	Legislation	Regulation
The Farmland Protection	Farmland Protection Policy	7 CFR Part 658
Policy Act (FPPA) discourages	Act of 1981 (7 U.S.C. 4201 et	
federal activities that would	seq.)	
convert farmland to		
nonagricultural purposes.		

Does your project include any activities, including new construction, acquisition of undeveloped land or conversion, that could convert agricultural land to a non-agricultural use?

Yes



If your project includes new construction, acquisition of undeveloped land or conversion, explain how you determined that agricultural land would not be converted:

Based on the response, the review is in compliance with this section. Document and upload all documents used to make your determination below.

Screen Summary

Compliance Determination

This project does not include any activities that could potentially convert agricultural land to a non-agricultural use. The project is in compliance with the Farmland Protection Policy Act.

Supporting documentation

PR-SBF-07826 Farmlands.pdf

Are formal compliance steps or mitigation required?

Yes

Floodplain Management

General Requirements	Legislation	Regulation
Executive Order 11988,	Executive Order 11988	24 CFR 55
Floodplain Management,		
requires federal activities to		
avoid impacts to floodplains		
and to avoid direct and indirect		
support of floodplain		
development to the extent		
practicable.		

1. Do any of the following exemptions apply? Select the applicable citation? [only one selection possible]

55.12(c)(3)

55.12(c)(4)

55.12(c)(5)

55.12(c)(6)

55.12(c)(7)

55.12(c)(8)

55.12(c)(9)

55.12(c)(10)

55.12(c)(11)

✓ None of the above

2. Upload a FEMA/FIRM map showing the site here:

PR-SBF-07826 ABFE.pdf PR-SBF-07826 Flood Map.pdf

The Federal Emergency Management Agency (FEMA) designates floodplains. The FEMA Map Service Center provides this information in the form of FEMA Flood Insurance Rate Maps (FIRMs). For projects in areas not mapped by FEMA, use **the best available information** to determine floodplain information. Include documentation, including a discussion of why this is the best available information for the site.

Does your project occur in a floodplain?

No

✓ Yes

Select the applicable floodplain using the FEMA map or the best available information:

Floodway

Coastal High Hazard Area (V Zone)

√ 100-year floodplain (A Zone)

500-year floodplain (B Zone or shaded X Zone)

8-Step Process

Does the 8-Step Process apply? Select one of the following options:

8-Step Process applies

✓ **5-Step Process** is applicable per 55.12(a)(1-4). Provide documentation of 5-Step Process.

Document and upload the completed 5-Step Process below. Select the applicable citation: [only one can be selected]

55.12(a)(1)

55.12(a)(2)

55.12(a)(3)

✓ 55.12(a)(4)

8-Step Process is inapplicable per 55.12(b)(1-5).

Mitigation

For the project to be brought into compliance with this section, all adverse impacts must be mitigated. Explain in detail the exact measures that must be implemented to mitigate for the impact or effect, including the timeline for implementation. This information will be automatically included in the Mitigation summary for the environmental review. If negative effects cannot be mitigated, cancel the project using the button at the bottom of this screen.

none

Which of the following mitigation/minimization measures have been identified for this project in the 8-Step or 5-Step Process? Select all that apply.

Permeable surfaces

Natural landscape enhancements that maintain or restore natural hydrology

Planting or restoring native plant species

Bioswales

Evapotranspiration

Stormwater capture and reuse

Green or vegetative roofs with drainage provisions

Natural Resources Conservation Service conservation easements or similar easements

Floodproofing of structures

Elevating structures including freeboarding above the required base flood elevations

Other

Screen Summary

Compliance Determination

Flood Map Number 72000C0285J, effective on 11/18/2009: This project is located in a 100-year floodplain based on the ABFE map. The 5-Step Process is applicable per 55.12(a)(1-4). With the 5-Step Process the project will be in compliance with Executive Order 11988. Executive Order (EO) 11988 within HUD Regulations 24 CFR Part 55 details floodplain management. Applicant must buy Flood Insurance as part of the mitigation plan.

Supporting documentation

PR-SBF-07826 5 Step.pdf

Are formal compliance steps or mitigation required?

✓ Yes

No

Historic Preservation

General requirements	Legislation	Regulation
Regulations under	Section 106 of the	36 CFR 800 "Protection of Historic
Section 106 of the	National Historic	Properties"
National Historic	Preservation Act	https://www.govinfo.gov/content/pkg/CFR
Preservation Act	(16 U.S.C. 470f)	-2012-title36-vol3/pdf/CFR-2012-title36-
(NHPA) require a		vol3-part800.pdf
consultative process		
to identify historic		
properties, assess		
project impacts on		
them, and avoid,		
minimize, or mitigate		
adverse effects		

Threshold Is Section 106 review required for your project?

No, because the project consists solely of activities listed as exempt in a Programmatic Agreement (PA). (See the PA Database to find applicable PAs.)

No, because the project consists solely of activities included in a No Potential to Cause Effects memo or other determination [36 CFR 800.3(a)(1)].

Yes, because the project includes activities with potential to cause effects (direct or indirect).

Threshold (a). Either upload the PA below or provide a link to it here:

https://www.hudexchange.info/sites/onecpd/assets/File/PR-FEMA-Prototype-2019-PA-Section-106.pdf

Upload exemption(s) below or copy and paste all applicable text here:

This case clears on the following Programmatic Agreement Allowances, applied by C. Warner, M.A. and verified by L. Poche, M.A.: Architecture-Appendix B, Tier II, Allowance B.2.a: B. BUILDINGS AND STRUCTURES 2. Building Contents a. Repair or replacement of building contents including furniture, movable partitions, computers, cabinetry, supplies, and equipment and any other moveable items which are not character defining features of a historic property. Architecture- Appendix B, Tier II, Allowance B.3.c: II. Second Tier Allowances B. BUILDINGS AND STRUCTURES 3. Utilities and Mechanical, Electrical, and Security Systems c. Installation or replacement of interior fire detection, fire suppression, or security alarm systems. The allowance does not apply to surface mounted wiring, conduits, piping, etc., unless previously existing, provided that installation of the system hardware does not damage or cause the removal of character-

defining architectural features and can be easily removed in the future. Archaeology - n/a.

Based on the response, the review is in compliance with this section.

Screen Summary

Compliance Determination

(Circa 1928) Based on the project description the project is covered by a Programmatic Agreement that includes an applicable exemption that exempts this project from the requirements of Section 106. The project is in compliance with Section 106.

Supporting documentation

PR-SBF-07826 Historic.pdf

Are formal compliance steps or mitigation required?

Yes

Noise Abatement and Control

General requirements	nents Legislation	
HUD's noise regulations protect	Noise Control Act of 1972	Title 24 CFR 51
residential properties from		Subpart B
excessive noise exposure. HUD	General Services Administration	
encourages mitigation as	Federal Management Circular 75-	
appropriate.	2: "Compatible Land Uses at	
	Federal Airfields"	

1. What activities does your project involve? Check all that apply:

New construction for residential use

Rehabilitation of an existing residential property

A research demonstration project which does not result in new construction or reconstruction

An interstate land sales registration

Any timely emergency assistance under disaster assistance provision or appropriations which are provided to save lives, protect property, protect public health and safety, remove debris and wreckage, or assistance that has the effect of restoring facilities substantially as they existed prior to the disaster

✓ None of the above

Screen Summary

Compliance Determination

Based on the project description, this project includes no activities that would require further evaluation under HUD's noise regulation. The project is in compliance with HUD's Noise regulation.

Supporting documentation

Are formal compliance steps or mitigation required?

Yes

Sole Source Aquifers

General requirements	Legislation	Regulation					
The Safe Drinking Water Act of 1974	Safe Drinking Water Act	40 CFR Part 149					
protects drinking water systems	of 1974 (42 U.S.C. 201,						
which are the sole or principal	300f et seq., and 21						
drinking water source for an area and	U.S.C. 349)						
which, if contaminated, would create							
a significant hazard to public health.							

1.	Does the project consist solely of acquisition, leasing, or rehabilitation of an existing
building	g(s)?

✓ Yes

Based on the response, the review is in compliance with this section.

No

Screen Summary

Compliance Determination

Based on the project description, the project consists of activities that are unlikely to have an adverse impact on groundwater resources. According to EPA, there are no sole source aquifers in Puerto Rico. The project is in compliance with Sole Source Aquifer requirements.

Supporting documentation

Are formal compliance steps or mitigation required?

Yes

Wetlands Protection

General requirements	Legislation	Regulation
Executive Order 11990 discourages direct or	Executive Order	24 CFR 55.20 can be
indirect support of new construction impacting	11990	used for general
wetlands wherever there is a practicable		guidance regarding
alternative. The Fish and Wildlife Service's		the 8 Step Process.
National Wetlands Inventory can be used as a		
primary screening tool, but observed or known		
wetlands not indicated on NWI maps must also		
be processed Off-site impacts that result in		
draining, impounding, or destroying wetlands		
must also be processed.		

1. Does this project involve new construction as defined in Executive Order 11990, expansion of a building's footprint, or ground disturbance? The term "new construction" shall include draining, dredging, channelizing, filling, diking, impounding, and related activities and any structures or facilities begun or authorized after the effective date of the Order

/		
v	N	O

Based on the response, the review is in compliance with this section.

Yes

Screen Summary

Compliance Determination

Based on the project description this project includes no activities that would require further evaluation under this section. The project is in compliance with Executive Order 11990.

Supporting documentation

PR-SBF-07826 Wetlands.pdf

Are formal compliance steps or mitigation required?

Yes

Wild and Scenic Rivers Act

General requirements	Legislation	Regulation
The Wild and Scenic Rivers Act	The Wild and Scenic Rivers	36 CFR Part 297
provides federal protection for	Act (16 U.S.C. 1271-1287),	
certain free-flowing, wild, scenic	particularly section 7(b) and	
and recreational rivers designated	(c) (16 U.S.C. 1278(b) and (c))	
as components or potential		
components of the National Wild		
and Scenic Rivers System (NWSRS)		
from the effects of construction or		
development.		

1. Is your project within proximity of a NWSRS river?

✓ No

Yes, the project is in proximity of a Designated Wild and Scenic River or Study Wild and Scenic River.

Yes, the project is in proximity of a Nationwide Rivers Inventory (NRI) River.

Screen Summary

Compliance Determination

This project is not within proximity of a NWSRS river. The project is located 212,064.7 feet from the nearest Wild and Scenic River. The project is in compliance with the Wild and Scenic Rivers Act.

Supporting documentation

PR-SBF-07826 Wild and Scenic.pdf

Are formal compliance steps or mitigation required?

Yes

Environmental Justice

General requirements	Legislation	Regulation
Determine if the project creates	Executive Order 12898	
adverse environmental impacts		
upon a low-income or minority		
community. If it does, engage		
the community in meaningful		
participation about mitigating		
the impacts or move the		
project.		

HUD strongly encourages starting the Environmental Justice analysis only after all other laws and authorities, including Environmental Assessment factors if necessary, have been completed.

1. Were any adverse environmental impacts identified in any other compliance review portion of this project's total environmental review?

Yes



Based on the response, the review is in compliance with this section.

Screen Summary

Compliance Determination

No adverse environmental impacts were identified in the project's total environmental review. The project is in compliance with Executive Order 12898.

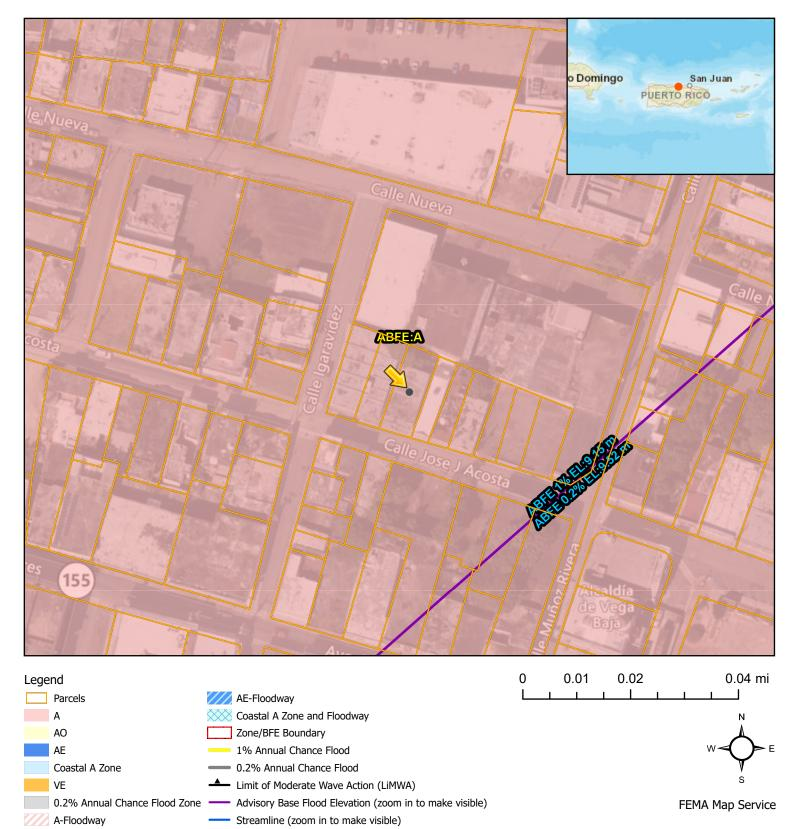
Supporting documentation

Are formal compliance steps or mitigation required?

Yes



PR-SBF-07826 ABFE



ABFE 1PCT

Minor Airport

Antojitos Floy's Calle JJ Acosta, Lote #76 Casco Urbano Vega Baja, PR 00963 18.44536004, -66.38834535

PR-SBF-07826 Airports

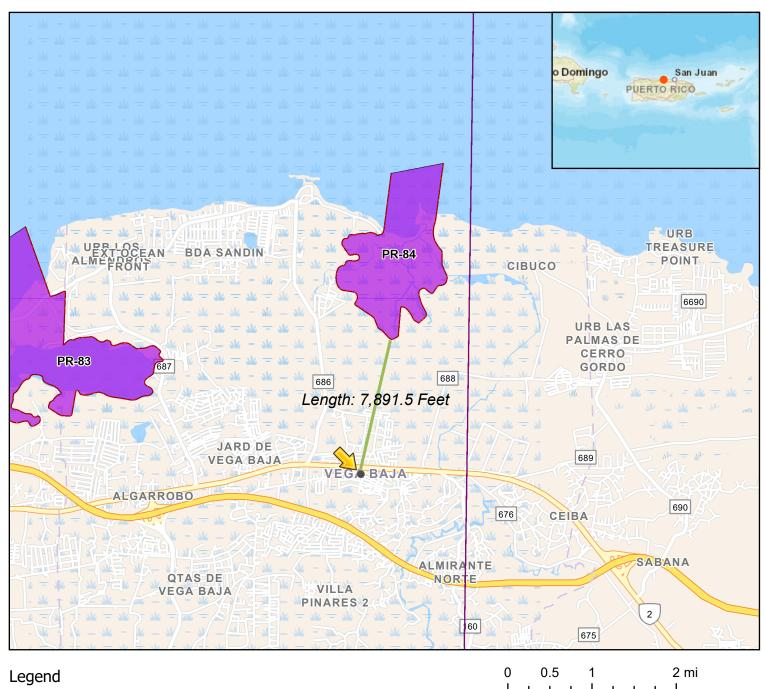


https://arcgis.horne.com/portal/apps/experiencebuilder/experience/?id=883eb165a91d411996af67b92f45a429

CBRS Buffer Zone

Antojitos Floy's Calle JJ Acosta, Lote #76 Casco Urbano Vega Baja, PR 00963 18.44536004, -66.38834535

PR-SBF-07826 CBRS



CBRS Map Panels

Otherwise Protected Area

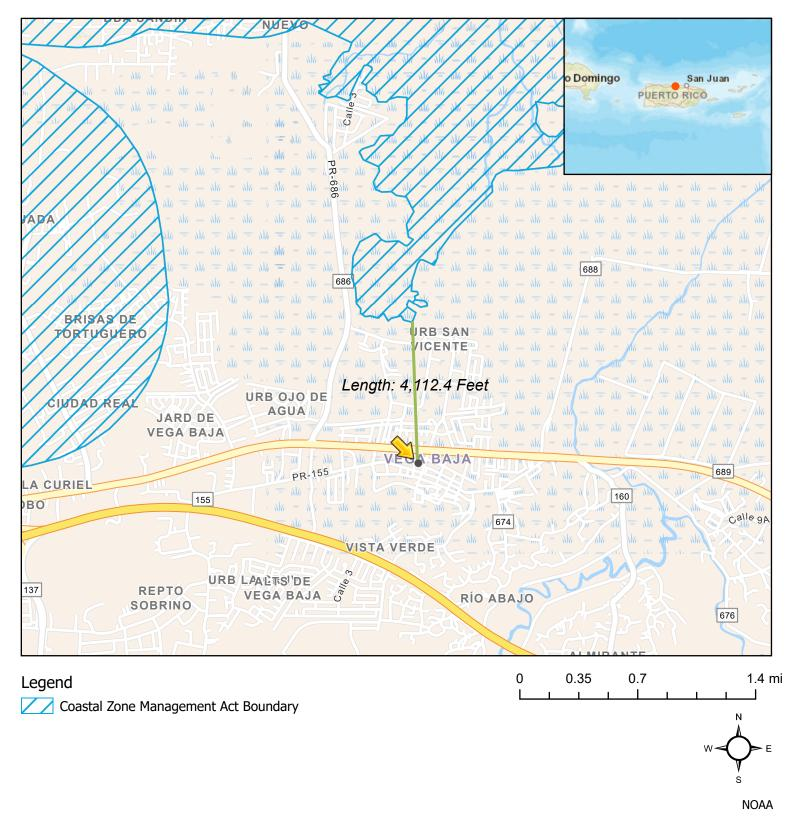
System Unit

CBRS Prohibitions

U.S. Fish and Wildlife Service

Coastal Barrier Resources Act Program

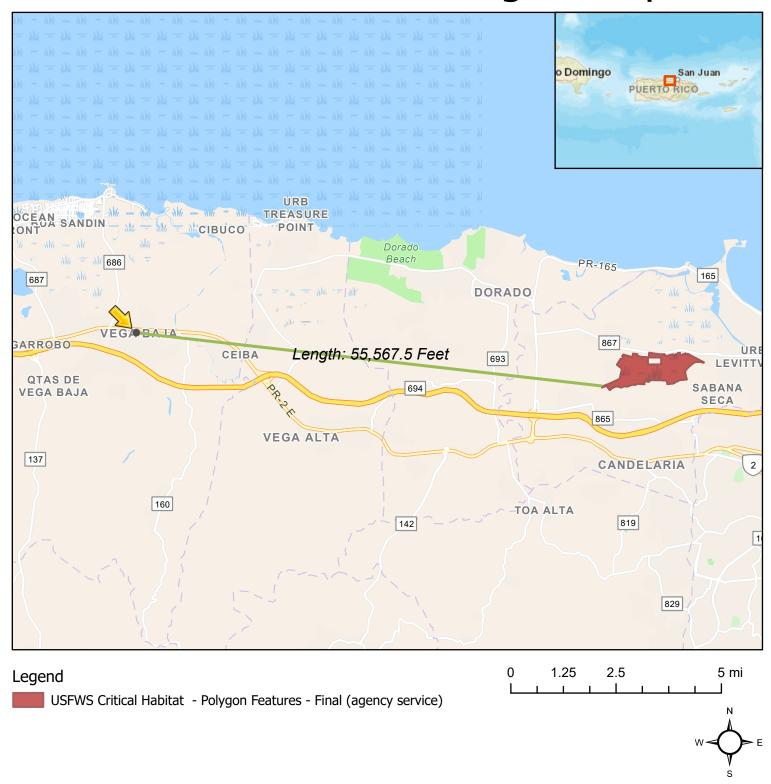
PR-SBF-07826 CZM



Coastal Zone Management Act



PR-SBF-07826 Endangered Species



Endangered Species Habitat

U.S. Fish and Wildlife Service

Antojitos Floy's Calle JJ Acosta, Lote #76 Casco Urbano Vega Baja, PR 00963

18.44536004, -66.38834535

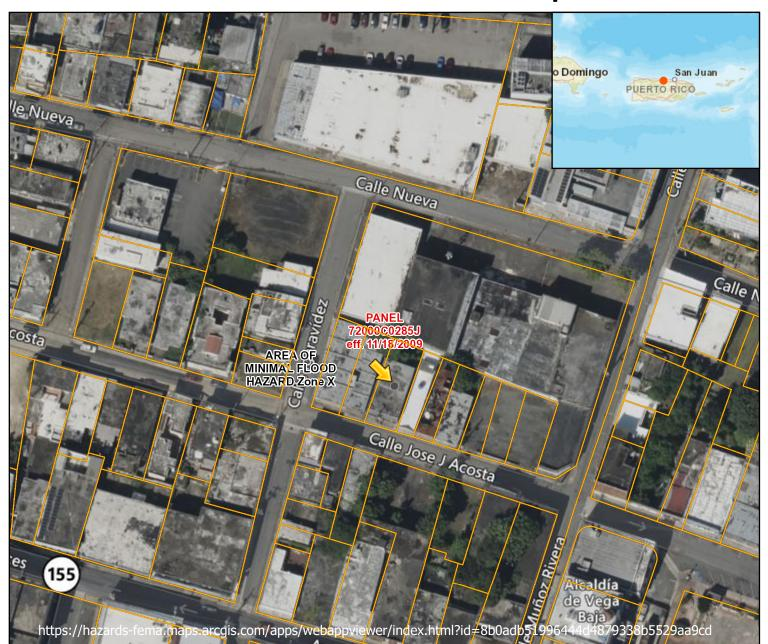
PR-SBF-07826 Farmlands





Farmland dataset

PR-SBF-07826 Flood Map





Parcels

1% Annual Chance Flood Hazard

Regulatory Floodway

Special Floodway


Area of Undetermined Flood Hazard

0.2% Annual Chance Flood Hazard

Future Conditions 1% Annual Chance Flood Hazard

Area with Reduced Risk Due to Levee

FEMA Floodzone Panels - Effective





FEMA Map Service

Flood Insurance Rate Maps

1/30/2023 10:20 AM

PR-SBF-07826 Historic

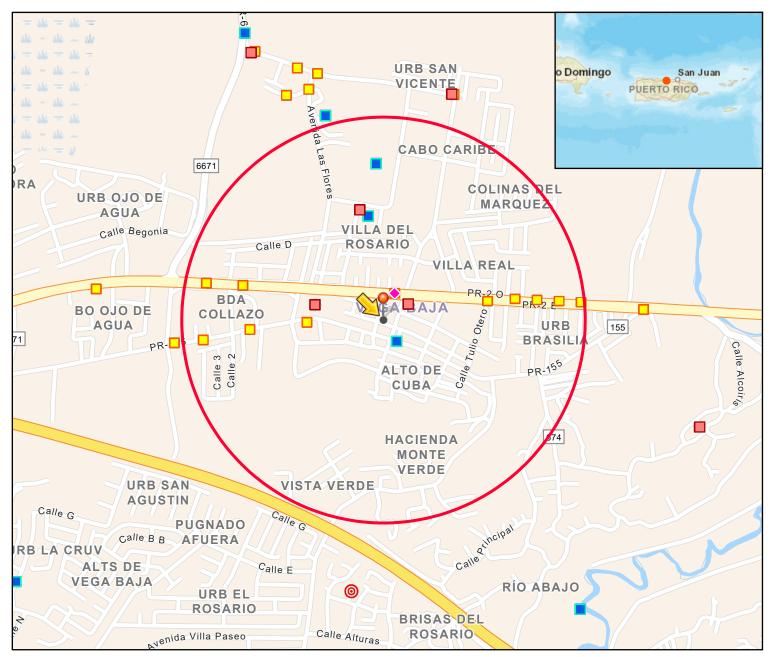


https://sigejp.pr.gov/portal/apps/webappviewer/index.html?id=b36c00df6e064b6a8f70a6593df64b7e

https://www.nps.gov/maps/full.html?mapId=7ad17cc9-b808-4ff8-a2f9-a99909164466


Local Historic Areas digitized by Horne

PR-SBF-07826 Toxics





- Toxic Substances Control Act
- Brownfields
- Hazardous waste
- Air pollution
- Water dischargers
- Toxic releases
- Superfund



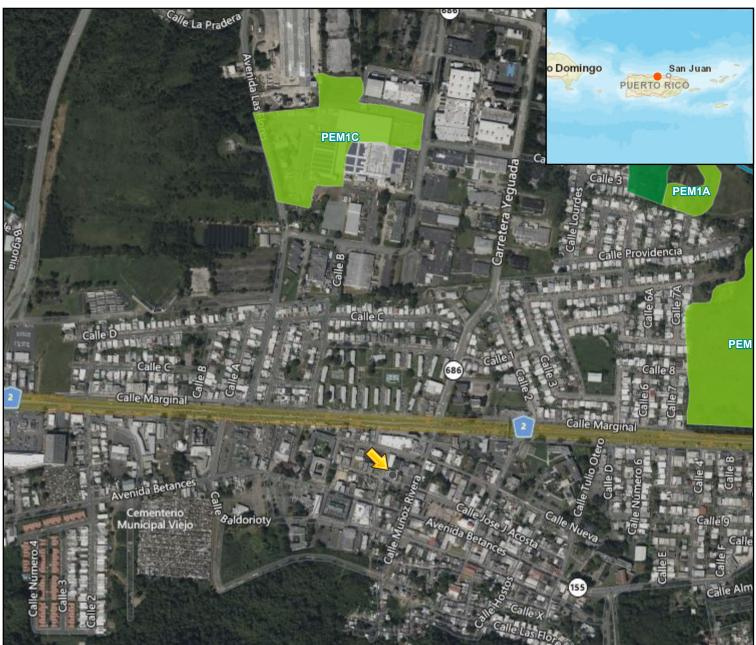
Envirofacts Facility Locations

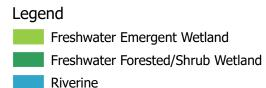
EPA

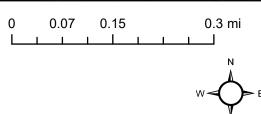
https://ejscreen.epa.gov/mapper/

1/30/2023 11:08 AM

PR-SBF-07826 Wetlands







National Wetlands Inventory

U.S. Fish and Wildlife Service

https://fwsprimary.wim.usgs.gov/wetlands/apps/wetlands-mapper/



PR-SBF-07826 Wild and Scenic 18.44536004, -66.38834535



National Wild and Scenic River System

National Park Service

CaseID	Registry_ID	PGM_SYS_ID	Name	Location	Municipio	Latitude	Longitude	Type	Report	Distance	Impact
PR-SBF-07826	110060367106	PRR040039	MUNICIPALITY OF VEGA BAJA	NATER STREET	VEGA BAJA	18.44449	-66.38778	NPDES	https://echo.epa.gov/detailed-facility-report?fid=110060367106	370.723226	2 No
PR-SBF-07826	110001661416	PR0000007214500008	60 MINUTES CLEANERS	URB.MONTE CARLO MARG. ST 127	VEGA BAJA	18.446458	-66.387869	AIR	https://echo.epa.gov/detailed-facility-report?fid=110001661416	432.817535	5 No
PR-SBF-07826	110001661416	PRN008016701	60 MINUTE CLEANER	RD 127 MARGINAL	VEGA BAJA	18.446458	-66.387869	RCRAINFO	https://echo.epa.gov/detailed-facility-report?fid=110001661416	432.817535	5 No
PR-SBF-07826	110007551853	00763PRTRCSTREE	PUERTO RICO PIGMENTS INC	ST A EXT RD 686	VEGA BAJA	18.446004	-66.387284	TRIS	https://echo.epa.gov/detailed-facility-report?fid=110007551853	436.797800	15 No
PR-SBF-07826	110000580719	PR0000007214500007	PREPA VEGA BAJA GAS TURBINE POWER BLK	RD 155 CORNER PR 22	VEGA BAJA	18.445975	-66.391282	AIR	https://echo.epa.gov/detailed-facility-report?fid=110000580719	1041.6471	6 No
PR-SBF-07826	110000580719	00693PRPVGPR2KM	PREPA-VEGA BAJA GAS TURBINES POWER PLANT	PR-2 KM 38.0	VEGA BAJA MUNICIPIO	18.445975	-66.391282	TRIS	https://echo.epa.gov/detailed-facility-report?fid=110000580719	1041.6471	6 No
PR-SBF-07826	110000580719	PRR000023515	LUMA - VEGA BAJA TECHNICAL OPERATIONS OFFICE	CARR 2 INT CALLE BALDORIOTY	VEGA BAJA	18.445975	-66.391282	RCRAINFO	https://echo.epa.gov/detailed-facility-report?fid=110000580719	1041.6471	6 No
PR-SBF-07826	110004887846	PR0000019802	DEPT OF ED - MANUEL MARTINEZ DAVILA	CARR 155 KM 64.8	VEGA BAJA	18.44526	-66.391629	RCRAINFO	https://echo.epa.gov/detailed-facility-report?fid=110004887846	1137.9130	1 No
PR-SBF-07826	110070706645	PRR05J00R	ABB INSTALLATION PRODUCTS CARIBE	RD 686 INTERIOR, CABO CARIBE INDUSTRIAL PARK, LOTS	VEGA BAJA	18.4496	-66.389		https://echo.epa.gov/detailed-facility-report?fid=110070706645	1557.21671	5 No
PR-SBF-07826	110007802850	PR0000206508	DEPT OF ED - LINO PADRON	ST 2 & CALLE TULIO OTERO	VEGA BAJA	18.446133	-66.38388	RCRAINFO	https://echo.epa.gov/detailed-facility-report?fid=110007802850	1573.02136	2 No
PR-SBF-07826	110001142969	00694THMSBCABOC	THOMAS & BETTS CARIBE INC	CABO CARIBE INDUSTRIAL PARK RD 686 KM 17 LOT 14	VEGA BAJA MUNICIPIO	18.449861	-66.389446	TRIS	https://echo.epa.gov/detailed-facility-report?fid=110001142969	1669.15158	1 No
PR-SBF-07826	110001142969	00764THMSBCABOC	ABB INSTALLATION PRODUCTS CARIBE	RD 686 CABO CARIBE IND US TRIAL PARK LOT 32-34	VEGA BAJA MUNICIPIO	18.449861	-66.389446	TRIS	https://echo.epa.gov/detailed-facility-report?fid=110001142969	1669.15158	1 No
PR-SBF-07826	110001142969	PRD091095943	THOMAS & BETTS CARIBE INC	INDUSTRIAL PARK CABO CARIBE	VEGA BAJA	18.449861	-66.389446	RCRAINFO	https://echo.epa.gov/detailed-facility-report?fid=110001142969	1669.15158	1 No
PR-SBF-07826	110001142969	PRD982537748	THOMAS & BETTS - TERMINAL	CABO CARIBE IND PARK LOT 32-34	VEGA BAJA	18.449861	-66.389446	RCRAINFO	https://echo.epa.gov/detailed-facility-report?fid=110001142969	1669.15158	1 No
PR-SBF-07826	110001142969	PRR053013	THOMAS & BETTS CARIBE, INC,	ROAD 686, CABO CARIBE INDUSTRIAL PARK,	VEGA BAJA	18.449861	-66.389446	NPDES	https://echo.epa.gov/detailed-facility-report?fid=110001142969	1669.15158	1 No
PR-SBF-07826	110007814375	PRO007000664	WESTERN AUTO	RD 2 KM 38.4	VEGA BAJA	18.446224	-66.382707	RCRAINFO	https://echo.epa.gov/detailed-facility-report?fid=110007814375	1979.19871	3 No
PR-SBF-07826	110007817675	PRR000003582	SHELL CO PR LTD - SHELL SS 1660	CARR PR 2 KM 38.4	VEGA BAJA	18.446224	-66.382707	RCRAINFO	https://echo.epa.gov/detailed-facility-report?fid=110007814375	1979.19871	3 No
PR-SBF-07826	110007817675	PRR000004358	SHELL CO PR LTD - SHELL SS 1660	CARR PR 2 KM 38.4	VEGA BAJA	18.446224	-66.382707	RCRAINFO	https://echo.epa.gov/detailed-facility-report?fid=110007814375	1979.19871	3 No
PR-SBF-07826	110009437494	PRR000003129	WALGREENS #37	15 CARR 155 PLAZA VEGA BAJA	VEGA BAJA	18.445788	-66.37713	RCRAINFO	https://echo.epa.gov/detailed-facility-report?fid=110009437494	1990.25438	9 No
PR-SBF-07826	110009437485	PR0000007214500002	PRODUCTORA DE AGREGADOS	PR 2 KM 41.2 BO. ALGARROBO	VEGA BAJA	18.446781	-66.394378	AIR	https://echo.epa.gov/detailed-facility-report?fid=110009437485	2152.91125	1 No
PR-SBF-07826	110004894188	PRR000009100	KMART #3679	PR 2 PR 155 AT KM 37.2	VEGA BAJA	18.446781			https://echo.epa.gov/detailed-facility-report?fid=110004894188	2152.91125	1 No
PR-SBF-07826	110009436985	PRO007000607	SANTANA AHMED	CARR 2 KM 39.7	VEGA BAJA	18.446781	-66.394378	RCRAINFO	https://echo.epa.gov/detailed-facility-report?fid=110009436985	2152.91125	1 No
PR-SBF-07826	110009437216	PRO007002579	CRIOLLO MUFFLERS SHOP	CARR 2 KM 39.7	VEGA BAJA	18.446781	-66.394378	RCRAINFO	https://echo.epa.gov/detailed-facility-report?fid=110009437216	2152.91125	1 No
PR-SBF-07826	110009437485	PRR000002931	PRODUCTORA DE AGREGADOS	CARR 2 KM 41.7	VEGA BAJA	18.446781	-66.394378	RCRAINFO	https://echo.epa.gov/detailed-facility-report?fid=110009437485	2152.91125	1 No
			TEXACO		VEGA BAJA	18.446178			https://echo.epa.gov/detailed-facility-report?fid=110007821875	2301.16232	
					VEGA BAJA	18.446178			https://echo.epa.gov/detailed-facility-report?fid=110007821875	2301.16232	
PR-SBF-07826	110007821875	PRO007000656	TEXACO E & V BEGA BAJA		VEGA BAJA	18.446178	-66.381761	RCRAINFO	https://echo.epa.gov/detailed-facility-report?fid=110007821875	2301.16232	
PR-SBF-07826	110071067175	PRR05J01A	EUROCARIBE PACKING COMPANY INC.	PO BOX 4435	VEGA BAJA	18.451728	-66.38866	NPDES	https://echo.epa.gov/detailed-facility-report?fid=110071067175	2315.78105	1 No
PR-SBF-07826	110007814393	PRO007000680	BEGA BAJA SHELL STATION	CARR 2 KM 38.2	VEGA BAJA	18.446135	-66.380816	RCRAINFO	https://echo.epa.gov/detailed-facility-report?fid=110007814393	2624.44403	2 No
PR-SBF-07826	110007808177	PRD980526123	SPECICALTY CHEM CORP	RD 2 KM 39.8	VEGA BAJA	18.44687	-66.39594	RCRAINFO	https://echo.epa.gov/detailed-facility-report?fid=110007808177	2687.84285	1 No
			SHELL CO PR LTD SS 2992 PUGNADO AFUERA		VEGA BAJA	18.44454			https://echo.epa.gov/detailed-facility-report?fid=110007818264	2693.52005	
			SHELL CO PR LTD PUGNADO AFUERA SS 2992		VEGA BAJA	18.44454			https://echo.epa.gov/detailed-facility-report?fid=110007818264	2693.52005	
			PR PUBLIC HOUSING ADMIN ENRIQUE CATONI	STATE RD 2 KM 38.1	VEGA BAJA	18.446084			https://echo.epa.gov/detailed-facility-report?fid=110007816435	2948.46225	
PR-SBF-07826	110071100782	PRD980512669	VEGA BAJA SOLID WASTE DISPOSAL	ROAD 674, KM 2	VEGA BAJA	18.434306	-66.389722	SEMS	https://echo.epa.gov/detailed-facility-report?fid=110071100782	4040.0185	4 No