

Environmental Review for Activity/Project that is Categorically Excluded Subject to Section 58.5 Pursuant to 24 CFR 58.35(a)

Project Information

Project Name: PR-SBF-05705

HEROS Number: 90000010323359

State / Local Identifier:

Project Location: , MAYAGUEZ, PR 00680

Additional Location Information:

The project is located at latitude 18.20275665, longitude -67.14317866 at the address given above. Tax ID Number: 233-048-209-80-704

Description of the Proposed Project [24 CFR 50.12 & 58.32; 40 CFR 1508.25]:

This project entails the award of a small business recovery grant to Clinica de Salud y Prevencion de Mayaguez, a CHIROPRACTIC OFFICES business, at 63 MENDEZ VIGO STREET W, BLDG. TORRE DE HOSTOS OFF. 1D, PUEBLO WD., Mayaguez, PR 00680. The specific scope of work for this project includes the purchase of equipment including two affixed replacement A/C units, laser machine, air drop AFT, and a Medray Quad Plus.

Level of Environment Review Determination:

Categorically Excluded per 24 CFR 58.35(a), and subject to laws and authorities at §58.5: 58.35(a)(3)(iii)

Funding Information

Grant Number	HUD Program	Program Name	
B-17-DM-72-0001	Other	CDBG-DR Puerto Rico Small Business Financing	
		Program	
B-18-DP-72-0001	Other	CDBG-DR Puerto Rico Small Business Financing	
		Program	

Estimated Total HUD Funded Amount: \$50,000.00

Estimated Total Project Cost [24 CFR 58.2 (a) (5)]: \$50,000.00

Mitigation Measures and Conditions [CFR 1505.2(c)]:

Summarized below are all mitigation measures adopted by the Responsible Entity to reduce, avoid or eliminate adverse environmental impacts and to avoid non-compliance or non-conformance with the above-listed authorities and factors. These measures/conditions must be incorporated into project contracts, development agreements and other relevant documents. The staff responsible for implementing and monitoring mitigation measures should be clearly identified in the mitigation plan.

Law, Authority, or Factor	Mitigation Measure or Condition	Comments on Completed Measures	Complete	
Flood Insurance	For loans, loan insurance or guarantees, the amount of flood insurance coverage must at least equal the outstanding principal balance of the loan or the maximum limit of coverage made available under the National Flood Insurance Program, whichever is less. For grants and other non- loan forms of financial assistance, flood insurance coverage must be continued for the life of the building irrespective of the transfer of ownership. The amount of coverage must at least equal the total project cost or the maximum coverage limit of the National Flood Insurance Program, whichever is less.	N/A		
Floodplain Management	Mitigation/minimization measures not required as the project activities are not substantial improvement and the building footprint is not being increased. Flood insurance is required.	N/A		

Determination:

	This categorically excluded activity/project converts to EXEMPT per Section 58.34(a)(12), because it does not require any mitigation for compliance with any listed statutes or authorities, nor requires any formal permit or license; Funds may be committed and drawn down after certification of this part for this (now) EXEMPT project; OR
X	This categorically excluded activity/project cannot convert to Exempt status because one or more statutes or authorities listed at Section 58.5 requires formal consultation or mitigation. Complete consultation/mitigation protocol requirements, publish NOI/RROF and obtain "Authority to Use Grant Funds" (HUD 7015.16) per Section 58.70 and 58.71 before committing or drawing down any funds; OR
	This project is not categorically excluded OR, if originally categorically excluded, is now subject to a full Environmental Assessment according to Part 58 Subpart E due to extraordinary circumstances (Section 58.35(c)).

Preparer Signature:	J. Loung		Date:	May 16, 2023	
Name / Title/ Organizatior	I: Ivelisse Lorenzo /	/ Department of Housi	ng - Pue	rto Rico	
Responsible Entity Agency	Official Signature:	J. Loung		Date: <u>May 12, 202</u>	<u>2</u> 3
Name/ Title: <u>I. Lorenzo,</u>	Permits and Enviror	<u>imental Compliance S</u>	Specialis	st	

This original, signed document and related supporting material must be retained on file by the Responsible Entity in an Environment Review Record (ERR) for the activity / project (ref: 24 CFR Part 58.38) and in accordance with recordkeeping requirements for the HUD program(s).



U.S. Department of Housing and Urban Development 451 Seventh Street, SW Washington, DC 20410 www.hud.gov espanol.hud.gov

Environmental Review for Activity/Project that is Categorically Excluded Subject to Section 58.5 Pursuant to 24 CFR 58.35(a)

Project Information

Project Name: PR-SBF-05705

HEROS Number: 900000010323359

Responsible Entity (RE): Department of Housing - Puerto Rico, P.O. Box 21365 San Juan PR, 00928

State / Local Identifier:

RE Preparer: Ivelisse Lorenzo

Certifying Officer:

Grant Recipient (if different than Responsible Entity):

Point of Contact:

Consultant (if applicable): HORNE LLP

Point of Contact: Paige Pilkinton

Project Location: , MAYAGUEZ, PR 00680

Additional Location Information:

The project is located at latitude 18.20275665, longitude -67.14317866 at the address given above. Tax ID Number: 233-048-209-80-704

Direct Comments to:

Description of the Proposed Project [24 CFR 50.12 & 58.32; 40 CFR 1508.25]:

This project entails the award of a small business recovery grant to Clinica de Salud y Prevencion de Mayaguez, a CHIROPRACTIC OFFICES business, at 63 MENDEZ VIGO STREET W, BLDG. TORRE DE HOSTOS OFF. 1D, PUEBLO WD., Mayaguez, PR 00680. The specific scope of work for this project includes the purchase of equipment including two affixed replacement A/C units, laser machine, air drop AFT, and a Medray Quad Plus.

Maps, photographs, and other documentation of project location and description:

Level of Environmental Review Determination:

Categorically Excluded per 24 CFR 58.35(a), and subject to laws and authorities at 58.5: 58.35(a)(3)(iii)

Determination:

	This categorically excluded activity/project converts to EXEMPT per Section 58.34(a)(12), because it does not require any mitigation for compliance with any listed statutes or authorities, nor requires any formal permit or license; Funds may be committed and drawn down after certification of this part for this (now) EXEMPT project; OR
~	This categorically excluded activity/project cannot convert to Exempt status because one or more statutes or authorities listed at Section 58.5 requires formal consultation or mitigation. Complete consultation/mitigation protocol requirements, publish NOI/RROF and obtain "Authority to Use Grant Funds" (HUD 7015.16) per Section 58.70 and 58.71 before committing or drawing down any funds; OR
	This project is not categorically excluded OR, if originally categorically excluded, is now subject to a full Environmental Assessment according to Part 58 Subpart E due to extraordinary circumstances (Section 58.35(c)).

Approval Documents:

7015.15 certified by Certifying Officer on:

7015.16 certified by Authorizing Officer on:

Funding Information

Grant / Project Identification Number	HUD Program	Program Name
B-17-DM-72-0001	Other	CDBG-DR Puerto Rico Small Business Financing
		Program
B-18-DP-72-0001	Other	CDBG-DR Puerto Rico Small Business Financing

ſ

	Program

Estimated Total HUD Funded, Assisted \$50,000.00 or Insured Amount:

Estimated Total Project Cost:

\$50,000.00

Compliance with 24 CFR §50.4, §58.5 and §58.6 Laws and Authorities

Compliance Factors : Statutes, Executive Orders, and Regulations listed at 24 CFR §50.4, §58.5, and §58.6	Are formal compliance steps or mitigation required?	Compliance determination (See Appendix A for source determinations)
STATUTES, EXECUTIVE ORE	DERS, AND REGULATIO	DNS LISTED AT 24 CFR §50.4 & § 58.6
Airport Hazards Clear Zones and Accident Potential Zones; 24 CFR Part 51 Subpart D	□ Yes ☑ No	The nearest airport RPZ/CZ is approximately 18,426.3 feet away. The project site is not within 15,000 feet of a military airport or 2,500 feet of a civilian airport. The project is in compliance with Airport Hazards requirements.
Coastal Barrier Resources Act Coastal Barrier Resources Act, as amended by the Coastal Barrier Improvement Act of 1990 [16 USC 3501]	□ Yes ☑ No	This project is not located in a CBRS Unit. It is 15,307.9 feet from a protected area. Therefore, this project has no potential to impact a CBRS Unit and is in compliance with the Coastal Barrier Resources Act.
Flood Insurance Flood Disaster Protection Act of 1973 and National Flood Insurance Reform Act of 1994 [42 USC 4001- 4128 and 42 USC 5154a]	☑ Yes □ No	Flood Map Number 72000C0985J, effective on 11/18/2009: The structure or insurable property is located in a FEMA-designated Special Flood Hazard Area. The community is participating in the National Flood Insurance Program. For loans, loan insurance or guarantees, the amount of flood insurance coverage must at least equal the outstanding principal balance of the loan or the maximum limit of coverage made available under the National Flood Insurance Program, whichever is less. For grants and other non-loan forms of financial assistance, flood insurance coverage must be continued for the life of the building irrespective of the transfer of ownership. The amount of

		coverage must at least equal the total			
		project cost or the maximum coverage			
		limit of the National Flood Insurance			
		Program, whichever is less. With flood			
		insurance the project is in compliance			
		with flood insurance requirements.			
STATUTES, EXECUTIVE ORDERS, AND REGULATIONS LISTED AT 24 CFR §50.4 & § 58.5					
Air Quality	□ Yes ☑ No	Based on the project description, this			
Clean Air Act, as amended,		project includes no activities that would			
particularly section 176(c) & (d); 40		require further evaluation under the			
		•			
CFR Parts 6, 51, 93		Clean Air Act. The project is in			
		compliance with the Clean Air Act.			
Coastal Zone Management Act	🗆 Yes 🗹 No	The project is located 59.6 feet from the			
Coastal Zone Management Act,		coastal zone. This project is not located			
sections 307(c) & (d)		in or does not affect a Coastal Zone as			
		defined in the state Coastal			
		Management Plan. The project is in			
		compliance with the Coastal Zone			
		Management Act.			
Contamination and Toxic	□ Yes ☑ No	Site contamination was evaluated as			
Substances		follows: None of the above. On-site or			
24 CFR 50.3(i) & 58.5(i)(2)]		nearby toxic, hazardous, or radioactive			
		substances that could affect the health			
		and safety of project occupants or			
		conflict with the intended use of the			
		property were not found. The project is			
		in compliance with contamination and			
		toxic substances requirements.			
Endangered Species Act	🗆 Yes 🗹 No	This project will have No Effect on listed			
Endangered Species Act of 1973,		species due to the nature of the			
particularly section 7; 50 CFR Part		activities involved in the project. This			
402		project is in compliance with the			
		Endangered Species Act. This project			
		clears via the project criteria 4 of the			
		USFWS Blanket Clearance Letter.			
		"Rehabilitation of existing occupied			
		single-family homes, and buildings;			
		provided that equipment storage or			
		staging areas are not located on vacant			
		property harboring a wetland and/or			
		forested vegetation and that the lighting			
		associated to the new facility is not			
		visible directly or indirectly from a			
		beach.''			
Explosive and Flammable Hazards	🗆 Yes 🗹 No	Based on the project description the			
Above-Ground Tanks)[24 CFR Part		project includes no activities that would			

05/16/2023 13:04

51 Subpart C		require further evaluation under this
		section. The project is in compliance
		with explosive and flammable hazard
		requirements.
Farmlands Protection	□ Yes ☑ No	This project does not include any
Farmland Protection Policy Act of		activities that could potentially convert
1981, particularly sections 1504(b)		agricultural land to a non-agricultural
and 1541; 7 CFR Part 658		use. The project is in compliance with
		the Farmland Protection Policy Act.
Floodplain Management	🗆 Yes 🗹 No	This project is located in a 100-year
Executive Order 11988, particularly		floodplain. The 5-Step Process is
section 2(a); 24 CFR Part 55		applicable per 55.12(a)(1-4). With the 5-
		Step Process the project will be in
		compliance with Executive Order 11988.
Historic Preservation	🗆 Yes 🗹 No	(Circa 1976) Based on the project
National Historic Preservation Act of		description the project is covered by a
1966, particularly sections 106 and		Programmatic Agreement that includes
110; 36 CFR Part 800		an applicable exemption that exempts
		this project from the requirements of
		Section 106. The project is in
		compliance with Section 106.
Noise Abatement and Control	□ Yes ☑ No	Based on the project description, this
Noise Control Act of 1972, as		project includes no activities that would
amended by the Quiet Communities		require further evaluation under HUD's
Act of 1978; 24 CFR Part 51 Subpart		noise regulation. The project is in
В		compliance with HUD's Noise
		regulation.
Sole Source Aquifers	□ Yes ☑ No	Based on the project description, the
Safe Drinking Water Act of 1974, as		project consists of activities that are
amended, particularly section		unlikely to have an adverse impact on
1424(e); 40 CFR Part 149		groundwater resources. The project is in
		compliance with Sole Source Aquifer
		requirements. According to EPA, there
		are no sole source aquifers in Puerto
		Rico.
Wetlands Protection	□ Yes ☑ No	Based on the project description this
Executive Order 11990, particularly		project includes no activities that would
sections 2 and 5		require further evaluation under this
		section. The project is in compliance
		with Executive Order 11990.
Wild and Scenic Rivers Act	□ Yes ☑ No	This project is not within proximity of a
Wild and Scenic Rivers Act of 1968,		NWSRS river. The project is located
particularly section 7(b) and (c)		470,055.1 feet from the nearest Wild
		and Scenic River. The project is in
		compliance with the Wild and Scenic
		Rivers Act.
		NIVELS ALL.

HUD HOUSING ENVIRONMENTAL STANDARDS			
ENVIRONMENTAL JUSTICE			
Environmental Justice Executive Order 12898	□ Yes ☑ No	No adverse environmental impacts were identified in the project's total environmental review. The project is in compliance with Executive Order 12898.	

Mitigation Measures and Conditions [40 CFR 1505.2(c)]:

Summarized below are all mitigation measures adopted by the Responsible Entity to reduce, avoid or eliminate adverse environmental impacts and to avoid non-compliance or non-conformance with the above-listed authorities and factors. These measures/conditions must be incorporated into project contracts, development agreements and other relevant documents. The staff responsible for implementing and monitoring mitigation measures should be clearly identified in the mitigation plan.

Law, Authority, or Factor	Mitigation Measure or Condition	Comments on Completed Measures	Mitigation Plan	Complete
Flood	For loans, loan insurance or	N/A		
Insurance	guarantees, the amount of flood			
	insurance coverage must at least			
	equal the outstanding principal			
	balance of the loan or the			
	maximum limit of coverage made			
	available under the National Flood			
	Insurance Program, whichever is			
	less. For grants and other non-loan			
	forms of financial assistance, flood			
	insurance coverage must be			
	continued for the life of the			
	building irrespective of the			
	transfer of ownership. The amount			
	of coverage must at least equal			
	the total project cost or the			
	maximum coverage limit of the			
	National Flood Insurance Program,			
	whichever is less.			
Floodplain	Mitigation/minimization measures	N/A		
Management	not required as the project			
	activities are not substantial			
	improvement and the building			
	footprint is not being increased.			
	Flood insurance is required.			

Project Mitigation Plan

Buyer must purchase flood insurance because the grant's equipment purchase exceeds \$5,000 and the site is located in a Special Flood Hazard Area.

Supporting documentation on completed measures

APPENDIX A: Related Federal Laws and Authorities

Airport Hazards

General policy	Legislation	Regulation
It is HUD's policy to apply standards to		24 CFR Part 51 Subpart D
prevent incompatible development		
around civil airports and military airfields.		

1. To ensure compatible land use development, you must determine your site's proximity to civil and military airports. Is your project within 15,000 feet of a military airport or 2,500 feet of a civilian airport?

✓ No

Based on the response, the review is in compliance with this section. Document and upload the map showing that the site is not within the applicable distances to a military or civilian airport below

Yes

Screen Summary

Compliance Determination

The nearest airport RPZ/CZ is approximately 18,426.3 feet away. The project site is not within 15,000 feet of a military airport or 2,500 feet of a civilian airport. The project is in compliance with Airport Hazards requirements.

Supporting documentation

PR-SBF-05705 Airports.pdf

Are formal compliance steps or mitigation required?

Yes

Coastal Barrier Resources

General requirements	Legislation	Regulation
HUD financial assistance may not be	Coastal Barrier Resources Act	
used for most activities in units of the	(CBRA) of 1982, as amended by	
Coastal Barrier Resources System	the Coastal Barrier Improvement	
(CBRS). See 16 USC 3504 for limitations	Act of 1990 (16 USC 3501)	
on federal expenditures affecting the		
CBRS.		

1. Is the project located in a CBRS Unit?

✓ No

Document and upload map and documentation below.

Yes

Screen Summary

Compliance Determination

This project is not located in a CBRS Unit. It is 15,307.9 feet from a protected area. Therefore, this project has no potential to impact a CBRS Unit and is in compliance with the Coastal Barrier Resources Act.

Supporting documentation

PR-SBF-05705 CBRS.pdf

Are formal compliance steps or mitigation required?

Yes

Flood Insurance

General requirements	Legislation	Regulation
Certain types of federal financial assistance may not be	Flood Disaster	24 CFR 50.4(b)(1)
used in floodplains unless the community participates	Protection Act of 1973	and 24 CFR 58.6(a)
in National Flood Insurance Program and flood	as amended (42 USC	and (b); 24 CFR
insurance is both obtained and maintained.	4001-4128)	55.1(b).

1. Does this project involve <u>financial assistance for construction, rehabilitation, or</u> <u>acquisition of a mobile home, building, or insurable personal property</u>?

No. This project does not require flood insurance or is excepted from flood insurance.

✓ Yes

2. Upload a FEMA/FIRM map showing the site here:

PR-SBF-05705 ABFE.pdf PR-SBF-05705 Flood Map.pdf

The Federal Emergency Management Agency (FEMA) designates floodplains. The FEMA Map Service Center provides this information in the form of FEMA Flood Insurance Rate Maps (FIRMs). For projects in areas not mapped by FEMA, use the best available information to determine floodplain information. Include documentation, including a discussion of why this is the best available information for the site. Provide FEMA/FIRM floodplain zone designation, panel number, and date within your documentation.

Is the structure, part of the structure, or insurable property located in a FEMAdesignated Special Flood Hazard Area?

No

✓ Yes

3. Is the community participating in the National Flood Insurance Program or has less than one year passed since FEMA notification of Special Flood Hazards?

✓ Yes, the community is participating in the National Flood Insurance Program.

Based on the response, the review is in compliance with this section.

Flood insurance under the National Flood Insurance Program must be obtained and maintained for the economic life of the project, in the amount of the total project cost or the maximum coverage limit, whichever is less.

Document and upload a copy of the flood insurance policy declaration or a paid receipt for the current annual flood insurance premium and a copy of the application for flood insurance below.

Yes, less than one year has passed since FEMA notification of Special Flood Hazards. No. The community is not participating, or its participation has been suspended.

Screen Summary

Compliance Determination

Flood Map Number 72000C0985J, effective on 11/18/2009: The structure or insurable property is located in a FEMA-designated Special Flood Hazard Area. The community is participating in the National Flood Insurance Program. For loans, loan insurance or guarantees, the amount of flood insurance coverage must at least equal the outstanding principal balance of the loan or the maximum limit of coverage made available under the National Flood Insurance Program, whichever is less. For grants and other non-loan forms of financial assistance, flood insurance coverage must at least equal the total project cost or the transfer of ownership. The amount of coverage must at least equal the total project cost or the maximum coverage limit of the National Flood Insurance Program, whichever is less. With flood insurance the project is in compliance with flood insurance requirements.

Supporting documentation

Are formal compliance steps or mitigation required?

✓ Yes

No

Air Quality

General requirements	Legislation	Regulation
The Clean Air Act is administered	Clean Air Act (42 USC 7401 et seq.)	40 CFR Parts 6, 51
by the U.S. Environmental	as amended particularly Section	and 93
Protection Agency (EPA), which	176(c) and (d) (42 USC 7506(c) and	
sets national standards on ambient	(d))	
pollutants. In addition, the Clean		
Air Act is administered by States,		
which must develop State		
Implementation Plans (SIPs) to		
regulate their state air quality.		
Projects funded by HUD must		
demonstrate that they conform to		
the appropriate SIP.		

1. Does your project include new construction or conversion of land use facilitating the development of public, commercial, or industrial facilities OR five or more dwelling units?

Yes

✓ No

Based on the response, the review is in compliance with this section.

Screen Summary

Compliance Determination

Based on the project description, this project includes no activities that would require further evaluation under the Clean Air Act. The project is in compliance with the Clean Air Act.

Supporting documentation

Are formal compliance steps or mitigation required?

- Yes
- ✓ No

Coastal Zone Management Act

General requirements	Legislation	Regulation
Federal assistance to applicant	Coastal Zone Management	15 CFR Part 930
agencies for activities affecting	Act (16 USC 1451-1464),	
any coastal use or resource is	particularly section 307(c) and	
granted only when such	(d) (16 USC 1456(c) and (d))	
activities are consistent with		
federally approved State Coastal		
Zone Management Act Plans.		

1. Is the project located in, or does it affect, a Coastal Zone as defined in your state Coastal Management Plan?

Yes

🗸 No

Based on the response, the review is in compliance with this section. Document and upload all documents used to make your determination below.

Screen Summary

Compliance Determination

The project is located 59.6 feet from the coastal zone. This project is not located in or does not affect a Coastal Zone as defined in the state Coastal Management Plan. The project is in compliance with the Coastal Zone Management Act.

Supporting documentation

PR-SBF-05705 CZM.pdf

Are formal compliance steps or mitigation required?

- Yes
- ✓ No

Contamination and Toxic Substances

General requirements	Legislation	Regulations
It is HUD policy that all properties that are being		24 CFR 58.5(i)(2)
proposed for use in HUD programs be free of		24 CFR 50.3(i)
hazardous materials, contamination, toxic		
chemicals and gases, and radioactive substances,		
where a hazard could affect the health and safety		
of the occupants or conflict with the intended		
utilization of the property.		

1. How was site contamination evaluated? Select all that apply. Document and upload documentation and reports and evaluation explanation of site contamination below.

American Society for Testing and Materials (ASTM) Phase I Environmental Site Assessment (ESA) ASTM Phase II ESA Remediation or clean-up plan ASTM Vapor Encroachment Screening

✓ None of the Above

2. Were any on-site or nearby toxic, hazardous, or radioactive substances found that could affect the health and safety of project occupants or conflict with the intended use of the property? (Were any recognized environmental conditions or RECs identified in a Phase I ESA and confirmed in a Phase II ESA?)

✓ No

Explain:

Based on ECHO reports for the facilities, there is no impact for the intended use of this project. See attached table.

Based on the response, the review is in compliance with this section.

Yes

Screen Summary

Compliance Determination

Site contamination was evaluated as follows: None of the above. On-site or nearby toxic, hazardous, or radioactive substances that could affect the health and safety of project occupants or conflict with the intended use of the property were not found. The project is in compliance with contamination and toxic substances requirements.

05/16/2023 13:04

Supporting documentation

Toxics Distance Table PR-SBF-05705.xlsx PR-SBF-05705 Toxics.pdf

Are formal compliance steps or mitigation required?

Yes

🗸 No

Endangered Species

General requirements	ESA Legislation	Regulations
Section 7 of the Endangered Species Act (ESA)	The Endangered	50 CFR Part
mandates that federal agencies ensure that	Species Act of 1973 (16	402
actions that they authorize, fund, or carry out	U.S.C. 1531 et seq.);	
shall not jeopardize the continued existence of	particularly section 7	
federally listed plants and animals or result in the	(16 USC 1536).	
adverse modification or destruction of designated		
critical habitat. Where their actions may affect		
resources protected by the ESA, agencies must		
consult with the Fish and Wildlife Service and/or		
the National Marine Fisheries Service ("FWS" and		
"NMFS" or "the Services").		

1. Does the project involve any activities that have the potential to affect specifies or habitats?

✓ No, the project will have No Effect due to the nature of the activities involved in the project.

This selection is only appropriate if none of the activities involved in the project have potential to affect species or habitats. Examples of actions without potential to affect listed species may include: purchasing existing buildings, completing interior renovations to existing buildings, and replacing exterior paint or siding on existing buildings.

Based on the response, the review is in compliance with this section.

No, the project will have No Effect based on a letter of understanding, memorandum of agreement, programmatic agreement, or checklist provided by local HUD office

Yes, the activities involved in the project have the potential to affect species and/or habitats.

Screen Summary

Compliance Determination

This project will have No Effect on listed species due to the nature of the activities involved in the project. This project is in compliance with the Endangered Species Act. This project clears via the project criteria 4 of the USFWS Blanket Clearance Letter. "Rehabilitation of existing occupied single-family homes, and buildings; provided that equipment storage or staging areas are not located on vacant property harboring a wetland and/or forested vegetation and that the lighting associated to the new facility is not visible directly or indirectly from a beach."

Supporting documentation

<u>USFWS 29Oct18 Endangered Species Blanket Letter.pdf</u> <u>PR-SBF-05705 Endangered.pdf</u>

Are formal compliance steps or mitigation required?

Yes

Explosive and Flammable Hazards

General requirements	Legislation	Regulation
General requirements	Legislation	Regulation
HUD-assisted projects must meet	N/A	24 CFR Part 51
Acceptable Separation Distance (ASD)		Subpart C
requirements to protect them from		
explosive and flammable hazards.		

1. Is the proposed HUD-assisted project itself the development of a hazardous facility (a facility that mainly stores, handles or processes flammable or combustible chemicals such as bulk fuel storage facilities and refineries)?

✓ No

Yes

2. Does this project include any of the following activities: development, construction, rehabilitation that will increase residential densities, or conversion?

✓ No

Based on the response, the review is in compliance with this section.

Yes

Screen Summary

Compliance Determination

Based on the project description the project includes no activities that would require further evaluation under this section. The project is in compliance with explosive and flammable hazard requirements.

Supporting documentation

Are formal compliance steps or mitigation required?

Yes

Farmlands Protection

General requirements	Legislation	Regulation
The Farmland Protection	Farmland Protection Policy	7 CFR Part 658
Policy Act (FPPA) discourages	Act of 1981 (7 U.S.C. 4201 et	
federal activities that would	seq.)	
convert farmland to		
nonagricultural purposes.		

1. Does your project include any activities, including new construction, acquisition of undeveloped land or conversion, that could convert agricultural land to a non-agricultural use?

Yes

✓ No

If your project includes new construction, acquisition of undeveloped land or conversion, explain how you determined that agricultural land would not be converted:

Based on the response, the review is in compliance with this section. Document and upload all documents used to make your determination below.

Screen Summary

Compliance Determination

This project does not include any activities that could potentially convert agricultural land to a non-agricultural use. The project is in compliance with the Farmland Protection Policy Act.

Supporting documentation

PR-SBF-05705 Farmlands.pdf

Are formal compliance steps or mitigation required?

Yes

Floodplain Management

General Requirements	Legislation	Regulation
Executive Order 11988,	Executive Order 11988	24 CFR 55
Floodplain Management,		
requires federal activities to		
avoid impacts to floodplains		
and to avoid direct and indirect		
support of floodplain		
development to the extent		
practicable.		

1. Do any of the following exemptions apply? Select the applicable citation? [only one selection possible]

- 55.12(c)(3) 55.12(c)(4) 55.12(c)(5) 55.12(c)(6) 55.12(c)(7) 55.12(c)(8) 55.12(c)(9) 55.12(c)(10) 55.12(c)(11)
- ✓ None of the above

2. Upload a FEMA/FIRM map showing the site here:

PR-SBF-05705 ABFE.pdf PR-SBF-05705 Flood Map.pdf

The Federal Emergency Management Agency (FEMA) designates floodplains. The FEMA Map Service Center provides this information in the form of FEMA Flood Insurance Rate Maps (FIRMs). For projects in areas not mapped by FEMA, use **the best available information** to determine floodplain information. Include documentation, including a discussion of why this is the best available information for the site.

Does your project occur in a floodplain?

No

✓ Yes

Select the applicable floodplain using the FEMA map or the best available information:

Floodway

Coastal High Hazard Area (V Zone)

✓ 100-year floodplain (A Zone)

500-year floodplain (B Zone or shaded X Zone)

8-Step Process

Does the 8-Step Process apply? Select one of the following options:

8-Step Process applies

 ✓ 5-Step Process is applicable per 55.12(a)(1-4). Provide documentation of 5-Step Process.

Document and upload the completed 5-Step Process below. Select the applicable citation: [only one can be selected]

- 55.12(a)(1)
- 55.12(a)(2)
- 55.12(a)(3)
- ✓ 55.12(a)(4)

8-Step Process is inapplicable per 55.12(b)(1-5).

Mitigation

For the project to be brought into compliance with this section, all adverse impacts must be mitigated. Explain in detail the exact measures that must be implemented to mitigate for the impact or effect, including the timeline for implementation. This information will be automatically included in the Mitigation summary for the environmental review. If negative effects cannot be mitigated, cancel the project using the button at the bottom of this screen. Mitigation/minimization measures not required as the project activities are not substantial improvement and the building footprint is not being increased. Flood insurance is required. Which of the following mitigation/minimization measures have been identified for this project in the 8-Step or 5-Step Process? Select all that apply.

Permeable surfaces

Natural landscape enhancements that maintain or restore natural hydrology

Planting or restoring native plant species

Bioswales

Evapotranspiration

Stormwater capture and reuse

Green or vegetative roofs with drainage provisions

Natural Resources Conservation Service conservation easements or similar easements Floodproofing of structures

Elevating structures including freeboarding above the required base flood elevations

✓ Other

Screen Summary Compliance Determination

This project is located in a 100-year floodplain. The 5-Step Process is applicable per 55.12(a)(1-4). With the 5-Step Process the project will be in compliance with Executive Order 11988.

Supporting documentation

PR-SBF-05705 Flood 5-Step Process.docx

Are formal compliance steps or mitigation required?

Yes

Historic Preservation

General requirements	Legislation	Regulation
Regulations under	Section 106 of the	36 CFR 800 "Protection of Historic
Section 106 of the	National Historic	Properties"
National Historic	Preservation Act	https://www.govinfo.gov/content/pkg/CFR
Preservation Act	(16 U.S.C. 470f)	-2012-title36-vol3/pdf/CFR-2012-title36-
(NHPA) require a		vol3-part800.pdf
consultative process		
to identify historic		
properties, assess		
project impacts on		
them, and avoid,		
minimize, or mitigate		
adverse effects		

Threshold

Is Section 106 review required for your project?

No, because the project consists solely of activities listed as exempt in a Programmatic Agreement (PA). (See the PA Database to find applicable PAs.)
No, because the project consists solely of activities included in a No Potential to Cause Effects memo or other determination [36 CFR 800.3(a)(1)].
Yes, because the project includes activities with potential to cause effects (direct or indirect).

Threshold (a). Either upload the PA below or provide a link to it here:

https://www.hudexchange.info/sites/onecpd/assets/File/PR-FEMA-Prototype-2019-PA-Section-106.pdf

Upload exemption(s) below or copy and paste all applicable text here:

Architecture- Appendix B, Tier II, Allowance B.3.a: II. Second Tier Allowances B. BUILDINGS AND STRUCTURES 3. Utilities and Mechanical, Electrical, and Security Systems a. In-kind repair or replacement, or limited upgrading of interior or exterior utility systems, including mechanical (e.g., heating, ventilation, air conditioning), electrical, and plumbing systems (water tanks, freshwater and drainage). This allowance does not provide for the installation of new exposed ductwork.

Based on the response, the review is in compliance with this section.

Screen Summary

Compliance Determination

(Circa 1976) Based on the project description the project is covered by a Programmatic

05/16/2023 13:04

Agreement that includes an applicable exemption that exempts this project from the requirements of Section 106. The project is in compliance with Section 106.

Supporting documentation

PR-SBF-05705 Historics.pdf

Are formal compliance steps or mitigation required?

Yes

Noise Abatement and Control

General requirements	Legislation	Regulation
HUD's noise regulations protect	Noise Control Act of 1972	Title 24 CFR 51
residential properties from		Subpart B
excessive noise exposure. HUD	General Services Administration	
encourages mitigation as	Federal Management Circular 75-	
appropriate.	2: "Compatible Land Uses at	
	Federal Airfields"	

1. What activities does your project involve? Check all that apply:

New construction for residential use

Rehabilitation of an existing residential property

A research demonstration project which does not result in new construction or reconstruction

An interstate land sales registration

Any timely emergency assistance under disaster assistance provision or appropriations which are provided to save lives, protect property, protect public health and safety, remove debris and wreckage, or assistance that has the effect of restoring facilities substantially as they existed prior to the disaster

✓ None of the above

Screen Summary

Compliance Determination

Based on the project description, this project includes no activities that would require further evaluation under HUD's noise regulation. The project is in compliance with HUD's Noise regulation.

Supporting documentation

Are formal compliance steps or mitigation required?

- Yes
- ✓ No

05/16/2023 13:04

Sole Source Aquifers

General requirements	Legislation	Regulation
The Safe Drinking Water Act of 1974	Safe Drinking Water Act	40 CFR Part 149
protects drinking water systems	of 1974 (42 U.S.C. 201,	
which are the sole or principal	300f et seq., and 21	
drinking water source for an area and	U.S.C. 349)	
which, if contaminated, would create		
a significant hazard to public health.		

1. Does the project consist solely of acquisition, leasing, or rehabilitation of an existing building(s)?

✓ Yes

Based on the response, the review is in compliance with this section.

No

Screen Summary

Compliance Determination

Based on the project description, the project consists of activities that are unlikely to have an adverse impact on groundwater resources. The project is in compliance with Sole Source Aquifer requirements. According to EPA, there are no sole source aquifers in Puerto Rico.

Supporting documentation

Are formal compliance steps or mitigation required?

Yes

Wetlands Protection

General requirements	Legislation	Regulation
Executive Order 11990 discourages direct or	Executive Order	24 CFR 55.20 can be
indirect support of new construction impacting	11990	used for general
wetlands wherever there is a practicable		guidance regarding
alternative. The Fish and Wildlife Service's		the 8 Step Process.
National Wetlands Inventory can be used as a		
primary screening tool, but observed or known		
wetlands not indicated on NWI maps must also		
be processed Off-site impacts that result in		
draining, impounding, or destroying wetlands		
must also be processed.		

1. Does this project involve new construction as defined in Executive Order 11990, expansion of a building's footprint, or ground disturbance? The term "new construction" shall include draining, dredging, channelizing, filling, diking, impounding, and related activities and any structures or facilities begun or authorized after the effective date of the Order

✓ No

Based on the response, the review is in compliance with this section.

Yes

Screen Summary

Compliance Determination

Based on the project description this project includes no activities that would require further evaluation under this section. The project is in compliance with Executive Order 11990.

Supporting documentation

PR-SBF-05705 Wetlands.pdf

Are formal compliance steps or mitigation required?

Yes

Wild and Scenic Rivers Act

General requirements	Legislation	Regulation
The Wild and Scenic Rivers Act	The Wild and Scenic Rivers	36 CFR Part 297
provides federal protection for	Act (16 U.S.C. 1271-1287),	
certain free-flowing, wild, scenic	particularly section 7(b) and	
and recreational rivers designated	(c) (16 U.S.C. 1278(b) and (c))	
as components or potential		
components of the National Wild		
and Scenic Rivers System (NWSRS)		
from the effects of construction or		
development.		

1. Is your project within proximity of a NWSRS river?

✓ No

Yes, the project is in proximity of a Designated Wild and Scenic River or Study Wild and Scenic River.

Yes, the project is in proximity of a Nationwide Rivers Inventory (NRI) River.

Screen Summary

Compliance Determination

This project is not within proximity of a NWSRS river. The project is located 470,055.1 feet from the nearest Wild and Scenic River. The project is in compliance with the Wild and Scenic Rivers Act.

Supporting documentation

PR-SBF-05705 W S Rivers.pdf

Are formal compliance steps or mitigation required?

Yes

Environmental Justice

General requirements	Legislation	Regulation
Determine if the project creates	Executive Order 12898	
adverse environmental impacts		
upon a low-income or minority		
community. If it does, engage		
the community in meaningful		
participation about mitigating		
the impacts or move the		
project.		

HUD strongly encourages starting the Environmental Justice analysis only after all other laws and authorities, including Environmental Assessment factors if necessary, have been completed.

1. Were any adverse environmental impacts identified in any other compliance review portion of this project's total environmental review?

- Yes
- ✓ No

Based on the response, the review is in compliance with this section.

Screen Summary

Compliance Determination

No adverse environmental impacts were identified in the project's total environmental review. The project is in compliance with Executive Order 12898.

Supporting documentation

Are formal compliance steps or mitigation required?

Yes

EXECUTIVE ORDER 11988 – FLOODPLAIN MANAGEMENT FIVE-STEP PROCESS AS PROVIDED BY 24 CFR §55.20 U.S. DEPARTMENT OF HOUSING AND URBAN DEVELOPMENT COMMUNITY DEVELOPMENT BLOCK GRANT – DISASTER RELIEF (CDBG-DR) PROGRAM

Puerto Rico Department of Housing (PRDOH) Small Business Financing (SBF) Program Project No. PR-SBF-05705 Clinica de Salud y Prevencion de Mayaguez

Step 1: Determine whether the action is located in a 100-year floodplain (or a 500-year floodplain for critical actions).

The proposed project is intended to renovate the building as part of the Economic Development portion of the CDBG-DR grant. The renovation is intended to install two affixed replacement A/C units for the Small Business. The project is located at 63 MENDEZ VIGO STREET W, BLDG. TORRE DE HOSTOS OFF. 1D, Mayaguez, PR 00680. The Tax Parcel ID of the site is 233-048-209-80-704. The Latitude is 18.20275665 and the Longitude -67.14317866. The project is located partially within the 100-year floodplain. The property is shown as being partially within Zone A on the Advisory Base Flood Elevation (ABFE) Map.

Executive Order (EO) 11988 within HUD Regulations 24 CFR Part 55 details floodplain management. The purpose of EO 11988 is "to avoid to the extent possible the long- and short-term adverse impacts associated with the occupancy and modification of floodplains and to avoid direct or indirect support of floodplain development wherever there is a practicable alternative." The project is located within the 100-year floodplain and for this reason, EO 11988 applies. The subject unit occupies 1,763 square feet of the floodplain. An evaluation of direct and indirect impacts associated with construction, occupancy, and modification of the floodplain is required.

The project is a renovation of a non-residential structure. The renovation is not considered substantial improvement in accordance with 24 CFR 55.2 nor is the footprint increased; therefore, per 24 CFR 55.12(a)(4), public notification of the proposed activity (Step 2), identification and evaluation of practicable alternatives (Step 3) and the determination of no practicable alternative and publication of a final notice (Step 7) do not need to be conducted.

Step 2: Notify the public for early review of the proposal and involve the affected and interested public in the decision-making process.

The project is a renovation of a non-residential building. The building renovation is not considered substantial improvement and the building footprint is not being increased; therefore, per 24 CFR 55.12(a)(4), public notification of the proposed activity (Step 2 of the 8-Step Process) does not need to be conducted.

Step 3: Identify and evaluate practicable alternatives to locating in the base floodplain.

The project is a renovation of a non-residential building. The structure is not undergoing substantial improvement nor is the footprint increasing, therefore, per 24 CFR 55.12(a)(4), identification and evaluation of practicable alternatives to the proposed activity (Step 3 of the 8-Step Process) does not need to be conducted.

Step 4: Identify Potential Direct and Indirect Impacts of Associated with Floodplain Development.

The HUD-funded SBF program is intended to provide economic stimulus to Small Businesses for economic development. HUD's regulations limit what actions can be considered under the SBF program, including prohibition of any construction in the floodway. Descriptions of the potential impacts from the proposed action is below:

• Option A (Proposed Action) – This option would involve renovation of the non-residential building. The building is not undergoing substantial improvement and the footprint is not being increased; therefore, elevation is not required. The proposal does include a minor renovation of affixing Two replacement A/C units with no ground disturbance.

Step 5: Where practicable, design or modify the proposed action to minimize the potential adverse impacts to lives, property, and natural values within the floodplain and to restore, and preserve the values of the floodplain.

The PRDOH and the Puerto Rico Permits Management Office requires elevation or flood proofing of all "substantially damaged or improved" structures in the floodplain. When followed, these regulations will reduce the threat of flooding damage to properties located in the floodplain and reduce the impact of development on the floodplain. Applicants are required to adhere to the most recent floodplain elevation levels when considering reconstruction of their "substantially damaged or improved" property. It is noted; however, that because the property is not to be substantially improved and the footprint of the structure is not increased, floodplain management options are not required.

Step 6: Reevaluate the Proposed Action.

Option A would involve renovation of the non-residential building. This option would not adversely impact the floodplain and would help the small business benefit as part of the economic recovery needed because of Hurricanes Irma and Maria. This meets the program goals of revitalizing and supporting the economic development and recovery of Puerto Rico.

Step 7: Determination of No Practicable Alternative.

The project is a renovation of a non-residential structure. The structure is not undergoing substantial improvement nor is the footprint of the structure expanding; therefore, per 24 CFR 55.12(a)(4), the determination of no practicable alternative and publication of a final notice (Step 7 of the 8-Step Process) does not need to be conducted.

Step 8: Implement the Proposed Action

Step eight is implementation of the proposed action. The PRDOH will ensure that all measures prescribed in the steps above will be followed, as required.



United States Department of the Interior

PISH & WILDLIPE SERVICE

FISH AND WILDLIFE SERVICE Caribbean Ecological Services Field Office P.O. Box 491 Boqueron, PR 00622

JAN 1 4 2013

In Reply Refer To: FWS/R4/CESFO/BKT/HUD

Mr. Efrain Maldonado Field Office Director U.S. Department of Housing and Urban Development 235 Federico Costa Street, Suite 200 San Juan, Puerto Rico 00918

> Re: Blanket Clearance Letter for Federally sponsored projects, Housing and Urban Development

Dear Mr. Maldonado:

The U.S. Fish and Wildlife Service (USFWS) is one of two lead Federal Agencies responsible for the protection and conservation of Federal Trust Resources, including threatened or endangered species listed under the Endangered Species Act of 1973 (16 U.S.C. 1531 et seq.) (ESA). In the U.S. Caribbean, the USFWS has jurisdiction over terrestrial plants and animals, the Antillean manatee and sea turtles when nesting. The National Marine Fisheries Service has jurisdiction over marine species, except for the manatee. The ESA directs all Federal agencies to participate in conserving these species. Specially, section 7 of the ESA requires Federal agencies to consult with the USFWS to ensure that actions they fund authorize, permit, or otherwise carry out will not jeopardize the continued existence of any listed species or adversely modify designated critical habitat. The USFWS issued regulations in 1986 detailing the consultation process. As part of this consultation process, the USFWS review development projects to assist Federal agencies on the compliance of the ESA.

The U.S. Department of Housing and Urban Development (HUD) typically allocate grant funds for rural and urban development projects. Obligations under the ESA, as well as the National Environmental Policy Act (NEPA), require HUD to perform consultation and an environmental impact review prior to the project's authorization. Primarily, these projects involve repair or reconstruction of existing facilities associated with developed land.

In order to expedite the consultation process, the Caribbean Ecological Services Field Office has developed this Blanket Clearance Letter (BCL) to cover for activities and projects that typically result in no adverse effects to federally-listed species under our jurisdiction. If projects comply with the project criteria discussed below, no further consultation with the USFWS is needed.

Project Criteria

- 1. Street resurfacing.
- 2. Construction of gutters and sidewalks along existing roads.
- Reconstruction or emergency repairs of existing buildings, facilities and homes.
- 4. Rehabilitation of existing occupied single family homes, and buildings; provided that equipment storage or staging areas are not located on vacant property harboring a wetland and/or forested vegetation and that the lighting associated to the new facilities is not visible directly or indirectly from a beach.
- 5. Demolition of dilapidated single family homes or buildings; provided that the demolition debris is disposed in certified receiving facilities; equipment storage or staging areas are not located on vacant property harboring a wetland and/or forested vegetation.
- 6. Rebuilding of demolished single family homes or buildings, provided that the new construction is within the existing footprint of the previous structure and/or within pre-existing grassed or paved areas, and that the lighting associated to the new facilities are not visible directly or indirectly from a beach.
- 7. Activities within existing Right of Ways (ROWs) of roads, bridges and highways, when limited to actions that do not involve cutting native vegetation or mayor earth moving; and are not located within, or adjacent to, drainages, wetlands, or aquatic systems. These activities include the installation of potable water and sanitary pipelines.
- 8. Improvements to existing recreational facilities, including the installation of roofs to existing basketball courts, provided that the lighting associated to the facilities are not visible directly or indirectly from the beach.
- 9. Construction of electric underground systems in existing towns and communities, provided that the property is not a wetland area and the lighting associated to the facilities are not visible directly or indirectly from the beach.
- 10. Construction of facilities on vacant properties covered with grasses in urban areas, provided that the lighting associated to the facilities are not visible directly or indirectly from the beach.
- 11. Construction of houses, buildings or acquiring lands in urban areas covered by grass for relocation of low income families and/or facilities that have been affected by weather conditions.

Determination:

Based on the nature of the projects described above and habitat characteristics described on project criteria, we have determined that the actions and type of projects described above may be conducted within this BCL without adversely affecting federally-listed species under our jurisdiction. Thus, consultation under Section 7 of the Endangered Species Act is not required.

In all situations, HUD, and the municipalities are expected to implement Best Management Practices, where applicable, to ensure that impacts from erosion and stream sedimentation are appropriately minimized.

The Service encourages your agency to enhance the conservation of our trust resources (i.e.; listed species, wetlands, aquatic habitats, migratory birds and marine mammals). We therefore, provide the following recommendations that have proven to help in this way.

Water Crossing Structures:

- Use of bottomless culverts or single span bridges instead of traditional box or RCP culverts or any other water crossing structure that impacts the stream bottom, particularly in streams which support native fish. The use of bottomless culverts or a short span bridge would provide a more stable crossing and would not alter the stream habitat. However, if bottomless structures or bridges are not feasible due to cost or engineering constraints, we recommend the following criteria be used to maintain good habitat in the streams:
 - a. The stream should not be widened to fit the bridge since this can lead to sedimentation during low flows and possible bank erosion during high flows. Rather, the bridge should be designed to fit the stream channel at the point of crossing. Culverts should be sized to carry natural bank full flow. Additional flow can be capture by culverts placed at a higher elevation so as not to impact bank full flows.
 - b. Bridge abutments, wing walls or any other structures should not intrude into the active stream channel.
 - c. All culvert footings must be countersunk into the stream channel at both the invert and outlet ends at a minimum of 10% of the culvert height. This will align the water crossing structure with the slope of the stream.
 - d. Waterways must not be blocked as to impede the free movement of water and fish. Materials moved during construction, such as grubbing, earth fills, and earth cut materials must not be piled where they can fall back into the stream and block the drainage courses.
 - e. Appropriate erosion and/or sedimentation controls measures are to be undertaken to protect water quality until riverbanks are re-vegetated. It has been our experience that appropriate erosion and/or sedimentation control measures are not implemented properly by project contractors. In order to function properly, silt fences need to be buried 6" (proper depth is marked by a line on the silt fence) and supported at regular intervals by wood stakes. For that reason we are recommending that

the enclosed drawing of proper silt fence installation is included in all final project construction plans.

f. Upon completion of a water crossing construction, any temporary fill, must be removed from the construction area and disposed in a landfill.

Limitations:

Actions that do not meet the above project criteria, such as actions requiring placement of fill, disturbance, or modification to land outside of an existing access road or ROW; actions that occur on vacant property harboring a wetland and/or forest vegetation; actions requiring excavation, clearing of native vegetation, or alteration of storm water drainage patterns; or actions that require lighting which can be directly or indirectly seen from a beach, must be individually coordinated through the Caribbean Ecological Services Field Office and will be evaluated on a case by case basis.

The Service reserves the right to revoke or modify this BCL if:

- 1. New information reveals that the categories of work covered in this BCL may affect listed or designated critical habitat in a manner, or to an extent, not previously considered.
- 2. The categories of work included in this BCL are subsequently modified to include activities not considered in this review.
- 3. New species are listed or critical habitat designated that may be affected.

It is our mission to work with others, to conserve, protect and enhance fish wildlife and plants and their habitats for the continuing benefit of our people.

To obtain additional information on threatened and endangered species, you may visit our website <u>http://www.fws.gov/caribbean/ES</u> where you will also find the Map of the Species by Municipality and the Map of Critical Habitat. The USFWS has also developed a web based tool called IPac. Please visit <u>http://www.ecos.fws.gov/ipac</u> and familiarize yourself with the features we offer. We encourage you to begin your project planning process by requesting an **Official Species List** for your individual project that will include all species that may occur in the vicinity of the action area and includes a map of the action area. The site will also identify designated critical habitat, or other natural resources of concern that may be affected by your proposed project. At this time, best management practices or conservation measures are not available at the site but we expect the site to continue growing in its offering.

These maps provide information on the species/habitat relations within a municipality and could provide the applicants an insight if the proposed action is covered under this BCL or may affect a species, thus requiring individual review. If you have any additional question regarding this BCL, please do not hesitate to contact Marelisa Rivera, Deputy Field Supervisor, at 787-851-7297 extension 206.

Sincerely yours,

Edwin E. Muñiz Field Supervisor

Enclosures (Fact Sheets)

cc: OCAM, San Juan Office of Federal Funds, 78 Municipalities of Puerto Rico AAA PRFAA DNER **US Fish and Wildlife Service**



Ecological Services in the Caribbean

Caribbean Field Office

Project evaluation



Our mission is to conserve, protect and enhance fish and wildlife and their habitats through consultation, cooperation and communication for the continuing benefit of the American people.

Legal authorities:

- Endangered Species Act (ESA)
- Fish and Wildlife Coordination Act
- Migratory Bird Treaty Act
- Coastal Barriers Act

Roles and Responsibilities:

- Provide technical assistance to Federal and Commonwealth agencies to minimize possible impacts of land and water projects to our trust resources
 - *Wetlands and other aquatic habitats
 - *Endangered Species and their habitats
 - *Migratory Birds
 - *Critical Wildlife Areas
 - *Coastal Barriers
- Assist with ESA Section 7 compliance through informal and formal consultation processes

How do we assist others?

- Determine presence / absence of wetland resources, threatened and endangered species habitat, coastal barriers, important wildlife areas within the action area
- Evaluate possible direct, indirect and cumulative impacts
- Provide conservation recommendations to avoid, minimize and/or mitigate impacts
- General recommendations for habitat enhancement

Minimum requirements for the evaluation of projects:

- An 8.5 by 11 inch copy of the specific site location on a USGS topographic map (1:20,000) marked with an arrow (→)
- Project description
- Aerial photo of the project site
- Latitude and Longitude (degrees, minutes and seconds or decimal degrees)
- Environmental Documents (EA and EIS)
- Specific studies (by qualified personnel)



For more information: US Fish and Wildlife Service Caribbean Field Office Raod 301, Km. 5.1 Bo. Corozo Boquerón, PR 00622 <u>http://www.fws.gov</u> http://www.fws.gov/caribbean/es



Endangered Species Lists Using Web-based Tools

The U.S. Fish and Wildlife Service's Caribbean Ecological Services Field Office (CESFO) provides technical assistance to private individuals and organizations, as well as Federal, state, and local agencies pursuant to the Endangered Species Act of 1973 (ESA) (87 Stat. 884, as amended; 16 U.S.C. 1531 et seq.). To assist project sponsors or applicants with the process of determining whether a Federally-listed species and/or "critical habitat" may occur within their proposed project area, we have developed Web-based tools. These tools were developed primarily to assist Federal agencies that are consulting with us under Section 7(a)(2) of the Endangered Species Act (ESA) (87 Stat. 884, as amended; 16 U.S.C. 1531 et seq.).

IPaC. The US Fish& Wildlife Service (USFWS) has a tool named IPaC. IPaC stands for Information, Planning, and Conservation. This system is designed for easy, public access to the natural resources information for which the USFWS has trust or regulatory responsibility. Examples include Threatened and Endangered species, migratory birds, National Refuge lands, Coastal Barrier Resource Units, and the management of invasive species. One of the primary goals of the IPaC system is to provide information in a manner that assists individuals in planning their activities within the context of natural resource conservation. The IPaC system also assists people through the various regulatory consultation, permitting and approval processes administered by the USFWS, helping achieve more effective and efficient results for both the project proponents and natural resources. Through IPaC, you can get a preliminary USFWS species list in addition to links to species life history information, the USFWS Migratory Bird program, and more. You can access **IPaC** at: http://ecos.fws.gov/ipac

CESFO List of Threatened & Endangered Species and Critical Habitat Designations: CESFO has developed another tool (Species Map) that can be used as a quick reference to find out where the Federally-listed species



are known to occur, as well as those likely to occur, in any given municipality in Puerto Rico and island in the U.S. Virgin islands. It identifies general areas where the species may be located. However, it does not represent the absolute distribution of the species and does not constitute a recommendation or comment issued by our agency in reference to a proposed project. This list represents the best available information regarding known or líkely occurrences of Federally-listed species and is subject to change as new information becomes available. You can access this database at http://www.fws.gov/caribbean/es/PDF/Map/pdf



Be aware that Section 9 of the ESA prohibits unauthorized taking of listed species and applies to Federal and non-Federal activities. Under the Act, it is illegal for any person subject to the jurisdiction of the United States to take (includes harass, harm, pursue, hunt, shoot, wound, kill, trap, capture, or collect; or to attempt any of these), import or export, ship in interstate or foreign commerce in the course of commercial activity, or sell or offer for sale in interstate or foreign commerce any endangered fish or wildlife species and most threatened fish and wildlife species. It is also illegal to possess, sell, deliver, carry, transport, or ship any such wildlife that has been taken illegally. "Harm" includes any act which actually kills or injures fish or wildlife, and case law has clarified that such acts may include significant habitat modification or degradation that significantly impairs

essential behavioral patterns of fish or wildlife. For projects not authorized, funded, or carried out by a Federal agency, consultation with the Service pursuant to Section 7(a)(2) of the ESA is not required. However, no person is authorized to "take¹" any listed species without appropriate authorizations from the Service. Therefore, we provide technical assistance to individuals and agencies to assist with project planning to avoid the potential for "take," or when appropriate, to provide assistance with their application for an incidental take permit pursuant to Section 10(a)(1)(B) of the ESA.

If the project is within the distribution of the species, additional information may be needed to determine the presence of habitat. In some cases, specialized surveys may be needed to determine the presence or absence of the species in a particular area.

For additional information on fish and wildlife resources or State-listed species, we suggest contacting the Puerto Rico Department of Natural and Environmental Resources and the U.S. Virgin Islands Department of Planning and Natural Resources.

For further assistance, please feel free to contact us at (787) 851-7297 or visit our Web page at <u>www.fws.gov/caribbean/es</u> if you need further assistance.

For further information visit our national websites at: <u>http://www.fws.gov</u> <u>http://ecos.fws.gov</u>

P. O. Box 491 * Boquerón. PR 00622 * Tel: 787-851-7297 * Fax: 787-851-7440



U.S. Fish & Wildlife Service

Consultations with Federal Agencies

Section 7 of the Endangered Species Act

The purposes of the Endangered Species Act are to provide a means for conserving the ecosystems upon which endangered and threatened species depend and a program for the conservation of such species. The ESA directs all Federal agencies to participate in conserving these species. Specifically, section 7 (a)(1) of the ESA charges Federal agencies to aid in the conservation of listed species, and section 7(a)(2)requires the agencies to ensure that their activities are not likely to jeopardize the continued existence of listed species or adversely modify designated critical habitats.

How does the consultation process support the recovery of species and their ecosystems?

The Endangered Species Program of the U.S. Fish and Wildlife Service uses section 7 tools in partnership with other Service programs and other Federal agencies to collaboratively solve conservation challenges, as well as create opportunities, using section 7 consultations, to recover the ecosystems of listed species. Consultations also provide ways to implement recovery tasks by addressing threats to listed species that may result from Federal agency programs and activities.

What is the consultation process that occurs under section 7(a)(2)?

The provision under section 7 that is most often associated with the Service and other Federal agencies is section 7(a)(2). It requires Federal agencies to consult with the Service to ensure that actions they fund, authorize, permit, or otherwise carry out will not jeopardize the continued existence of any listed species or adversely modify designated critical habitats. The



In response to requests for consultations from the U.S. Coast Guard with regard to manatees and sea turtles, the South Florida Office of the U.S. Fish and Wildlife Service has provided guidance about events such as firework displays, regattas, boat parades and races, and fishing tournaments.

Service issued regulations in 1986 detailing the consultation process, and we have since completed a handbook describing the process in detail. The handbook is available on our web site at http://www.fws. gov/endangered/esa-library/pdf/ esa_section7_handbook.pdf.

What is the Service doing to facilitate the consultation process?

Designing projects in ways that are compatible with the conservation needs of listed species and their ecosystems is among the most effective methods of ensuring a more rapid and efficient section 7 consultation process, as well as species' recovery. The Information, Planning, and Conservation System is an emerging tool for action agencies, their applicants, and other project proponents to use during the initial phases of project development and assessment. The system will allow for more effective integration of listed resource conservation needs and the eventual streamlining of section 7(a)(2)consultation.

How does a consultation get started?

Early coordination is one of the most effective methods of (1) streamlining section 7 consultation, (2) reducing the need to make project modifications during the consultation process, and (3) improving the ability of section 7 to fulfill its role as a recovery tool. Federal agencies, applicants, and the Service engage in early coordination to develop methods of integrating proposed activities with the conservation needs of listed resources before the proposed actions are fully designed. Before initiating an action, the Federal agency or its non-Federal permit applicant should coordinate with the Service as to the species that may be within their action area. If a listed species is present, the Federal agency must determine whether the project may affect it. If so, consultation may be required. If the action agency determines (and the Service agrees) that the project is not likely to adversely affect a listed species or designated critical habitat, and the Service concurs in writing, then the consultation (informal to this point) is concluded.

What happens if a Federal project may adversely affect a listed species?

If the Federal agency determines that a project is likely to adversely affect a listed species or designated critical habitat, the agency initiates formal consultation by providing information with regard to the nature of the anticipated effects. The ESA requires that consultation be completed within 90 days, and the regulations allow an additional 45 days for the Service to prepare a biological opinion. The analysis of whether or not the proposed action is likely to jeopardize the continued existence of the species or adversely modify designated critical habitat is contained in a biological opinion. If a jeopardy or adverse modification determination is made, the biological opinion must identify any reasonable and prudent alternatives that could allow the project to move forward.

The Service must anticipate any incidental take that may result from the proposed project and, provided that such take will not jeopardize the continued existence of the listed species, authorize that take in an incidental take statement. The latter contains clear terms and conditions designed to reduce the impact of the anticipated take to the species involved. The authorization of incidental take is contingent upon the Federal agency carrying out the terms and conditions. If the Service issues either a non-jeopardy opinion or a jeopardy opinion that contains reasonable and prudent alternatives, it may include an incidental take statement.



This Louisiana black bear was one of the largest ever captured on Tensas River National Wildlife Refuge, weighing in at over 400 pounds. The bear was trapped using a leg-hold cable snare that does not injure the animal. The biological information obtained, including weight, sex, a tooth for aging, and other measurements, is part of the Service's ongoing research efforts to aid in the recovery of this threatened subspecies. Afterwards, the bear was released on site.

What is the consultation workload?

In Fiscal Year 2010, the Service assisted Federal agencies in carrying out their responsibilities under section 7 on more than 30,000 occasions. The vast majority of the workload was technical assistance to Federal agencies and informal consultations on actions that were not likely to adversely affect listed species or their designated critical habitat. A large percentage of projects, as initially planned, would have had adverse impacts to listed species, but were dealt with through informal consultation. In these situations, the Federal agency made changes to the project design so that adverse impacts to listed species were avoided.

What type of guidance is available for other Federal agencies?

Guidance is available on our section 7 web site at http://www. fws.gov/endangered/what-wedo/consultations-overview.html. Please call us at 703-358-2171 if you have any questions, or see our Endangered Species Program Contacts at http://www.fws.gov/ endangered/regions/index.html to locate a Service office in your area.

U. S. Fish and Wildlife Service **Endangered Species Program** 4401 N. Fairfax Drive, Room 420 Arlington, VA 22203 703-358-2171 http://www.fws.gov/endangered/

April 2011



Department of Housing

Clinica de Salud y Prevencion de Mayaguez 63 MENDEZ VIGO STREET W, BLDG. TORRE DE Mayaguez, PR 00680 18.20275665, -67.14317866

PR-SBF-05705 ABFE



Legend		0	0.01	0.02	0.04 mi
A	Coastal A Zone and Floodway		 		
AO	Zone/BFE Boundary				Ν
AE	1% Annual Chance Flood				\mathbf{A}
Coastal A Zone	— 0.2% Annual Chance Flood				W < > E
VE	Limit of Moderate Wave Action (LiMWA)				V
0.2% Annual Chance Flood Zone	e — Advisory Base Flood Elevation (zoom in to make visible)				S
A-Floodway	Streamline (zoom in to make visible)				FEMA Map Service
AE-Floodway					

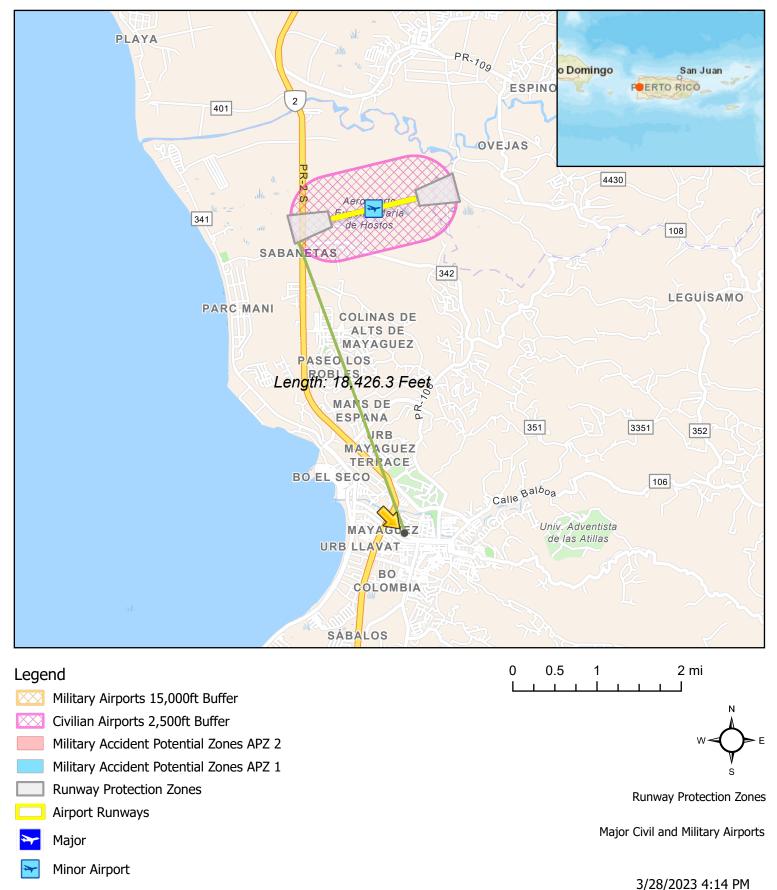
ABFE 1PCT



Department of Housing

Clinica de Salud y Prevencion de Mayaguez 63 MENDEZ VIGO STREET W, BLDG. TORRE DE Mayaguez, PR 00680 18.20275665, -67.14317866

PR-SBF-05705 Airports



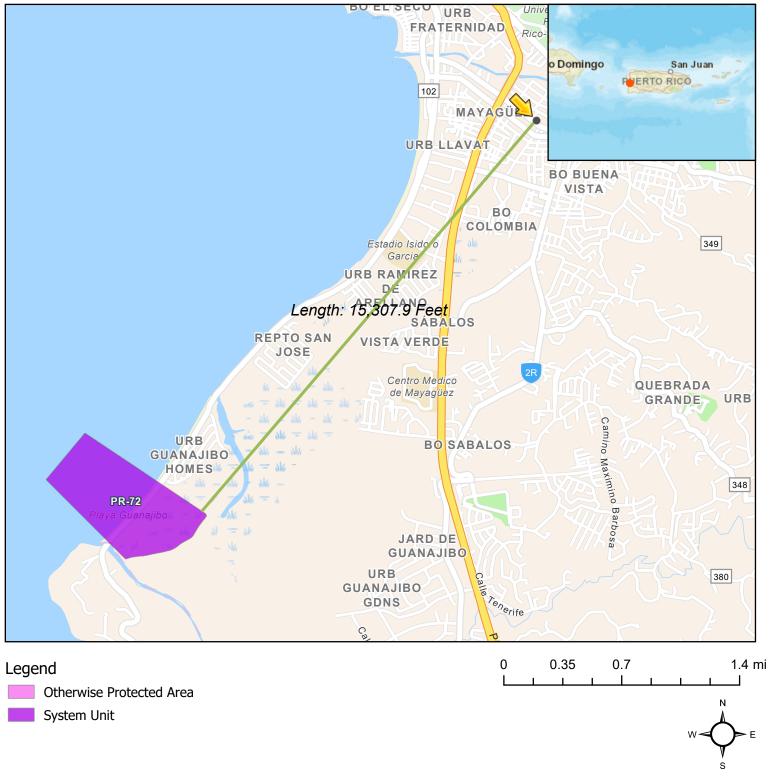
https://arcgis.horne.com/portal/apps/experiencebuilder/experience/?id=883eb165a91d411996af67b92f45a429



Department of Housing

Clinica de Salud y Prevencion de Mayaguez 63 MENDEZ VIGO STREET W, BLDG. TORRE DE Mayaguez, PR 00680 18.20275665, -67.14317866

PR-SBF-05705 CBRS



U.S. Fish and Wildlife Service

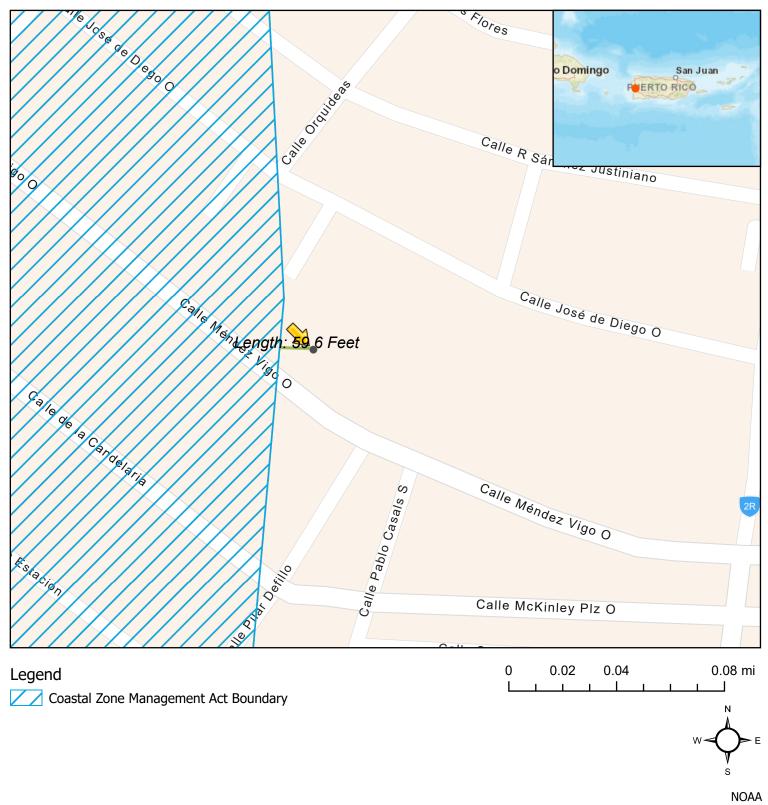
Coastal Barrier Resources Act Program



Department of Housing

Clinica de Salud y Prevencion de Mayaguez 63 MENDEZ VIGO STREET W, BLDG. TORRE DE Mayaguez, PR 00680 18.20275665, -67.14317866

PR-SBF-05705 CZM



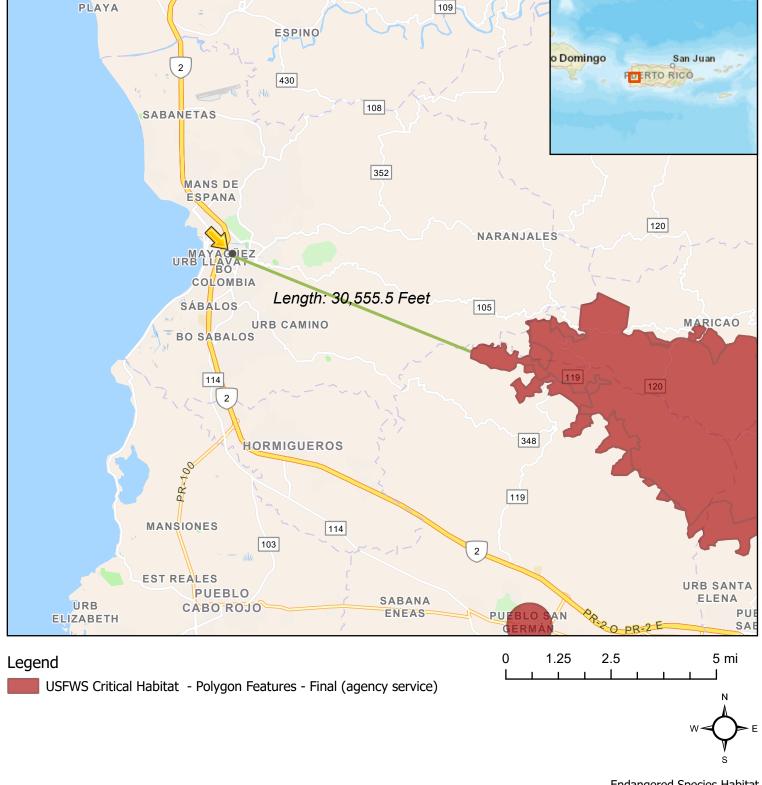
Coastal Zone Management Act



Department of Housing

Clinica de Salud y Prevencion de Mayaguez 63 MENDEZ VIGO STREET W, BLDG. TORRE DE Mayaguez, PR 00680 18.20275665, -67.14317866

PR-SBF-05705 Endangered



Endangered Species Habitat

U.S. Fish and Wildlife Service



Department of Housing

Clinica de Salud y Prevencion de Mayaguez 63 MENDEZ VIGO STREET W, BLDG. TORRE DE Mayaguez, PR 00680 18.20275665, -67.14317866

PR-SBF-05705 Farmlands



Legend	0 0.01 0.02 0.04 mi
Prime Farmland	<u> </u>
Farmland of Local Importance	
Farmland of Statewide Importance	
Farmland of Unique Importance	S
Not Prime Farmland	USGS USA Soils
	Farmland dataset

3/28/2023 4:19 PM



Department of Housing

Clinica de Salud y Prevencion de Mayaguez 63 MENDEZ VIGO STREET W, BLDG. TORRE DE Mayaguez, PR 00680 18.20275665, -67.14317866

PR-SBF-05705 Flood Map



Legend	0 0.01 0.02 0.04 mi
1% Annual Chance Flood Hazard	<u> </u>
Regulatory Floodway	Å
Special Floodway	W - E
Area of Undetermined Flood Hazard	V S
0.2% Annual Chance Flood Hazard	FEMA Map Service
Future Conditions 1% Annual Chance Flood Hazard	
Area with Reduced Risk Due to Levee	Flood Insurance Rate Maps
FEMA Floodzone Panels - Effective	

3/28/2023 4:09 PM

https://hazards-fema.maps.arcgis.com/apps/webappviewer/index.html?id=8b0adb51996444d4879338b5529aa9cd



Department of Housing

Clinica de Salud y Prevencion de Mayaguez 63 MENDEZ VIGO STREET W, BLDG. TORRE DE Mayaguez, PR 00680 18.20275665, -67.14317866

PR-SBF-05705 Historics



https://sigejp.pr.gov/portal/apps/webappviewer/index.html?id=b36c00df6e064b6a8f70a6593cf64b7e https://arcgis.home.com/portal/apps/experiencebuilder/experience/?id=883eb165a91d411996af67b92f45a429 https://www.nps.gov/maps/full.html?mapId=7ad17cc9-b808-4ff8-a2f9-a99909164466

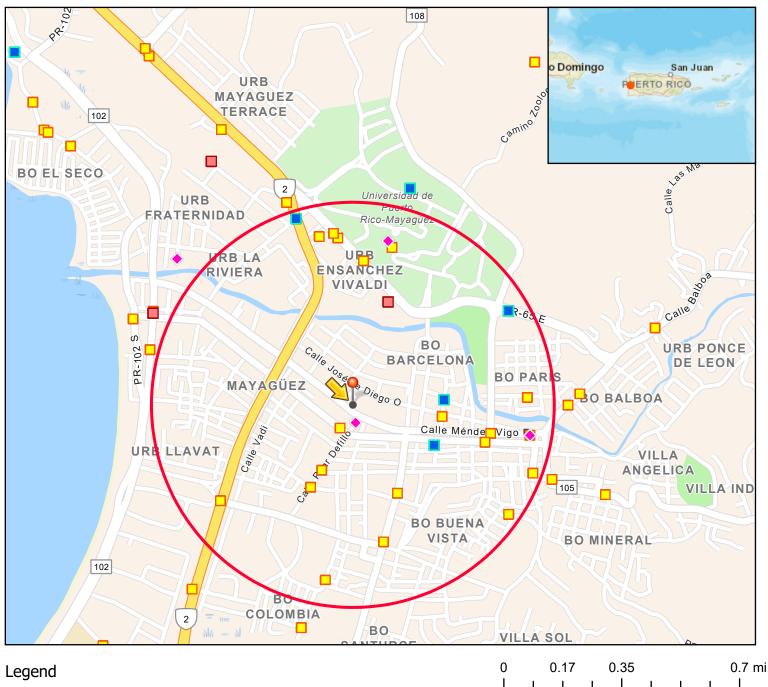
3/28/2023 4:22 PM



Department of Housing

Clinica de Salud y Prevencion de Mayaguez 63 MENDEZ VIGO STREET W, BLDG. TORRE DE Mayaguez, PR 00680 18.20275665, -67.14317866

PR-SBF-05705 Toxics



- Toxic Substances Control Act
- Brownfields
- Hazardous waste
- Air pollution
- Water dischargers
- Toxic releases
- Superfund

Envirofacts Facility Locations

EPA



Clinica de Salud y Prevencion de Mayaguez 63 MENDEZ VIGO STREET W, BLDG. TORRE DE Mayaguez, PR 00680

PR-SBF-05705 W & S Rivers 18.20275665, -67.14317866



National Wild and Scenic River System

National Park Service



Legend

Riverine

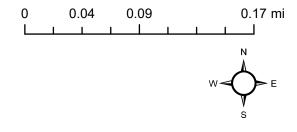
GOVERNMENT OF PUERTO RICO

Department of Housing

Clinica de Salud y Prevencion de Mayaguez 63 MENDEZ VIGO STREET W, BLDG. TORRE DE Mayaguez, PR 00680 18.20275665, -67.14317866

PR-SBF-05705 Wetlands





National Wetlands Inventory

U.S. Fish and Wildlife Service

Registry_ID	PGM_SYS_ID	Name
110001662488	PR0000007209700058	NARVAEZ DRY CLEANERS
110037441523	PRR000021642	MAYAGUEZ MAIN POSTAL OFFICE
110004890011	PRD987378858	ESCUELA EUGENIO MARIA DE HOSTOS
110067265097	PRN008028318	WESTERN PATHOLOGY & CYTHOLOGY LAB
110064612030	PRR040043	MAYAGUEZ
110035859844	PRU201968	MUNICIPALITY OF MAYAGUEZ
110007803724	PR0001012632	DEPT OF ED - EUGENIO MARIA DE HOSTOS SCH
110007812304	PRD987378965	ESCUELA MANUEL A BARRETO
110004889719	PRD987373859	KODAK RAHOLA INC
110000307757	00709CRVCRCALLE	COMPANIA CERVECERA DE PUERTO RICO, INC.
110000307757	PRD090096769	COMPANIA CERVECERA DE PUERTO RICO INC
110000307757	PRR053120	COMPAÑÍA CERVECERA DE PUERTO RICO, INC.
110000307757	PR0001341	CERVECERIA INDIA INC
110004892625	PRR000003749	MCKINLEY SS 2356
110004888211	PR0000563189	PUERTO RICO TELEPHONE CO CENTRAL OFFICE
110007817915	PRR000003897	MENDEZ VIGO SS 804150
110046539493	PRD987367620	UNIVERSITY OF PR MAYAGUEZ CAMPUS
110037441328	PRR000021717	NATATORIO DE MAYAGUEZ
110024557237	PRR000018093	UNIVERSITY OF PR - MAYAGUEZ CAM
110012243848	PRR000014894	PR PUBLIC HOUSING - RES YAGUEZ
110004895276	PRR000011700	ESSO STANDARD OIL SS CO-300
110007342697	PR0000007209700007	COMPANIA CERVECERA DE PUERTO RICO INC
110004896015	PRR000013532	FARMACIA EL AMAL #4

110004888505 PR0000967851	MAYAGUEZ SHOPPING CENTER
110004888505 PR0000969519	MAYAGUEZ SHOPPING CENTER
110007810011 PRD982738122	HOSPITAL RAMON EMETERIO BETANCES
110020741456 PRR000017491	CRIME LABORATORY REGIONAL MAYAGUEZ
110001661906 PR0000007209700055	LAUNDRY PUERTO RICO
110001661906 PRR000021634	LAUNDRY PUERTO RICO
110001661906 PRN008009680	LAUDRY PUERTO RICO
110030900023 PR0000007209700069	TARS - MAYAGUEZ
110030900023 PR8120560182	USDA ARS TARS USDA-ARS TROPICAL AGRICULTURE RESEARCH
110030900023 PRU201701	STATION
110004893198 PRR000006767	ELECTRICAL MFG SVC
110015686257 PRR000016634	EL COMETA DRY CLEANING PLANT
110024565736 PRU201941	ESC SUP VOCAIONAL

Location	Municipio	Latitude	Longitude	Туре
307 CALLE DR. RAM IN E. BETANCES		18.202026	-67.143061	AIR
60 MCKINLEY ST	MAYAGUEZ	18.201809	-67.143728	RCRAINFO
PILAR DEFILLO 107	MAYAGUEZ	18.20009	-67.144514	RCRAINFO
14 CALLE PERAL	MAYAGUEZ	18.20228	-67.13935	RCRAINFO
CALLE PERAL #18	MAYAGUEZ	18.201111	-67.139694	NPDES
CALLE PERAL #8	MAYAGUEZ	18.20296	-67.13927	NPDES
CALLE PILAR DEFILLO &	MAYAGUEZ	18.1994	-67.14499	RCRAINFO
CALLE PILAR DEFILLO	MAYAGUEZ	18.1994	-67.14499	RCRAINFO
CALLE POST SUR 64	MAYAGUEZ	18.199157	-67.141267	RCRAINFO
BLVD ALFONSO VALDES #100	MAYAGUEZ N	18.206944	-67.141667	TRIS
ALFONSO VALDES BLVD #100	MAYAGUEZ	18.206944	-67.141667	RCRAINFO
# 100 BOULEVARD ALFONSO VALDES	MAYAGUEZ	18.206944	-67.141667	NPDES
INSULAR ROAD 2	MAYAGUEZ	18.206944	-67.141667	NPDES
CALLE MCKINLEY 157 - OESTE	MAYAGUEZ	18.201232	-67.137511	RCRAINFO
CALLE POST SUR 112	MAYAGUEZ	18.197175	-67.141863	RCRAINFO
CALLE MENDEZ VIGO	MAYAGUEZ	18.20159	-67.13727	RCRAINFO
252 ALFONSO VALDEZ BLVD	MAYAGUEZ	18.208636	-67.14272	RCRAINFO
259 ANTONIO VALDES BLVD	MAYAGUEZ	18.208636	-67.14272	RCRAINFO
24 POST ST	MAYAGUEZ	18.209182	-67.1415	RCRAINFO
201 NENADICH ST	MAYAGUEZ	18.19885	-67.14886	RCRAINFO
292 POST ST SUR KM 0.02	MAYAGUEZ	18.209563	-67.143823	RCRAINFO
100 BLVD. ALFONSO VALDEZ		18.209444	-67.141667	AIR
MAYAGUEZ TOWN CENTER LOCAL 5	MAYAGUEZ	18.209625	-67.14462	RCRAINFO

252 POST ST N	MAYAGUEZ	18.209753	-67.144008 RCRAINFO
252 POST ST N	MAYAGUEZ	18.209753	-67.144008 RCRAINFO
BETANCES KM 156.7	MAYAGUEZ	18.203057	-67.135696 RCRAINFO
190 CALLE ENRIQUE VAZQUEZ BAEZ	MAYAGUEZ	18.195616	-67.144358 RCRAINFO
#166 MENDEZ VIGO ST. WEST		18.201513	-67.135586 AIR
CALLE MENDEZ VIGO #166 OESTE	MAYAGUEZ	18.201513	-67.135586 RCRAINFO
166 W MENDWZ VIGO ST	MAYAGUEZ	18.201513	-67.135586 RCRAINFO
2200 PEDRO ALBIZU CAMPOS AVE.		18.20658	-67.13651 AIR
RD 108 INT 65	MAYAGUEZ	18.20658	-67.13651 RCRAINFO
2200 PEDRO ALBIZU CAMPOS AVE. , SUITE 201	MAYAGUEZ	18.20658	-67.13651 NPDES
3045 NELSON COLON ST	MAYAGUEZ	18.198297	-67.136499 RCRAINFO
53 LICEO CALLE	MAYAGUEZ	18.19997	-67.13546 RCRAINFO
PR-2 AND LLORENS TORRES ST.	MAYAGUEZ	18.210351	-67.145615 NPDES

Report	Distance	Impact
https://echo.epa.gov/detailed- facility-report?fid=110001662488	266.5175	No
https://echo.epa.gov/detailed-		
facility-report?fid=110037441523	389.61	No
https://echo.epa.gov/detailed-		• •
facility-report?fid=110004890011	1069.665	No
https://echo.epa.gov/detailed-	1242 500	No
facility-report?fid=110067265097	1342.588	NO
https://echo.epa.gov/detailed- facility-report?fid=110064612030	1350.495	No
https://echo.epa.gov/detailed-	1330.493	NO
facility-report?fid=110035859844	1361.591	No
https://echo.epa.gov/detailed-	1001.001	
facility-report?fid=110007803724	1367.468	No
https://echo.epa.gov/detailed-		
facility-report?fid=110007812304	1367.468	No
https://echo.epa.gov/detailed-		
facility-report?fid=110004889719	1464.843	No
https://echo.epa.gov/detailed-		
facility-report?fid=110000307757	1611.45	No
https://echo.epa.gov/detailed-		
facility-report?fid=110000307757	1611.45	No
https://echo.epa.gov/detailed-		
facility-report?fid=110000307757	1611.45	No
https://echo.epa.gov/detailed-		
facility-report?fid=110000307757	1611.45	No
https://echo.epa.gov/detailed-		
facility-report?fid=110004892625	2045.419	No
https://echo.epa.gov/detailed-		
facility-report?fid=110004888211	2075.503	No
https://echo.epa.gov/detailed-		
facility-report?fid=110007817915	2096.136	No
https://echo.epa.gov/detailed-		
facility-report?fid=110046539493	2142.997	No
https://echo.epa.gov/detailed-	24 42 007	NIS
facility-report?fid=110037441328	2142.997	NO
https://echo.epa.gov/detailed-	2407 200	No
facility-report?fid=110024557237 https://echo.epa.gov/detailed-	2407.389	NO
facility-report?fid=110012243848	2424.371	No
https://echo.epa.gov/detailed-	2424.371	NO
facility-report?fid=110004895276	2483.159	No
https://echo.epa.gov/detailed-	2403.133	NO
facility-report?fid=110000307757	2486.815	No
https://echo.epa.gov/detailed-		
facility-report?fid=110004896015	2544.842	No

https://echo.epa.gov/detailed-	
facility-report?fid=110004888505	2558.211 No
https://echo.epa.gov/detailed-	
facility-report?fid=110004888505	2558.211 No
https://echo.epa.gov/detailed-	
facility-report?fid=110007810011	2601.902 No
https://echo.epa.gov/detailed-	
facility-report?fid=110020741456	2621.528 No
https://echo.epa.gov/detailed-	
facility-report?fid=110001661906	2675.649 No
https://echo.epa.gov/detailed-	
facility-report?fid=110001661906	2675.649 No
https://echo.epa.gov/detailed-	
facility-report?fid=110001661906	2675.649 No
https://echo.epa.gov/detailed-	
facility-report?fid=110030900023	2702.232 No
https://echo.epa.gov/detailed-	
facility-report?fid=110030900023	2702.232 No
https://echo.epa.gov/detailed-	
facility-report?fid=110030900023	2702.232 No
https://echo.epa.gov/detailed-	
facility-report?fid=110004893198	2828.453 No
https://echo.epa.gov/detailed-	
facility-report?fid=110015686257	2865.066 No
https://echo.epa.gov/detailed-	
facility-report?fid=110024565736	2885.055 No