

U.S. Department of Housing and Urban Development

451 Seventh Street, SW Washington, DC 20410 www.hud.gov espanol.hud.gov

# Environmental Review for Activity/Project that is Categorically Excluded Subject to Section 58.5 Pursuant to 24 CFR 58.35(a)

# **Project Information**

**Project Name:** PR-SBF-05211

**HEROS Number:** 900000010378040

**State / Local Identifier:** 

**Project Location:** , San Juan, PR 00911

#### **Additional Location Information:**

The project is located at latitude 18.447677, longitude -66.051877 at the address given above. Tax ID

Number: 041-062-640-22-000

# Description of the Proposed Project [24 CFR 50.12 & 58.32; 40 CFR 1508.25]:

This project entails the award of a small business recovery grant to CULTOUR TRAVEL, a Travel Agencies business, at calle bentances 227 oficina 107, San Juan, PR 00911. The specific scope of work for this project includes mortgage payment and the purchase of equipment including a new affixed wall-mounted internet telephone, an executive chair, laptop, desktop, printer, projector, paper shredder, standing projector screen, and a battery backup.

#### **Level of Environment Review Determination:**

Categorically Excluded per 24 CFR 58.35(a), and subject to laws and authorities at §58.5:

#### **Funding Information**

<b>Grant Number</b>	HUD Program	Program Name	
B-17-DM-72-	Community Planning and	Community Development Block Grants	\$0.00
0001	Development (CPD)	(Disaster Recovery Assistance)	
B-18-DE-72-	Community Planning and	Community Development Block Grants	\$0.00
0001	Development (CPD)	(Disaster Recovery Assistance)	
B-18-DP-72-	Community Planning and	Community Development Block Grants	\$0.00
0001	Development (CPD)	(Disaster Recovery Assistance)	
B-19-DP-78-	Community Planning and	Community Development Block Grants	\$0.00
0002	Development (CPD)	(Disaster Recovery Assistance)	

Estimated Total HUD Funded Amount: \$8,135.70

**Estimated Total Project Cost [24 CFR 58.2 (a) (5)]:** \$8,135.70

### Mitigation Measures and Conditions [CFR 1505.2(c)]:

Summarized below are all mitigation measures adopted by the Responsible Entity to reduce, avoid or eliminate adverse environmental impacts and to avoid non-compliance or non-conformance with the above-listed authorities and factors. These measures/conditions must be incorporated into project contracts, development agreements and other relevant documents. The staff responsible for implementing and monitoring mitigation measures should be clearly identified in the mitigation plan.

Law,	Mitigation Measure or Condition	Comments on	Complete
Authority, or		Completed Measures	
Factor			
Flood	For loans, loan insurance or guarantees, the	N/A	
Insurance	amount of flood insurance coverage must		
	at least equal the outstanding principal		
	balance of the loan or the maximum limit		
	of coverage made available under the		
	National Flood Insurance Program,		
	whichever is less. For grants and other non-		
	loan forms of financial assistance, flood		
	insurance coverage must be continued for		
	the life of the building irrespective of the		
	transfer of ownership. The amount of		
	coverage must at least equal the total		
	project cost or the maximum coverage limit		
	of the National Flood Insurance Program,		
	whichever is less.		
Floodplain	Mitigation/minimization measures not	N/A	
Management	required as the project activities are not		
-	substantial improvement and the building		
	footprint is not being increased. Flood		
	insurance is required.		

# **Determination:**

This categorically excluded activity/project converts to <b>EXEMPT</b> per Section 58.34(a)(12), because it does not require any mitigation for compliance with any listed statutes or authorities, nor requires any formal permit or license; <b>Funds may be committed and drawn down after certification of this part</b> for this (now) EXEMPT project; OR
This categorically excluded activity/project cannot convert to Exempt status because one or more statutes or authorities listed at Section 58.5 requires formal consultation or mitigation. Complete consultation/mitigation protocol requirements, <b>publish NOI/RROF and obtain "Authority to Use Grant Funds"</b> (HUD 7015.16) per Section 58.70 and 58.71 before committing or drawing down any funds; OR

02/26/2024 14:40 Page 2 of 3

		onmental	egorically exclude Assessment ac n 58.35(c)).			•		-	
Prepar	er Signature: _	fli	mario Heclis	Niadoné		Date: _	Feb.27.20	024	
Name ,	/ Title/ Organi	zation:	Ianmario Heredi	ia / / Depart	ment of Hous	sing - Pu	erto Rico		
Respor	nsible Entity A	gency Of	ficial Signature: _	٠,٠	Loung		Date: Feb	oruary 28, 202	24
Name/	Title:	I. Loren	zo, Permits and E	nvironmenta	l Compliance	Specia	ist		

This original, signed document and related supporting material must be retained on file by the Responsible Entity in an Environment Review Record (ERR) for the activity / project (ref: 24 CFR Part 58.38) and in accordance with recordkeeping requirements for the HUD program(s).

02/26/2024 14:40 Page 3 of 3

U.S. Department of Housing and Urban Development

451 Seventh Street, SW Washington, DC 20410 www.hud.gov espanol.hud.gov

# Environmental Review for Activity/Project that is Categorically Excluded Subject to Section 58.5 Pursuant to 24 CFR 58.35(a)

# **Project Information**

**Project Name:** PR-SBF-05211

HEROS Number: 900000010378040

**Responsible Entity (RE):** Department of Housing - Puerto Rico, P.O. Box 21365 San

Juan PR, 00928

**State / Local Identifier:** 

**RE Preparer:** Ianmario Heredia

Certifying Office IVELISSE LORENZO

r:

**Grant Recipient (if different than Responsible Ent** 

ity):

**Point of Contact:** 

Consultant (if applicabl HORNE LLP

e):

**Point of Contact:** Paige Pilkinton

Project Location: , San Juan, PR 00911

#### **Additional Location Information:**

The project is located at latitude 18.447677, longitude -66.051877 at the address

given above. Tax ID Number: 041-062-640-22-000

**Direct Comments to:** environmentcdbg@vivienda.pr.gov

# Description of the Proposed Project [24 CFR 50.12 & 58.32; 40 CFR 1508.25]:

This project entails the award of a small business recovery grant to CULTOUR TRAVEL, a Travel Agencies business, at calle bentances 227 oficina 107, San Juan, PR 00911. The specific scope of work for this project includes mortgage payment and the purchase of equipment including a new affixed wall-mounted internet telephone, an executive chair, laptop, desktop, printer, projector, paper shredder, standing projector screen, and a battery backup.

Maps, photographs, and other documentation of project location and description: PR-SBF-05211 IUGF.pdf

Level of Environmental Review Determination:

Categorically Excluded per 24 CFR 58.35(a), and subject to laws and authorities at 58.5:

#### **Determination:**

	This categorically excluded activity/project converts to <b>EXEMPT</b> per Section 58.34(a)(12), because it does not require any mitigation for compliance with any listed statutes or authorities, nor requires any formal permit or license; <b>Funds may be committed and drawn down after certification of this part</b> for this (now) EXEMPT project; OR
<b>√</b>	This categorically excluded activity/project cannot convert to Exempt status because one or more statutes or authorities listed at Section 58.5 requires formal consultation or mitigation. Complete consultation/mitigation protocol requirements, <b>publish NOI/RROF and obtain "Authority to Use Grant Funds"</b> (HUD 7015.16) per Section 58.70 and 58.71 before committing or drawing down any funds; OR
	This project is not categorically excluded OR, if originally categorically excluded, is now subject to a full Environmental Assessment according to Part 58 Subpart E due to extraordinary circumstances (Section 58.35(c)).

### **Approval Documents:**

PR-SBF-05211-SIG-PAGE.pdf

7015.15 certified by Certifying Officer on:

7015.16 certified by Authorizing Officer

on:

# **Funding Information**

Grant / Project	HUD Program	Program Name	Funding
Identification			Amount
Number			
B-17-DM-72-0001	Community Planning and	Community Development Block Grants	\$0.00
	Development (CPD)	(Disaster Recovery Assistance)	
B-18-DE-72-0001	Community Planning and	Community Development Block Grants	\$0.00
	Development (CPD)	(Disaster Recovery Assistance)	
B-18-DP-72-0001	Community Planning and	Community Development Block Grants	\$0.00
	Development (CPD)	(Disaster Recovery Assistance)	
B-19-DP-78-0002	Community Planning and	Community Development Block Grants	\$0.00
	Development (CPD)	(Disaster Recovery Assistance)	

Estimated Total HUD Funded,
Assisted or Insured Amount:

\$8,135.70

**Estimated Total Project Cost:** 

\$8,135.70

# Compliance with 24 CFR §50.4, §58.5 and §58.6 Laws and Authorities

Compliance Factors: Statutes, Executive Orders, and Regulations listed at 24 CFR §50.4, §58.5, and §58.6	Are formal compliance steps or mitigation required?	Compliance determination (See Appendix A for source determinations)
STATUTES, EXECUTIVE ORE	DERS, AND REGULATION	ONS LISTED AT 24 CFR §50.4 & § 58.6
Airport Hazards Clear Zones and Accident Potential Zones; 24 CFR Part 51 Subpart D	□ Yes ☑ No	The nearest airport RPZ/CZ is approximately 10,426.6 feet away. The project site is not within 15,000 feet of a military airport or 2,500 feet of a civilian airport. The project is in compliance with Airport Hazards requirements.
Coastal Barrier Resources Act Coastal Barrier Resources Act, as amended by the Coastal Barrier Improvement Act of 1990 [16 USC 3501]	□ Yes ☑ No	This project is not located in a CBRS Unit. It is 21,591.3 feet from a protected area. Therefore, this project has no potential to impact a CBRS Unit and is in compliance with the Coastal Barrier Resources Act.
Flood Insurance Flood Disaster Protection Act of 1973 and National Flood Insurance	☑ Yes □ No	Flood Map Number 72000C0360J, effective on 11/18/2009: The structure or insurable property is located in a

Reform Act of 1994 [42 USC 4001-		FEMA-designated Special Flood Hazard
4128 and 42 USC 5154a]		Area. The community is participating in
4128 and 42 03C 3134aj		, , , ,
		the National Flood Insurance Program.
		For loans, loan insurance or guarantees,
		the amount of flood insurance coverage
		must at least equal the outstanding
		principal balance of the loan or the
		maximum limit of coverage made
		available under the National Flood
		Insurance Program, whichever is less.
		For grants and other non-loan forms of
		financial assistance, flood insurance
		coverage must be continued for the life
		of the building irrespective of the
		transfer of ownership. The amount of
		coverage must at least equal the total
		project cost or the maximum coverage
		limit of the National Flood Insurance
		Program, whichever is less. With flood
		insurance the project is in compliance
		with flood insurance requirements.
		,
STATUTES, EXECUTIVE ORI	1	ONS LISTED AT 24 CFR §50.4 & § 58.5
Air Quality	☐ Yes ☑ No	Based on the project description, this
Clean Air Act, as amended,		project includes no activities that would
particularly section 176(c) & (d); 40		require further evaluation under the
CFR Parts 6, 51, 93		Clean Air Act. The project is in
		compliance with the Clean Air Act.
Coastal Zone Management Act	☐ Yes ☑ No	This project is not located in or does not
Coastal Zone Management Act,		affect a Coastal Zone as defined in the
sections 307(c) & (d)		state Coastal Management Plan. The
		project is in compliance with the Coastal
		Zone Management Act. The project is
		located in the coastal zone but will have
		no effect because it does not include
		new construction, conversion, major
		rehabilitation, or substantial
		improvement activities.
Contamination and Toxic	☐ Yes ☑ No	Site contamination was evaluated as
Substances		follows: None of the above. On-site or
24 CFR 50.3(i) & 58.5(i)(2)]		nearby toxic, hazardous, or radioactive
2 : 3: 1: 30.3(1) & 30.3(1)(2)]		substances that could affect the health
		and safety of project occupants or
		conflict with the intended use of the property were not found. The project is

		in compliance with contamination and
		toxic substances requirements.
Endangered Species Act	☐ Yes ☑ No	This project will have No Effect on listed
Endangered Species Act of 1973,		species based on a letter of
particularly section 7; 50 CFR Part		understanding, memorandum of
402		agreement, programmatic agreement,
		or checklist provided by local HUD
		office. This project is in compliance with
		the Endangered Species Act.
Explosive and Flammable Hazards	☐ Yes ☑ No	Based on the project description the
Above-Ground Tanks)[24 CFR Part		project includes no activities that would
51 Subpart C		require further evaluation under this
·		section. The project is in compliance
		with explosive and flammable hazard
		requirements.
Farmlands Protection	☐ Yes ☑ No	This project does not include any
Farmland Protection Policy Act of		activities that could potentially convert
1981, particularly sections 1504(b)		agricultural land to a non-agricultural
and 1541; 7 CFR Part 658		use. The project is in compliance with
		the Farmland Protection Policy Act.
Floodplain Management	☐ Yes ☑ No	Flood Map Number 72000C0360J,
Executive Order 11988, particularly		effective on 11/18/2009: This project is
section 2(a); 24 CFR Part 55		located in a 100-year floodplain. The 5-
		Step Process is applicable per
		55.12(a)(1-4). With the 5-Step Process
		the project will be in compliance with
		Executive Order 11988.
Historic Preservation	☐ Yes ☑ No	(Circa 2006) Based on the project
National Historic Preservation Act of		description the project is covered by a
1966, particularly sections 106 and		Programmatic Agreement that includes
110; 36 CFR Part 800		an applicable exemption that exempts
		this project from the requirements of
		Section 106. The project is in
		compliance with Section 106.
Noise Abatement and Control	☐ Yes ☑ No	Based on the project description, this
Noise Control Act of 1972, as		project includes no activities that would
amended by the Quiet Communities		require further evaluation under HUD's
Act of 1978; 24 CFR Part 51 Subpart		noise regulation. The project is in
В		compliance with HUD's Noise
		regulation.
Sole Source Aquifers	☐ Yes ☑ No	Based on the project description, the
Safe Drinking Water Act of 1974, as		project consists of activities that are
amended, particularly section		unlikely to have an adverse impact on
1424(e); 40 CFR Part 149		groundwater resources. The project is in
		compliance with Sole Source Aquifer
		requirements.

Wetlands Protection	☐ Yes ☑ No	Based on the project description this
Executive Order 11990, particularly		project includes no activities that would
sections 2 and 5		require further evaluation under this
		section. The project is in compliance
		with Executive Order 11990.
Wild and Scenic Rivers Act	☐ Yes ☑ No	This project is not within proximity of a
Wild and Scenic Rivers Act of 1968,		NWSRS river. The project is located
particularly section 7(b) and (c)		105,382 feet from the nearest Wild and
		Scenic River. The project is in
		compliance with the Wild and Scenic
		Rivers Act.
HUD HO	DUSING ENVIRONMEN	ITAL STANDARDS
	ENVIRONMENTAL J	USTICE
Environmental Justice	☐ Yes ☑ No	No adverse environmental impacts were
Executive Order 12898		identified in the project's total
		environmental review. The project is in
		compliance with Executive Order 12898.

# Mitigation Measures and Conditions [40 CFR 1505.2(c)]:

Summarized below are all mitigation measures adopted by the Responsible Entity to reduce, avoid or eliminate adverse environmental impacts and to avoid non-compliance or non-conformance with the above-listed authorities and factors. These measures/conditions must be incorporated into project contracts, development agreements and other relevant documents. The staff responsible for implementing and monitoring mitigation measures should be clearly identified in the mitigation plan.

Law, Authority, or Factor	Mitigation Measure or Condition	Comments on Completed Measures	Mitigation Plan	Complete
Flood	For loans, loan insurance or	N/A		
Insurance	guarantees, the amount of flood insurance coverage must at least equal the outstanding principal balance of the loan or the maximum limit of coverage made available under the National Flood Insurance Program, whichever is less. For grants and other non-loan forms of financial assistance, flood insurance coverage must be continued for the life of the building irrespective of the transfer of ownership. The amount of			

coverage must at least equal the		
total project cost or the		
maximum coverage limit of the		
National Flood Insurance		
Program, whichever is less.		

# **Project Mitigation Plan**

Flood insurance is required.

**Supporting documentation on completed measures** 

# **APPENDIX A: Related Federal Laws and Authorities**

# **Airport Hazards**

General policy	Legislation	Regulation
It is HUD's policy to apply standards to		24 CFR Part 51 Subpart D
prevent incompatible development		
around civil airports and military airfields.		

1. To ensure compatible land use development, you must determine your site's proximity to civil and military airports. Is your project within 15,000 feet of a military airport or 2,500 feet of a civilian airport?

√ No

Based on the response, the review is in compliance with this section. Document and upload the map showing that the site is not within the applicable distances to a military or civilian airport below

Yes

# **Screen Summary**

#### **Compliance Determination**

The nearest airport RPZ/CZ is approximately 10,426.6 feet away. The project site is not within 15,000 feet of a military airport or 2,500 feet of a civilian airport. The project is in compliance with Airport Hazards requirements.

### **Supporting documentation**

## PR-SBF-05211 Airports.pdf

Are formal compliance steps or mitigation required?

Yes

# **Coastal Barrier Resources**

General requirements	Legislation	Regulation
HUD financial assistance may not be	Coastal Barrier Resources Act	
used for most activities in units of the	(CBRA) of 1982, as amended by	
Coastal Barrier Resources System	the Coastal Barrier Improvement	
(CBRS). See 16 USC 3504 for limitations	Act of 1990 (16 USC 3501)	
on federal expenditures affecting the		
CBRS.		

# 1. Is the project located in a CBRS Unit?

✓ No

Document and upload map and documentation below.

Yes

# **Screen Summary**

# **Compliance Determination**

This project is not located in a CBRS Unit. It is 21,591.3 feet from a protected area. Therefore, this project has no potential to impact a CBRS Unit and is in compliance with the Coastal Barrier Resources Act.

### **Supporting documentation**

# PR-SBF-05211 CBRS.pdf

Are formal compliance steps or mitigation required?

Yes

### Flood Insurance

General requirements	Legislation	Regulation
Certain types of federal financial assistance may not be	Flood Disaster	24 CFR 50.4(b)(1)
used in floodplains unless the community participates	Protection Act of 1973	and 24 CFR 58.6(a)
in National Flood Insurance Program and flood	as amended (42 USC	and (b); 24 CFR
insurance is both obtained and maintained.	4001-4128)	55.1(b).

1. Does this project involve <u>financial assistance for construction, rehabilitation, or acquisition of a mobile home, building, or insurable personal property?</u>

No. This project does not require flood insurance or is excepted from flood insurance.

✓ Yes

2. Upload a FEMA/FIRM map showing the site here:

PR-SBF-05211 Flood Map.pdf

The Federal Emergency Management Agency (FEMA) designates floodplains. The <u>FEMA Map Service Center</u> provides this information in the form of FEMA Flood Insurance Rate Maps (FIRMs). For projects in areas not mapped by FEMA, use the best available information to determine floodplain information. Include documentation, including a discussion of why this is the best available information for the site. Provide FEMA/FIRM floodplain zone designation, panel number, and date within your documentation.

Is the structure, part of the structure, or insurable property located in a FEMA-designated Special Flood Hazard Area?

No

✓ Yes

- 3. Is the community participating in the National Flood Insurance Program or has less than one year passed since FEMA notification of Special Flood Hazards?
  - ✓ Yes, the community is participating in the National Flood Insurance Program.

Based on the response, the review is in compliance with this section. Flood insurance under the National Flood Insurance Program must be obtained and maintained for the economic life of the project, in the amount of the total project cost or the maximum coverage limit, whichever is less.

Document and upload a copy of the flood insurance policy declaration or a paid receipt for the current annual flood insurance premium and a copy of the application for flood insurance below.

Yes, less than one year has passed since FEMA notification of Special Flood Hazards.

No. The community is not participating, or its participation has been suspended.

### **Screen Summary**

#### **Compliance Determination**

Flood Map Number 72000C0360J, effective on 11/18/2009: The structure or insurable property is located in a FEMA-designated Special Flood Hazard Area. The community is participating in the National Flood Insurance Program. For loans, loan insurance or guarantees, the amount of flood insurance coverage must at least equal the outstanding principal balance of the loan or the maximum limit of coverage made available under the National Flood Insurance Program, whichever is less. For grants and other non-loan forms of financial assistance, flood insurance coverage must be continued for the life of the building irrespective of the transfer of ownership. The amount of coverage must at least equal the total project cost or the maximum coverage limit of the National Flood Insurance Program, whichever is less. With flood insurance the project is in compliance with flood insurance requirements.

#### Supporting documentation

Are formal compliance steps or mitigation required?



No

# **Air Quality**

General requirements	Legislation	Regulation
The Clean Air Act is administered	Clean Air Act (42 USC 7401 et	40 CFR Parts 6, 51
by the U.S. Environmental	seq.) as amended particularly	and 93
Protection Agency (EPA), which	Section 176(c) and (d) (42 USC	
sets national standards on	7506(c) and (d))	
ambient pollutants. In addition,		
the Clean Air Act is administered		
by States, which must develop		
State Implementation Plans (SIPs)		
to regulate their state air quality.		
Projects funded by HUD must		
demonstrate that they conform		
to the appropriate SIP.		

1. Does your project include new construction or conversion of land use facilitating the development of public, commercial, or industrial facilities OR five or more dwelling units?

Yes

√ No

Based on the response, the review is in compliance with this section.

# **Screen Summary**

### **Compliance Determination**

Based on the project description, this project includes no activities that would require further evaluation under the Clean Air Act. The project is in compliance with the Clean Air Act.

# **Supporting documentation**

Are formal compliance steps or mitigation required?

Yes

# **Coastal Zone Management Act**

Legislation	Regulation	
Coastal Zone Management	15 CFR Part 930	
Act (16 USC 1451-1464),		
particularly section 307(c)		
and (d) (16 USC 1456(c) and		
(d))		
	Coastal Zone Management Act (16 USC 1451-1464), particularly section 307(c) and (d) (16 USC 1456(c) and	

# 1. Is the project located in, or does it affect, a Coastal Zone as defined in your state Coastal Management Plan?

Yes

✓ No

Based on the response, the review is in compliance with this section. Document and upload all documents used to make your determination below.

# **Screen Summary**

#### **Compliance Determination**

This project is not located in or does not affect a Coastal Zone as defined in the state Coastal Management Plan. The project is in compliance with the Coastal Zone Management Act. The project is located in the coastal zone but will have no effect because it does not include new construction, conversion, major rehabilitation, or substantial improvement activities.

### Supporting documentation

### PR-SBF-05211 CZM.pdf

Are formal compliance steps or mitigation required?

Yes

√ No

# **Contamination and Toxic Substances**

General requirements	Legislation	Regulations
It is HUD policy that all properties that are being		24 CFR 58.5(i)(2)
proposed for use in HUD programs be free of		24 CFR 50.3(i)
hazardous materials, contamination, toxic		
chemicals and gases, and radioactive		
substances, where a hazard could affect the		
health and safety of the occupants or conflict		
with the intended utilization of the property.		

1. How was site contamination evaluated? Select all that apply. Document and upload documentation and reports and evaluation explanation of site contamination below.

American Society for Testing and Materials (ASTM) Phase I Environmental Site Assessment (ESA)

ASTM Phase II ESA

Remediation or clean-up plan

**ASTM Vapor Encroachment Screening** 

- ✓ None of the Above.
- 2. Were any on-site or nearby toxic, hazardous, or radioactive substances found that could affect the health and safety of project occupants or conflict with the intended use of the property? (Were any recognized environmental conditions or RECs identified in a Phase I ESA and confirmed in a Phase II ESA?)



### **Explain:**

Based on ECHO reports for the facilities, there is no impact for the intended use of this project. See attached table.

Based on the response, the review is in compliance with this section.

Yes

### Screen Summary

#### **Compliance Determination**

Site contamination was evaluated as follows: None of the above. On-site or nearby toxic, hazardous, or radioactive substances that could affect the health and safety of

project occupants or conflict with the intended use of the property were not found. The project is in compliance with contamination and toxic substances requirements.

# **Supporting documentation**

PR-SBF-05211 EFOR.docx <u>Toxics Distance Table PR-SBF-05211.xlsx</u> PR-SBF-05211 Toxics.pdf

# Are formal compliance steps or mitigation required?

Yes

# **Endangered Species**

General requirements	ESA Legislation	Regulations
Section 7 of the Endangered Species Act (ESA)	The Endangered	50 CFR Part
mandates that federal agencies ensure that	Species Act of 1973	402
actions that they authorize, fund, or carry out	(16 U.S.C. 1531 et	
shall not jeopardize the continued existence of	seq.); particularly	
federally listed plants and animals or result in	section 7 (16 USC	
the adverse modification or destruction of	1536).	
designated critical habitat. Where their actions		
may affect resources protected by the ESA,		
agencies must consult with the Fish and Wildlife		
Service and/or the National Marine Fisheries		
Service ("FWS" and "NMFS" or "the Services").		

# 1. Does the project involve any activities that have the potential to affect specifies or habitats?

No, the project will have No Effect due to the nature of the activities involved in the project.

✓ No, the project will have No Effect based on a letter of understanding, memorandum of agreement, programmatic agreement, or checklist provided by local HUD office

Explain your determination:

This project clears via the project criteria 4 of the USFWS Blanket Clearance Letter. See attached Endangered Species Act self-certification form.

Based on the response, the review is in compliance with this section. Document and upload all documents used to make your determination below.

Yes, the activities involved in the project have the potential to affect species and/or habitats.

# **Screen Summary**

#### **Compliance Determination**

This project will have No Effect on listed species based on a letter of understanding, memorandum of agreement, programmatic agreement, or checklist provided by local HUD office. This project is in compliance with the Endangered Species Act.

# **Supporting documentation**

USFWS Self-Certification Form PR-SBF-05211.pdf

USFWS Letter UPDATED.pdf

PR-SBF-05211 Site Map.pdf

PR-SBF-05211 Endangered.pdf

# Are formal compliance steps or mitigation required?

Yes

**Explosive and Flammable Hazards** 

General requirements	Legislation	Regulation
HUD-assisted projects must meet	N/A	24 CFR Part 51
Acceptable Separation Distance (ASD)		Subpart C
requirements to protect them from		
explosive and flammable hazards.		

1.	Is the proposed HUD-assisted project itself the development of a hazardous facility (a
facility	that mainly stores, handles or processes flammable or combustible chemicals such as
bulk fu	el storage facilities and refineries)?

✓	No
	Yes

2. Does this project include any of the following activities: development, construction, rehabilitation that will increase residential densities, or conversion?

✓	No

Based on the response, the review is in compliance with this section.

Yes

# **Screen Summary**

# **Compliance Determination**

Based on the project description the project includes no activities that would require further evaluation under this section. The project is in compliance with explosive and flammable hazard requirements.

# **Supporting documentation**

Are formal compliance steps or mitigation required?

Yes

# **Farmlands Protection**

General requirements	Legislation	Regulation
The Farmland Protection	Farmland Protection Policy	7 CFR Part 658
Policy Act (FPPA) discourages	Act of 1981 (7 U.S.C. 4201	
federal activities that would	et seq.)	
convert farmland to		
nonagricultural purposes.		

1. Does your project include any activities, including new construction, acquisition of undeveloped land or conversion, that could convert agricultural land to a non-agricultural use?

Yes



If your project includes new construction, acquisition of undeveloped land or conversion, explain how you determined that agricultural land would not be converted:

Based on the response, the review is in compliance with this section. Document and upload all documents used to make your determination below.

#### **Screen Summary**

#### **Compliance Determination**

This project does not include any activities that could potentially convert agricultural land to a non-agricultural use. The project is in compliance with the Farmland Protection Policy Act.

# **Supporting documentation**

## PR-SBF-05211 Farmlands.pdf

Are formal compliance steps or mitigation required?

Yes

√ No

# Floodplain Management

General Requirements	Legislation	Regulation
Executive Order 11988,	Executive Order 11988	24 CFR 55
Floodplain Management,		
requires federal activities to		
avoid impacts to floodplains		
and to avoid direct and		
indirect support of floodplain		
development to the extent		
practicable.		

# 1. Do any of the following exemptions apply? Select the applicable citation? [only one selection possible]

55.12(c)(3)

55.12(c)(4)

55.12(c)(5)

55.12(c)(6)

55.12(c)(7)

55.12(c)(8)

55.12(c)(9)

55.12(c)(10)

55.12(c)(11)

✓ None of the above

# 2. Upload a FEMA/FIRM map showing the site here:

#### PR-SBF-05211 Flood Map.pdf

The Federal Emergency Management Agency (FEMA) designates floodplains. The FEMA Map Service Center provides this information in the form of FEMA Flood Insurance Rate Maps (FIRMs). For projects in areas not mapped by FEMA, use **the best available information** to determine floodplain information. Include documentation, including a discussion of why this is the best available information for the site.

### Does your project occur in a floodplain?

No

✓ Yes

Select the applicable floodplain using the FEMA map or the best available information:

Floodway

Coastal High Hazard Area (V Zone)

√ 100-year floodplain (A Zone)

500-year floodplain (B Zone or shaded X Zone)

#### **8-Step Process**

Does the 8-Step Process apply? Select one of the following options:

# **8-Step Process applies**

√ 5-Step Process is applicable per 55.12(a)(1-4). Provide documentation of 5-Step Process.

Document and upload the completed 5-Step Process below. Select the applicable citation: [only one can be selected]

55.12(a)(1)

55.12(a)(2)

55.12(a)(3)

✓ 55.12(a)(4)

**8-Step Process** is inapplicable per 55.12(b)(1-5).

### **Mitigation**

For the project to be brought into compliance with this section, all adverse impacts must be mitigated. Explain in detail the exact measures that must be implemented to mitigate for the impact or effect, including the timeline for implementation. This information will be automatically included in the Mitigation summary for the

environmental review. If negative effects cannot be mitigated, cancel the project using the button at the bottom of this screen.

Which of the following mitigation/minimization measures have been identified for this project in the 8-Step or 5-Step Process? Select all that apply.

Permeable surfaces

Natural landscape enhancements that maintain or restore natural hydrology

Planting or restoring native plant species

**Bioswales** 

Evapotranspiration

Stormwater capture and reuse

Green or vegetative roofs with drainage provisions

Natural Resources Conservation Service conservation easements or similar easements

Floodproofing of structures

Elevating structures including freeboarding above the required base flood elevations

✓ Other

#### **Screen Summary**

# **Compliance Determination**

Flood Map Number 72000C0360J, effective on 11/18/2009: This project is located in a 100-year floodplain. The 5-Step Process is applicable per 55.12(a)(1-4). With the 5-Step Process the project will be in compliance with Executive Order 11988.

# **Supporting documentation**

PR-SBF-05211 ABFE.pdf Flood 5-Step PR-SBF-05211.docx

Are formal compliance steps or mitigation required?

Yes

# **Historic Preservation**

General requirements	Legislation	Regulation
Regulations under	Section 106 of the	36 CFR 800 "Protection of Historic
Section 106 of the	National Historic	Properties"
National Historic	Preservation Act	https://www.govinfo.gov/content/pkg/CF
Preservation Act	(16 U.S.C. 470f)	R-2012-title36-vol3/pdf/CFR-2012-title36-
(NHPA) require a		vol3-part800.pdf
consultative process		
to identify historic		
properties, assess		
project impacts on		
them, and avoid,		
minimize, or mitigate		
adverse effects		

# Threshold Is Section 106 review required for your project?

No, because the project consists solely of activities listed as exempt in a Programmatic Agreement (PA). (See the PA Database to find applicable PAs.) No, because the project consists solely of activities included in a No Potential to Cause Effects memo or other determination [36 CFR 800.3(a)(1)]. Yes, because the project includes activities with potential to cause effects (direct or indirect).

### Threshold (a). Either upload the PA below or provide a link to it here:

https://www.hudexchange.info/sites/onecpd/assets/File/PR-FEMA-Prototype-2019-PA-Section-106.pdf

### Upload exemption(s) below or copy and paste all applicable text here:

Architecture- Appendix B, Tier I, Allowance B.1: I. First Tier Allowances B. BUILDINGS AND STRUCTURES 1. Repair, retrofit, and reconstruction of buildings, and structures less than forty-five (45) years old, unless located in or adjacent to a historic district.

Based on the response, the review is in compliance with this section.

# <u>Screen Summary</u> Compliance Determination

(Circa 2006) Based on the project description the project is covered by a Programmatic Agreement that includes an applicable exemption that exempts this project from the requirements of Section 106. The project is in compliance with Section 106.

# **Supporting documentation**

# PR-SBF-05211 Historics.pdf

Are formal compliance steps or mitigation required?

Yes

# **Noise Abatement and Control**

General requirements	Legislation	Regulation
HUD's noise regulations protect	Noise Control Act of 1972	Title 24 CFR 51
residential properties from		Subpart B
excessive noise exposure. HUD	General Services Administration	
encourages mitigation as	Federal Management Circular	
appropriate.	75-2: "Compatible Land Uses at	
	Federal Airfields"	

#### 1. What activities does your project involve? Check all that apply:

New construction for residential use

Rehabilitation of an existing residential property

A research demonstration project which does not result in new construction or reconstruction

An interstate land sales registration

Any timely emergency assistance under disaster assistance provision or appropriations which are provided to save lives, protect property, protect public health and safety, remove debris and wreckage, or assistance that has the effect of restoring facilities substantially as they existed prior to the disaster

✓ None of the above

### **Screen Summary**

#### **Compliance Determination**

Based on the project description, this project includes no activities that would require further evaluation under HUD's noise regulation. The project is in compliance with HUD's Noise regulation.

Supporting documentation

Are formal compliance steps or mitigation required?

Yes

# **Sole Source Aquifers**

General requirements	Legislation	Regulation
The Safe Drinking Water Act of 1974	Safe Drinking Water	40 CFR Part 149
protects drinking water systems	Act of 1974 (42 U.S.C.	
which are the sole or principal	201, 300f et seq., and	
drinking water source for an area	21 U.S.C. 349)	
and which, if contaminated, would		
create a significant hazard to public		
health.		

1.	Does the project consist solely of acquisition, leasing, or rehabilitation of an existing
building	g(s)?

✓ Yes

Based on the response, the review is in compliance with this section.

No

# **Screen Summary**

# **Compliance Determination**

Based on the project description, the project consists of activities that are unlikely to have an adverse impact on groundwater resources. The project is in compliance with Sole Source Aquifer requirements.

# **Supporting documentation**

Are formal compliance steps or mitigation required?

Yes

# **Wetlands Protection**

General requirements	Legislation	Regulation
Executive Order 11990 discourages direct or	Executive Order	24 CFR 55.20 can be
indirect support of new construction impacting	11990	used for general
wetlands wherever there is a practicable		guidance regarding
alternative. The Fish and Wildlife Service's		the 8 Step Process.
National Wetlands Inventory can be used as a		
primary screening tool, but observed or known		
wetlands not indicated on NWI maps must also		
be processed Off-site impacts that result in		
draining, impounding, or destroying wetlands		
must also be processed.		

1. Does this project involve new construction as defined in Executive Order 11990, expansion of a building's footprint, or ground disturbance? The term "new construction" shall include draining, dredging, channelizing, filling, diking, impounding, and related activities and any structures or facilities begun or authorized after the effective date of the Order

✓ No

Based on the response, the review is in compliance with this section.

Yes

# **Screen Summary**

#### **Compliance Determination**

Based on the project description this project includes no activities that would require further evaluation under this section. The project is in compliance with Executive Order 11990.

### **Supporting documentation**

### PR-SBF-05211 Wetlands.pdf

Are formal compliance steps or mitigation required?

Yes

# Wild and Scenic Rivers Act

General requirements	Legislation	Regulation
The Wild and Scenic Rivers Act	The Wild and Scenic Rivers	36 CFR Part 297
provides federal protection for	Act (16 U.S.C. 1271-1287),	
certain free-flowing, wild, scenic	particularly section 7(b) and	
and recreational rivers	(c) (16 U.S.C. 1278(b) and (c))	
designated as components or		
potential components of the		
National Wild and Scenic Rivers		
System (NWSRS) from the effects		
of construction or development.		

# 1. Is your project within proximity of a NWSRS river?

✓ No

Yes, the project is in proximity of a Designated Wild and Scenic River or Study Wild and Scenic River.

Yes, the project is in proximity of a Nationwide Rivers Inventory (NRI) River.

### **Screen Summary**

# **Compliance Determination**

This project is not within proximity of a NWSRS river. The project is located 105,382 feet from the nearest Wild and Scenic River. The project is in compliance with the Wild and Scenic Rivers Act.

## **Supporting documentation**

# PR-SBF-05211 W S Rivers.pdf

Are formal compliance steps or mitigation required?

Yes

# **Environmental Justice**

General requirements	Legislation	Regulation
Determine if the project	Executive Order 12898	
creates adverse environmental		
impacts upon a low-income or		
minority community. If it		
does, engage the community		
in meaningful participation		
about mitigating the impacts		
or move the project.		

HUD strongly encourages starting the Environmental Justice analysis only after all other laws and authorities, including Environmental Assessment factors if necessary, have been completed.

1. Were any adverse environmental impacts identified in any other compliance review portion of this project's total environmental review?

Yes



Based on the response, the review is in compliance with this section.

# **Screen Summary**

## **Compliance Determination**

No adverse environmental impacts were identified in the project's total environmental review. The project is in compliance with Executive Order 12898.

### **Supporting documentation**

Are formal compliance steps or mitigation required?

Yes

√ No



# PR-SBF-05211 W & S Rivers

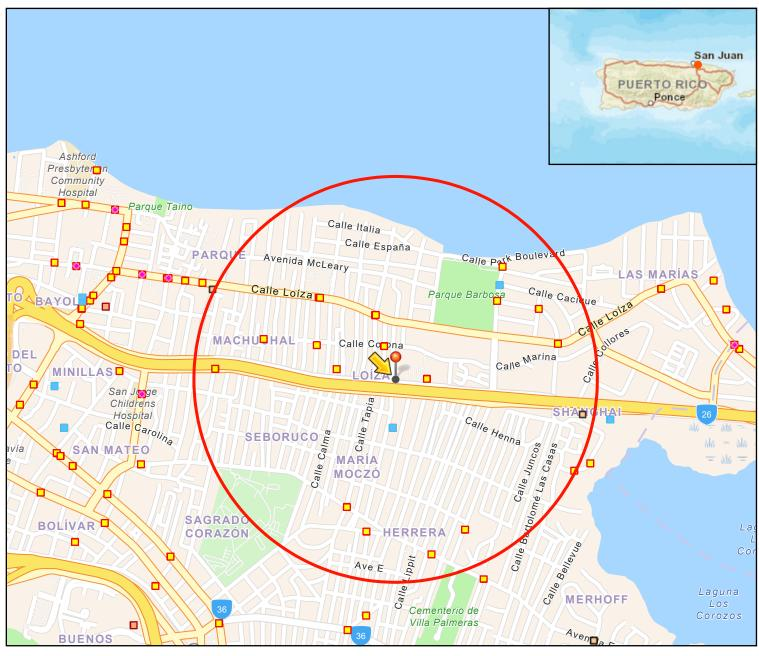


National Wild and Scenic River System

National Park Service




# PR-SBF-05211 Toxics Map



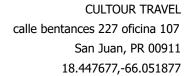
# Legend

- Brownfields
- Hazardous waste
- Air pollution
- Water dischargers
- Toxic releases



**Envirofacts Facility Locations** 

**EPA** 





# PR-SBF-05211 Historic Map



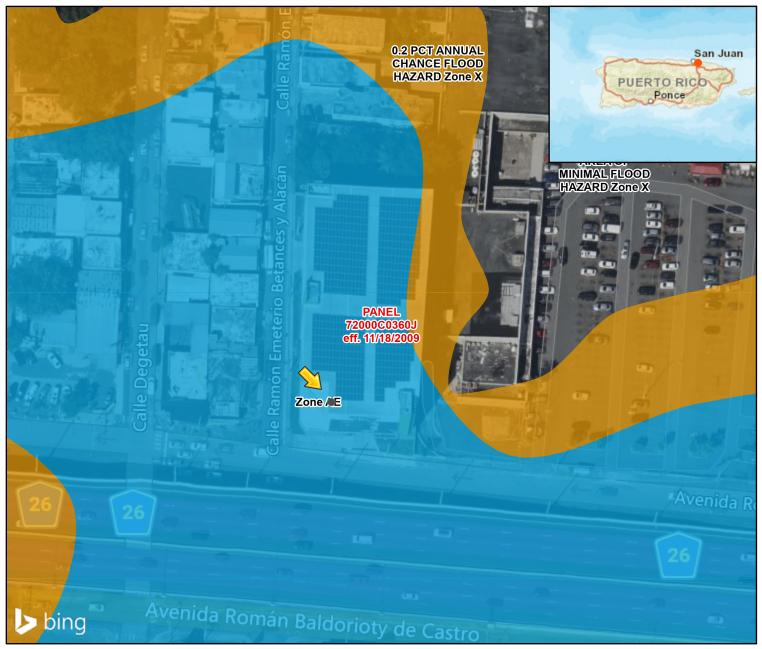
National Register of Historic Places


Local Historic Areas digitized by Horne



CULTOUR TRAVEL calle bentances 227 oficina 107
San Juan, PR 00911
18.447677,-66.051877

# PR-SBF-05211 Flood Map

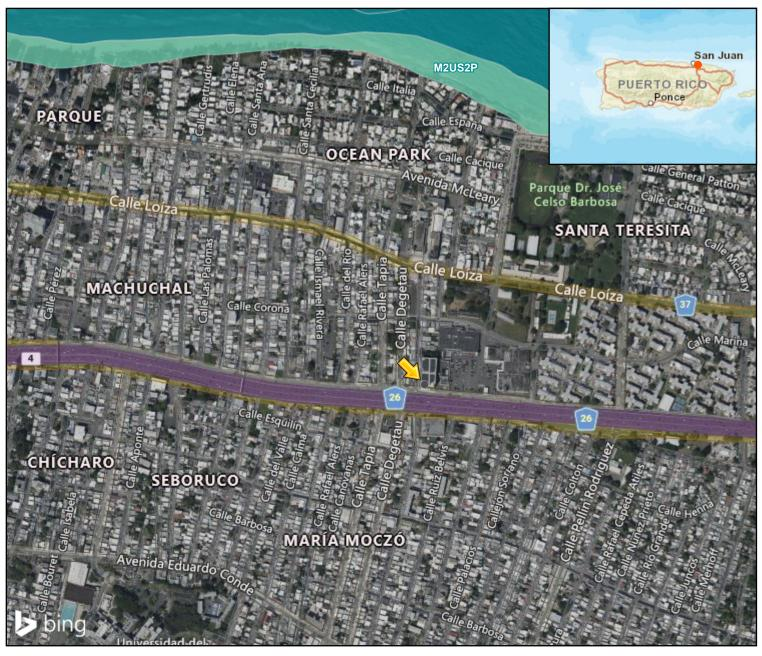




FEMA Flood Zone Panel




# PR-SBF-05211 Wetlands





Estuarine and Marine Deepwater

Estuarine and Marine Wetland

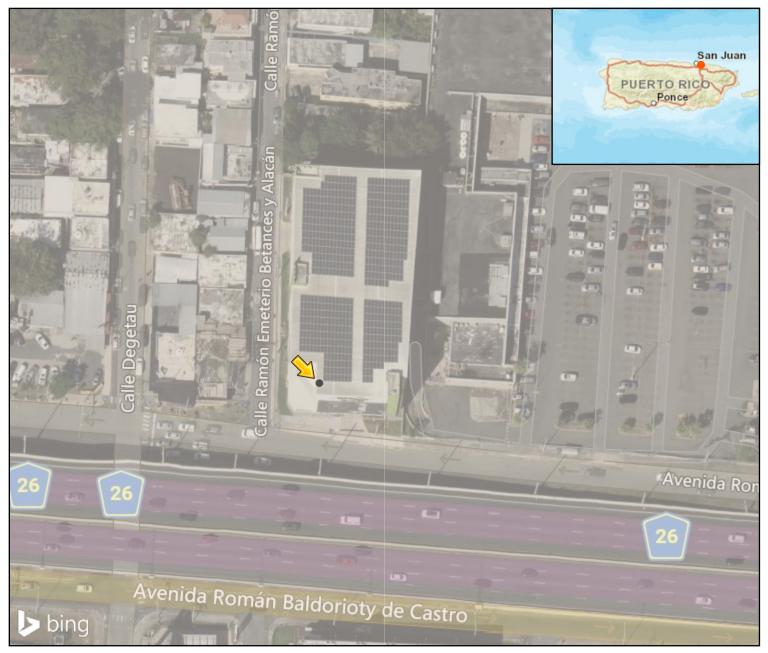


National Wetlands Inventory

U.S. Fish and Wildlife Service




# PR-SBF-05211 Farmlands



Legend

ClassName

Not Prime Farmland



USGS USA Soils

Farmland dataset



# PR-SBF-05211 Endangered



**Endangered Species Habitat** 

U.S. Fish and Wildlife Service



# PR-SBF-05211 CZM



Coastal Zone Management Act



# PR-SBF-05211 CBRS

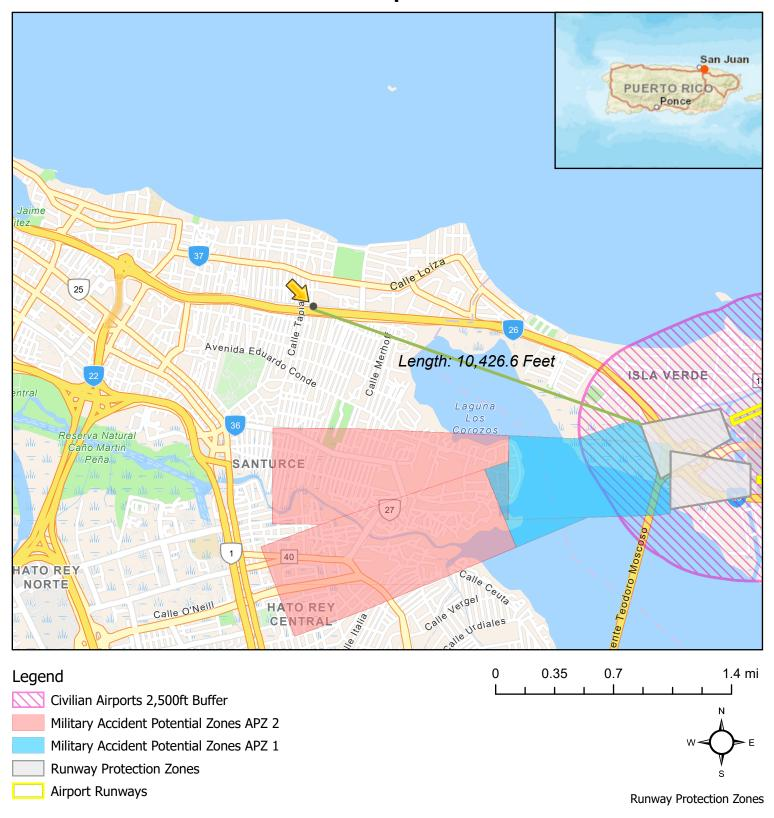


U.S. Fish and Wildlife Service

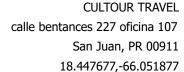
Coastal Barrier Resources Act Program



# PR-SBF-05211 Airports



Major Civil and Military Airports

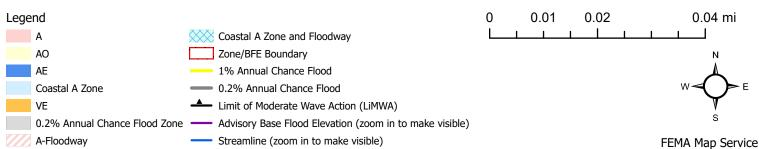




AE-Floodway

# PR-SBF-05211 ABFE





ABFE 1PCT