Environmental Assessment Determinations and Compliance Findings for HUD-assisted Projects 24 CFR Part 58

Project Information

Project ID: PR-RGRW-04101

Project Name: Luquis Development Group LLC

Responsible Entity: Puerto Rico Department of Housing

Grant Recipient (if different than Responsible Entity): Same as above

State/Local Identifier: Puerto Rico / Vega Baja, PR

Preparer: Patricia Carmenatty

Certifying Officer Name and Title: Permit and Environmental Compliance Officers: Sally Acevedo Cosme, Pedro de León Rodriguez, María T. Torres Bregon, Ivelisse Lorenzo, Angel Gabriel Lopez Guzman, Janette Cambrelen, Santa Ramirez, Limary Vélez Marrero, Juan Carlos Perez Bofill and Monica M. Machuca Rios.

Consultant: Behar Ybarra & Associates LLC

Direct Comments to: Puerto Rico Department of Housing:

(environmentcdba@vivienda.pr.gov)

Project Location:

Carr 155 Km 60 Bo. Pugnado Adentro, Vega Baja, PR 00693

Greenhouse location: latitude 18.384591 longitude -66.418295

Parcel cadastral # 081-000-007-77-000

Description of the Proposed Project [24 CFR 58.32; 40 CFR 1508.25]:

The proposed activities for PR-RGRW-04101 consist of the purchase and installation of a single, 2-tunnel greenhouse and includes a new solar panel system. The greenhouse will be placed above ground and measure 32 feet by 158 feet, and it will be supported with galvanized steel pillars by immersion buried to a depth of 2 feet, so there will be ground disturbance. The water needed for the greenhouses will be provided by an existing water well on the property and the power needed to operate will be provided by built-in solar panels. The project area is located at Carr 155 Km 60, Bo Pugnado Adentro within the

Municipality of Vega Baja. Based on a review of historical aerial imagery, the general area has been used for agricultural purposes for the past 5 years.

The Area of Potential Effect (APE) has been defined as the area potentially impacted by ground disturbing activities related to the installation of the greenhouse. Based on this definition and the nature and scope of the Undertaking, the Program has determined that the direct APE for this project is the location of the greenhouse plus a 15-meter buffer and the visual APE is the viewshed of the proposed project.

A site Map is included in Figure 1, illustrating the location of the greenhouse on the property. Photos of the location are included in the Section 106 documentation, Appendix 1. Refer to Appendix 3 for Site Inspection Report.

Statement of Purpose and Need for the Proposal [40 CFR 1508.9(b)]: The Re-Grow Puerto Rico Urban-Rural Agriculture Program (RGRW) will increase agricultural capacity while promoting and increasing food security island wide. This Program will enhance and expand agricultural production related to economic revitalization and sustainable development activities. This agricultural project associated with the purchase and installation of a single, 2-tunnel greenhouse (32' x 158') are in keeping with the overall objectives of the Economic Development Program.

Existing Conditions and Trends [24 CFR 58.40(a)]:

The existing area where the project will be developed has a moderate slope. The surface is covered with grass and stones. Therefore, there is little to no change in land use associated with these placements.

Funding Information

Grant Number	HUD Program	Funding Amount
B-18-DP-72-0001	Community Planning and	\$11,938,162,230.00
B-17-DP-72-0001	Development (CPD) /	
B-19-DP-78-0002	Community Development	
B-18-DE-72-0001	Block Grant - Disaster	
	Recovery (CDBG-DR)	

Estimated Total HUD Funded Amount: \$149,000.75

Estimated Total Project Cost (HUD and non-HUD funds) [24 CFR 58.32(d)]: \$149,000.75.

Compliance with 24 CFR 58.5 and 58.6 Laws and Authorities

Record below the compliance or conformance determinations for each statute, executive order, or regulation. Provide credible, traceable, and supportive source documentation for each authority. Where applicable, complete the necessary reviews or consultations and obtain or note applicable permits of approvals. Clearly note citations, dates/names/titles of contacts, and page references. Attach additional documentation as appropriate.

Compliance Factors: Statutes, Executive Orders, and Regulations listed at 24 CFR §58.5 and §58.6	Are formal compliance steps or mitigation required	Compliance determinations
STATUTES, EXECUTIVE ORDERS,	AND REGULATION	ONS LISTED AT 24 CFR 58.6
Airport Hazards 24 CFR Part 51 Subpart D	Yes No	This project is the purchase and installation of a single, 2-tunnel greenhouse (32' x 158') and a new solar panel system will have no impact on any Airports. The site is located 113,753 feet from the nearest major civil airport (Fernando Luis Ribas Dominicci in San Juan) and 145,861 feet from the nearest military airport (Luis Muñoz Marín International Airport in San Juan). This topic is in compliance with the HUD's Airport Hazard regulations without further evaluation. See the attached Airport map Runway Protection Zone, Figure 2.
Coastal Barrier Resources Coastal Barrier Resources Act, as amended by the Coastal Barrier Improvement Act of 1990 [16 USC 3501]	Yes No	This project is not located in a CBRS Unit. The project is located 26,355 feet southeast of the nearest Coastal Barrier Resource System, PR-83. Therefore, this project has no potential to impact a CBRS Unit and is in compliance with the Coastal Barrier Resources Act. See the attached CBRS map, Figure 3.
Flood Insurance Flood Disaster Protection Act of 1973 and National	Yes No	The project is located in a Zone X, Panel 72000C0295H, 4/19/2005 on the FEMA FIRM. The project does not require flood

Flood Insurance Reform Act of 1994 [42 USC 4001-4128 and 42 USC 5154a]		insurance or is excepted from flood insurance. See attached Flood Map, Figure 4. The project is in compliance with the Flood Insurance without further evaluation.
STATUTES, EXECUTIVE ORDERS,	AND REGULATI	ONS LISTED AT 24 CFR 58.5
Clean Air Clean Air Act, as amended, particularly section 176(c) & (d); 40 CFR Parts 6, 51, 93	Yes No	This project consists of the purchase and installation of a single, 2-tunnel greenhouse (32' x 158') and a new solar panel system for an agricultural site and is not located in a nonattainment municipality of Puerto Rico (Arecibo, Bayamón, Cataño, Guaynabo, Salinas, San Juan, Toa Baja). The installation and operation of this project will have no impact and is in compliance with the Clean Air Act without further evaluation. See attached published list of Puerto Rico Nonattainment/Maintenance Status for each country by year for all criteria pollutants in Appendix 2.
Coastal Zone Management Coastal Zone Management Act, sections 307(c) & (d)	Yes No	The project is located 22,086 feet from the nearest Coastal Zone Management Area and does not affect a Coastal Zone as defined in the state Coastal management Plan. The project is in compliance with the Coastal Zone Management Act. See the attached CZMA map, Figure 5.
Contamination and Toxic Substances 24 CFR Part 58.5(i)(2)	Yes No	This project consists of the purchase and installation of a single, 2-tunnel greenhouse (32' x 158') and a new solar panel system for an agricultural project. On-site or nearby toxic, hazardous, or radioactive substances that could affect the health and safety of project occupants or conflict with the intended use of the property were not found. There are no sites of environmental concern identified within 3,000 feet near the greenhouse location.

		The project is in compliance with contamination and toxic substances requirements. See attached Toxics Map, Figure 6.
Endangered Species Act of 1973, particularly section 7; 50 CFR Part 402	Yes No	After reviewing data from the United States Fish and Wildlife Service (USFWS) Information and Planning Consultation (IPaC) and the Puerto Rico Department of Natural and Environmental Resources (DNER) database, the PR boa (Chilabothrus inornatus) could be found in the project area. The scope of work includes continued agricultural use of the property with no intention of cutting down trees or altering the general area where the greenhouse will be installed, and it has been maintained that way for agricultural purposes. The nature of the project, scope of work, information available, a careful analysis of the IpaC, the Puerto Rico Boa conservation measures, the Caribbean Dkey in the US Fish and Wildlife Service's online IPaC application, and the observations during the field visit on September 4, 2023, were used to evaluate the potential impacts to federally listed species from this project. Based on that information and the answer inputted into the Dkey, it was determined that the proposed action will have "No Effect" determination on the Puerto Rican Boa. The project is 44,636 feet from the nearest final endangered species critical habitat. Therefore, the project has no critical habitats in the area. If a Puerto Rican Boa is found in the project activity site, work shall cease until the Boa moves off on its own. If the Boa does not move off, the Construction Manager shall contact the Puerto Rico Department of Natural and

		Environmental Resources and ask for them to relocate the Boa. As established by the USFWS Puerto Rican Boa Conservation Measures Guideline. https://ipac.ecosphere.fws.gov/guideline/design/population/156/office/41430.pdf This project is in compliance with the Endangered Species Act. See attached "No Effect" Memo and supporting documents in Appendix 4. See attached Endangered Species map, Figure 7.
Explosive and Flammable Hazards 24 CFR Part 51 Subpart C	Yes No	This project consists of the purchase and installation of a single, 2-tunnel greenhouse (32' x 158') and a new solar panel system and does not include development, construction or rehabilitation that will increase residential density. This project is in compliance with Explosive and Flammable hazards without further evaluation.
Farmlands Protection Farmland Protection Policy Act of 1981, particularly sections 1504(b) and 1541; 7 CFR Part 658	Yes No	This project does not include any activities that could potentially convert agricultural land to non-agricultural use. The project activities will occur in an area designated as Farmland of statewide importance. The scope of work includes the installation and construction of a greenhouse, and this is a construction limited to on-farm structures needed for farm operations. The project is in compliance with the Farmland Protection Policy Act. See the attached Farmlands map, Figure 8.
Floodplain Management Executive Order 11988, particularly section 2(a); 24 CFR Part 55	Yes No	The project is located in a Zone X, Panel 72000C0295H, 4/19/2005 (Figure 4). The site is not located in a Preliminary Firm or an Advisory Base Flood Elevation special flood hazard area. The project is in compliance with Executive Order 11988. See attached ABFE Map (Figure 9).

Historic Preservation	Yes No	The site was visited on September 13,
National Historic Preservation Act of 1966, particularly sections 106 and 110; 36 CFR Part 800		2023, by SOI-qualified archaeologist. Based on this definition and the nature and scope of the undertaking, the APE has been defined as the area potentially affected by ground-disturbing activities related to installation of the greenhouse. Documentation with photographs and maps was subsequently submitted to SHPO (attached Appendix 1). In a response from PR SHPO dated November 28, 2023, SHPO concurred with a finding of No Historic Properties Affected within the project's Area of Potential Effects (see attached Appendix 1). The property is not considered historic or contributing to an historic district (See attached Historic map, Figure 10). Therefore, this activity is in compliance with Historic Preservation.
Noise Abatement and Control Noise Control Act of 1972, as amended by the Quiet Communities Act of 1978; 24 CFR Part 51 Subpart B	Yes No	This project consists of the purchase and installation of a single, 2-tunnel greenhouse (32' x 158') and a new solar panel system for an agricultural site. The project does not include new construction for residential use or rehabilitation of an existing residential property. The site is rural in nature and there will be no impact to or from the surrounding area from a noise perspective. This topic is in compliance with Noise abatement and Control without further evaluation.
Sole Source Aquifers Safe Drinking Water Act of 1974, as amended, particularly section 1424(e); 40 CFR Part 149	Yes No	There are no EPA sole source aquifers in Puerto Rico. The project is in compliance with Sole Source aquifers without further evaluation.
Wetlands Protection	Yes No	The Hicatea creek is 403 feet from where the greenhouse is installed. There is no wetland in the Area of Potential Effect of

Executive Order 11990, particularly sections 2 and 5		the project, therefore, no wetland will be affected by the project undertaking. The project is in compliance with Executive Order 11990. See the attached Wetlands map, Figure 11.
Wild and Scenic Rivers Wild and Scenic Rivers Act of 1968, particularly section 7(b) and (c)	Yes No	This project is not within proximity of the NWSRS river. The project is located 219,891 feet from the nearest Wild and Scenic River. The project is in compliance with the Wild and Scenic Rivers Act. See Map, Figure 12.
ENVIRONMENTAL JUSTICE		
Environmental Justice Executive Order 12898	Yes No	Based on the scope of work for this project, there will be no additional impact on low-income or minority residents. This proposed activity will not have a negative impact on Environmental Justice. Therefore, the proposed activity complies with this section.

Environmental Assessment Factors [24 CFR 58.40; Ref. 40 CFR 1508.8 &1508.27] Recorded below is the qualitative and quantitative significance of the effects of the proposal on the character, features and resources of the project area. Each factor has been evaluated and documented as appropriate and in proportion to its relevance to the proposed action. Verifiable source documentation has been provided and described in support of each determination, as appropriate. Credible, traceable and supportive source documentation for each authority has been provided. Where applicable, the necessary reviews or consultations have been completed and applicable permits of approvals have been obtained or noted. Citations, dates/names/titles of contacts, and page references are clear. Additional documentation is attached, as appropriate. **All conditions, attenuation or mitigation measures have been clearly identified.**

Impact Codes: Use an impact code from the following list to make the determination of impact for each factor.

- (1) Minor beneficial impact
- (2) No impact anticipated
- (3) Minor Adverse Impact May require mitigation
- **(4)** Significant or potentially significant impact requiring avoidance or modification which may require an Environmental Impact Statement.

Environmental	Impact	
Assessment Factor	Code	Impact Evaluation
LAND DEVELOPM	ENT	
Conformance with Plans / Compatible Land Use and Zoning / Scale and Urban Design	2	The proposed action is continued agricultural use of property which is compatible with a zoning code of A-P (Productive Agricultural) and existing land use of SREP-A (Specially Protected Rustic Land-Agricultural). There is no urban design associated with this rural, agricultural site.
Soil Suitability/ Slope/ Erosion/ Drainage/ Storm Water Runoff	2	The soil is currently being used for agriculture purposes. There is no change in land use since the land will continue to be used to agriculture purposes. The soil in the project area has been classified as Naranjo clay, 12 to 20 percent slopes (NaD). The Naranjo series consists of deep, well-drained soils that are calcareous and moderately permeable. These soils are on foot slopes and low hills. The landslide data indicates low landslide susceptibility; therefore, no erosion is expected to occur from this project. The project will not affect the drainage in the area. There will be no additional runoff associated with the project. See Landslide Susceptibility Map, Figure 13.
Hazards and Nuisances including Site Safety and Noise	2	There are no specific environmental hazards that have been identified for this site. The site is not in a high Noise Level area, nor will the project generate any additional noise. Additionally, the project does not include housing or such to where inhabitants would be affected.
Energy Consumption	2	The project consists of the purchase and installation of a single, 2-tunnel greenhouse (32' x 158') and a new solar panel system on an existing agricultural farm. The power needed to operate will be provided by built-in solar panels.
Environmental Assessment Factor	Impact Code	Impact Evaluation
SOCIOECONOMI	С	'

Employment and Income Patterns	2	The project will result in short-term benefit to employment when contractors are hired for the construction of the greenhouse. After construction, there may be a net positive benefit for the farm, a small business receiving this funding for economic development recovery purposes, which will aid in the continued operations of the intended use of the farm which products will be used by Puerto Rico population. The project is not anticipated to have a significant impact on Employment and Income Patterns, however, the project may help restore employment opportunities and income patterns.
Demographic Character Changes, Displacement	2	The proposed project will not alter the demographic characteristics of Vega Baja, PR. The applicant is already located at this location and the project will provide opportunities for the continuous agricultural growth of the business.
Environmental Justice	2	 In the project area within a one-mile radius: The people of color are 98% compared to PR average of 96% 75% of the people are low income compared to PR average of 70% 11% of the people are unemployed compared to PR average of 15% The proposed activities of the installation of the greenhouse will have a positive impact on creating jobs for local people. Therefore, the proposed activity complies with this section. See EJScreen Report in Appendix 3.

Environmental Assessment Factor	Impact Code	Impact Evaluation
COMMUNITY FAC	CILITIES AN	ND SERVICES
Educational and Cultural Facilities	2	The project consists of the purchase and installation of a single, 2-tunnel greenhouse (32' x 158') and a new solar panel system for an agricultural site and will have no impact on educational and cultural facilities.

Commercial Facilities	2	The proposed project may aid in restoring the demand for local commercial services; however, not to the point of putting undue pressure on commercial facilities.
Health Care and Social Services	2	The project consists of the purchase and installation of a single, 2-tunnel greenhouse (32' x 158') and a new solar panel system for an agricultural site and will have no impact on Health Care and Social Services.
Solid Waste Disposal / Recycling	2	The proposed project will have no impact on Solid Waste Disposal / Recycling services. The products and by-products are agricultural, and any waste would be biodegradable. The remaining construction solid waste materials would be collected for transport to the local landfill.
Wastewater / Sanitary Sewers	2	The installation of the greenhouse will not produce any wastewater. Based on the scope of work is not expected to result in significant changes in wastewater or sanitary sewer generation. The proposed project will have no impact on Wastewater / Sanitary Sewers.
Water Supply	2	The proposed project will not require an additional water supply. No new connections will be provided for municipal potable water. The water needed for the greenhouses will be provided by an existing water well on the property. The proposed project will have no impact on the water supply.
Public Safety - Police, Fire and Emergency Medical	2	The project consists of the purchase and installation of a single, 2-tunnel greenhouse (32' x 158') and a new solar panel system for an agricultural site and will have no impact on Public Safety.
Parks, Open Space and Recreation	2	The proposed project will have no impact on Parks, Open Space and Recreation. The property being used is agricultural and it will continue as agricultural use.
Transportation and Accessibility	2	The project consists of the purchase and installation of a single, 2-tunnel greenhouse (32' x 158') and a new solar panel system for an agricultural site and will have no impact on transportation and accessibility.

Environmental Assessment Factor	Impact Code	Impact Evaluation
NATURAL FEATURES		
Unique Natural Features, Water Resources	2	The proposed project will be situated on previous agriculture property and will have no impact on unique natural features or water resources.
Vegetation, Wildlife	2	The proposed project will occur on land previously used for agricultural purposes and will continue in that capacity. There may be wildlife attracted to the greenhouse but no negative impact on wildlife.
Climate Change	2	The Re-Grow Program proposed project aims to increase resiliency in the agricultural industry to prepare for future climate related disasters. The project will not contribute to climate change and will provide a minor net benefit by allowing for increased food production.
		In terms of the project's susceptibility to climate change, the agricultural components may encounter challenges due to the potential impact of drought conditions.

Additional Studies Performed: Not applicable.

Field Inspection (Date and completed by): September 4, 2023 by Danally Cruz and September 13, 2023 by Jaqueline Lopez, SOI-Qualified Archaeologist

List of Sources, Agencies and Persons Consulted [40 CFR 1508.9(b)]:

FAA, National Plan for Integrated Airport Systems: www.faa.gov/airports/planning_capacity/npias/reports/NPIAS-Report-2017-2021-Appendix-B-Part6.pdf

John H. Chafee Coastal Barrier Resources System, Puerto Rico map. www.fws.gov/CBRA/Maps/Locator/PR.pdf

National Park Service, National Registry of Natural Landmarks. www.nature.nps.gov/nnl/docs/NNLRegistry.pdf

US Fish and Wildlife Service, Wild and Scenic Rivers – correspondence to Agency on October 16, 2018

National Wild and Scenic Rivers System: www.rivers.gov/puerto-rico.php

Puerto Rico Community Development Block Grant Disaster Recovery Action Plan, July 2018. www.cdbg-dr.pr.gov/en/action-plan/

Programmatic Agreement among the Federal Emergency Management Agency, the Puerto Rico State Historic Preservation Office and the Central Office for Recovery, Reconstruction and Resilience – amended to include the Puerto Rico Department of Housing.

Sierra Research for Office of Mobile Sources. US Environmental Protection Agency. Report No. SR93-03-02, Evaluation of Methodologies to Estimate Nonroad Mobile Source Usage, March 19, 1993: http://nepis.epa.gov/Exe/ZyPURL.cgi?Dockey=9100UR51.txt

US Environmental Protection Agency, National Ambient Air Quality Standards, Nonattainment Areas for Criteria Pollutants (Green Book): www3.epa.gov/airquality/greenbook/anayo_pr.html

US EPA, Environmental Topics, Air Topics: www.epa.gov/environmental-topics/air-topics

US Fish and Wildlife Service, Environmental Conservation Online System: https://ecos.fws.gov/ecp0/reports/species-listed-by-state-report?state=PR&status=listed

Federal Emergency Management Agency, Flood Mapping Service: https://msc.fema.gov/portal/home (compilation of numerous maps)

Puerto Rico Planning Board, Communication regarding Floodplain Management, November 29, 2018.

US Fish and Wildlife Service, National Wetlands Inventory: www.fws.gov/wetlands/data/mapper.html (compilation of numerous maps)

US Army Corps of Engineers, Jacksonville District, Antilles Section, Communication regarding Wetlands Management, November 13, 2018.

Puerto Rico Coastal Zone Management Program Plan, September 2009.

Puerto Rico Planning Board, Communication regarding Coastal Zone Management, November 16, 2018 (No response).

US EPA, Sole Source Aquifers. Esri HERE, Garmin, NOAA, USGS, EPA.

US Fish and Wildlife Service, Caribbean Ecological Services Field Office. E-mail communication regarding October 23, 2018 letter on Threatened and Endangered Species and Critical Habitats.

NOAA Fisheries / National Marine Fisheries Service, NEPA Coordinator Southeast Regional Office. Communication on October 16, 2018 regarding designated critical habitat. (No response).

US Geological Survey, Data Release of May Showing Concentration of Landslides Caused by Hurricane Maria, https://doi:10.5066/F7JD4VRF

List of Permits Obtained: None.

Public Outreach [24 CFR 58.43]: The recovery process has seen significant proactive involvement from the local community. Puerto Rico Department of Agriculture has worked closely with the agricultural community. This project will include a FONSI/NOI-RROF in compliance with NEPA regulations for HUD.

Cumulative Impact Analysis [24 CFR 58.32]: In accordance with 24 CFR 58.32 (Aggregation), there are no cumulative impacts associated with the purchase and installation of a single, 2-tunnel greenhouse (32' x 158') and a new solar panel system for an agricultural site.

Alternatives [24 CFR 58.40(e); 40 CFR 1508.9]

The Regrow Program purpose is to enhance and expand agricultural production related to economic revitalization and sustainable development activities while promoting and increasing food security island wide. The "Alternative" action would mean that the applicant would consider other locations for the greenhouse. However, other locations may result in tree clearing prior to construction and/or need to fill in some steep area. Any option that requires going off-site would not contribute to the improvement and growth of agricultural production or enable economic development for this applicant.

No Action Alternative [24 CFR 58.40(e)]:

The 'No-Action' alternative would mean that the applicant would not receive federal funding to provide the purchase and installation of a single, 2-tunnel greenhouse (32' x 158') and a new solar panel system for an agricultural site which would inhibit the economic growth opportunity that the applicant would not otherwise have under the PRDOH Re-Grow Puerto Rico program. As a result, these owners may not be able to experience the growth needed to recover and expand their agriculture activities. A provision of the grant allows for economic development for businesses. The No-Action alternative would not allow for the economic development for this applicant.

Summary of Findings and Conclusions: The proposed activity has been found to not have any adverse effects on the environmental nor is there the requirement for further consultation with any agency. There are no environmental review topics addressed that result in the need for formal compliance steps or the requirement for mitigation.

Mitigation Measures and Conditions [40 CFR 1505.2(c)]

Summarize below all mitigation measures adopted by the Responsible Entity to reduce, avoid, or eliminate adverse environmental impacts and to avoid non-compliance or non-conformance with the above-listed authorities and factors. These measures/conditions must be incorporated into project contracts, development agreements, and other relevant documents. The staff responsible for implementing and monitoring mitigation measures should be clearly identified in the mitigation plan.

Law, Authority, or Factor	Mitigation Measure
Soil Suitability/ Slope/ Erosion/ Drainage/ Storm Water Runoff	Soil suitability will be assessed prior to construction. Contractors will be required to use BMPs during construction if erosion impacts occur. The construction manager must investigate if a DNER authorization is required for any land alteration associated with the proposed project activities.
Endangered Species Endangered Species Act of 1973, particularly section 7; 50 CFR Part 402	If a Puerto Rican Boa is found in the project activity site, work shall cease until the Boa moves off on its own. If the Boa does not move off, the Construction Manager shall contact the Puerto Rico Department of Natural and Environmental Resources and ask for them to relocate the Boa.

Determination:
Finding of No Significant Impact [24 CFR 58.40(g)(1); 40 CFR 1508.27]
The project will not result in a significant impact on the quality of the human environment.
Finding of Significant Impact [24 CFR 58.40(g)(2); 40 CFR 1508.27]
The project may significantly affect the quality of the human environment.
Preparer Signature:
Name/Title/Organization:Patricia Carmenatty / Environmental Specialist/ Behar Ybarra & Associates LLC_
Certifying Officer Signature:Date: February 12, 2024
Name/Title: Sally Z. Acevedo Cosme- Permits and Environmental Compliance Specialist

This original, signed document and related supporting material must be retained on file by the Responsible Entity in an Environmental Review Record (ERR) for the activity/project (ref: 24 CFR Part 58.38) and in accordance with recordkeeping requirements for the HUD program(s).



Figures



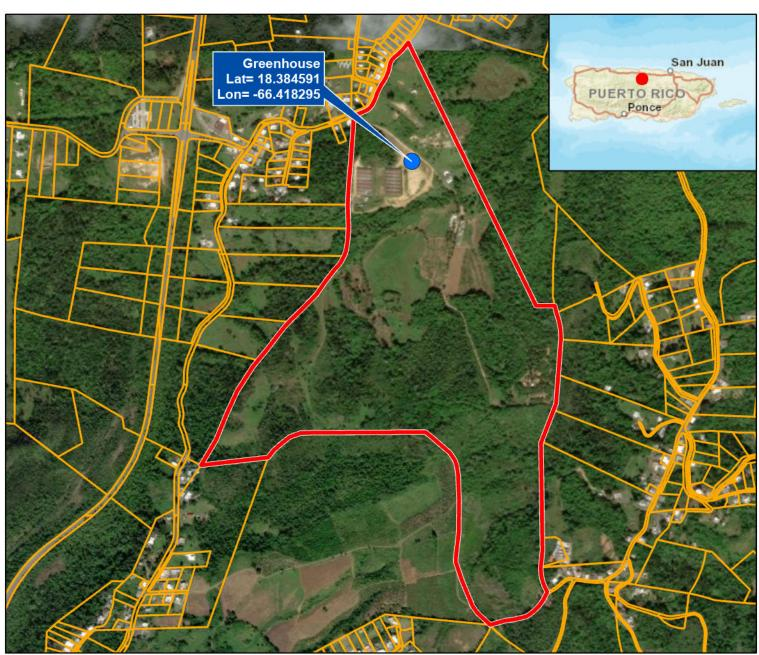
Figure 1

Location: Aerial Map

Puerto Rico Department of Housing ReGrow

Application ID: PR-RGRW-04101

Luquis Development Group LLC Carr 155 Km 60 Bo Pugnado Adentro Vega Baja PR 00693 Catastro: 081-000-007-77 Lat: 18.384591, Lon: -66.418295



Legend



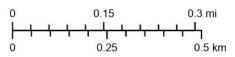
PR-RGRW-04101



PR-RGRW-04101 Parcel



CRIM Parcels



Service Layer Credits: World Imagery: Maxar World Street Map: Esri, HERE, Garmin, NGA, USGS and Google Earth

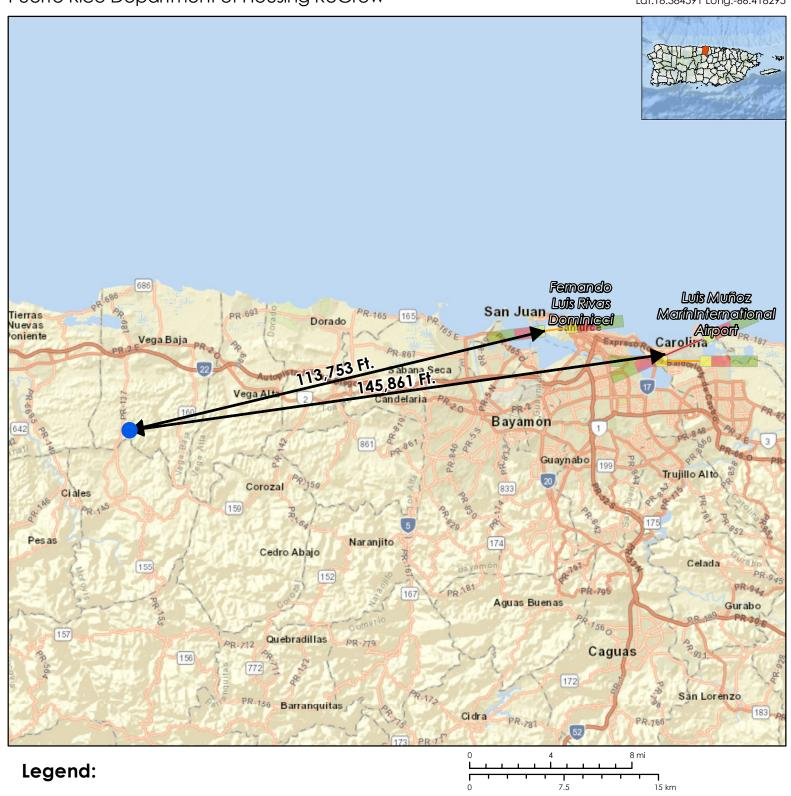


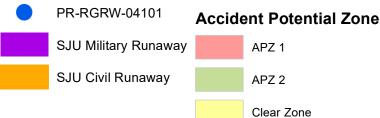
Source

Centro de Recaudación de Ingresos Municipales (CRIM) https://catastro.crimpr.net/cdprpc/

Figure 2: Airports Map Puerto Rico Department of Housing ReGrow

LuquiDevelopment Group LLC Carr. 155 Km. 60 Bo. Pugnado Adentro Vega Baja, PR 00693 Catastro:081-000-007-77 Lat:18.384591 Long:-66.418295





Service Layer Credits: Sources: Esri, HERE, DeLorme, USGS, Intermap, increment P Corp., NRCAN, Esri Japan, METI, Esri China (Hong Kong), Esri (Thailand), MapmyIndia, © OpenStreetMap contributors, and the GIS User Community Esri, Garmin, GEBCO, NOAA NGDC, and other contributors

Federal Aviation Administration (FAA) https://adds-faa.opendata.arcgis.com/

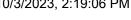


1:300,000



Figure 3 PR-RGRW-04101 CBRS





☐ CBRS Map Panels


PR-RGRW-04101

CBRS Units

Otherwise Protected Area

System Unit





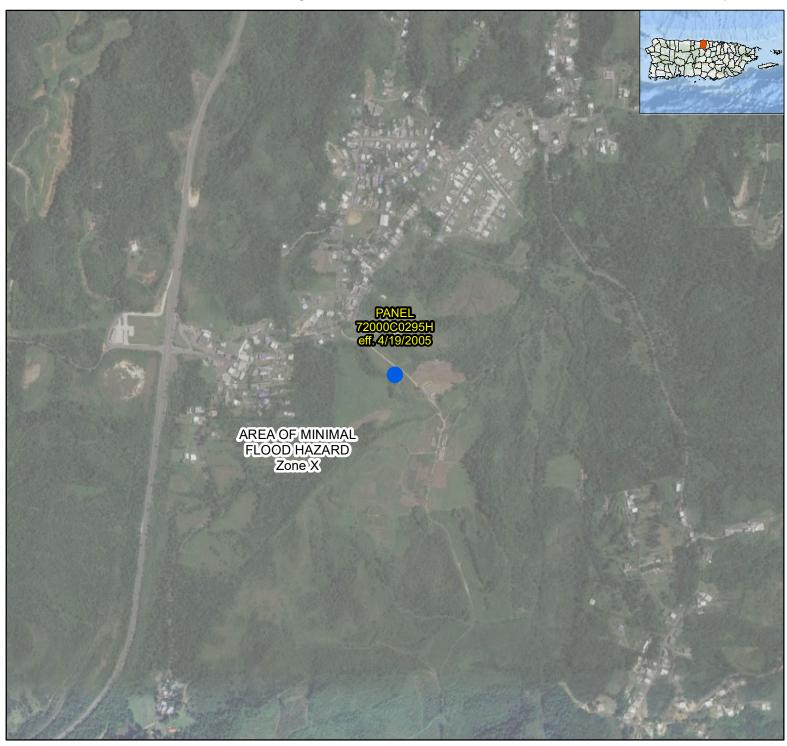
Source

U.S. Fish and Wildlife Service (FWS): https://www.fws.gov/program/coastal-barrier-resources-act

Figure 4: Flood Insurance Rate Map

Puerto Rico Department of Housing ReGrow

LuquiDevelopment Group LLC Carr. 155 Km. 60 Bo. Pugnado Adentro Vega Baja, PR 00693 Catastro:081-000-007-77 Lat:18.384591 Long:-66.418295



Legend:



PR-RGRW-04101



Area of Minimal Flood Hazard-Zone X Zone X



FIRM Panel



Service Layer Credits: Esri, Garmin, GEBCO, NOAA NGDC, and other contributors



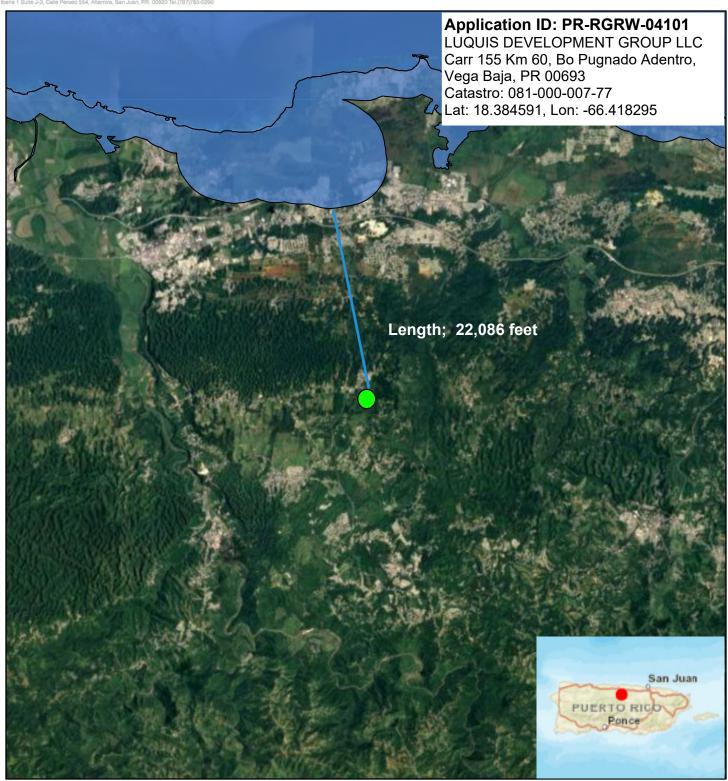
Source

Federal Emergency Management Agency (FEMA) https://msc.fema.gov/portal/home

1:10,000



Figure 5 PR-RGRW-04101 CZM




10/3/2023, 2:35:34 PM



PR CoastalZoneMAnagementActBoundary



PR-RGRW-04101

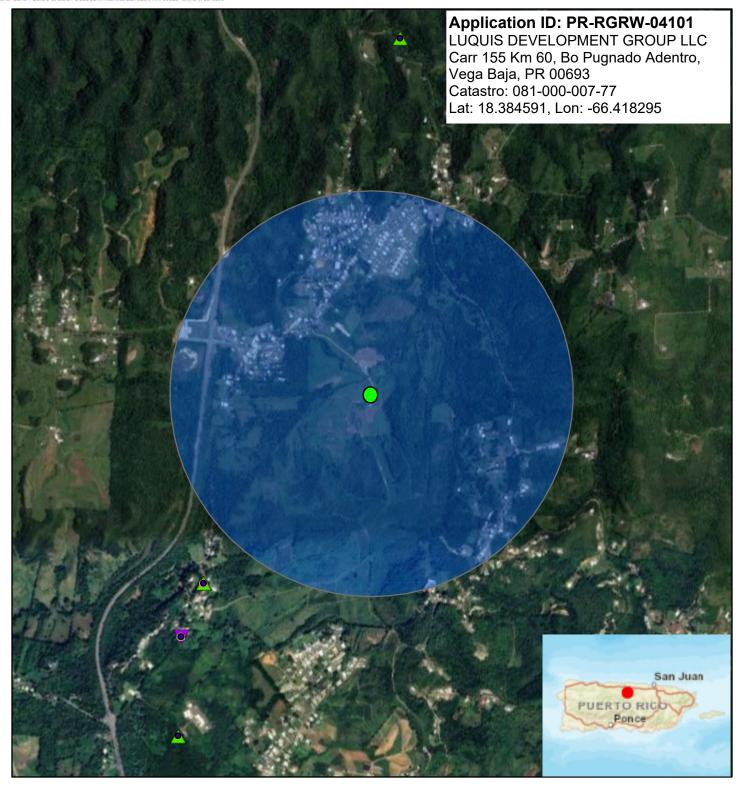


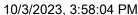
Source

National Oceanic and Atmospheric Administration (NOAA) NOAA Office for Coastal Management (NOAA/OCM) https://www.fisheries.noaa.gov/inport/item/53132



Figure 6 PR-RGRW-04101 Toxic








- FACILITY INTERESTS
- ICIS
- NCDB



RCRA INACTIVE

V TRI

PR-RGRW-04101

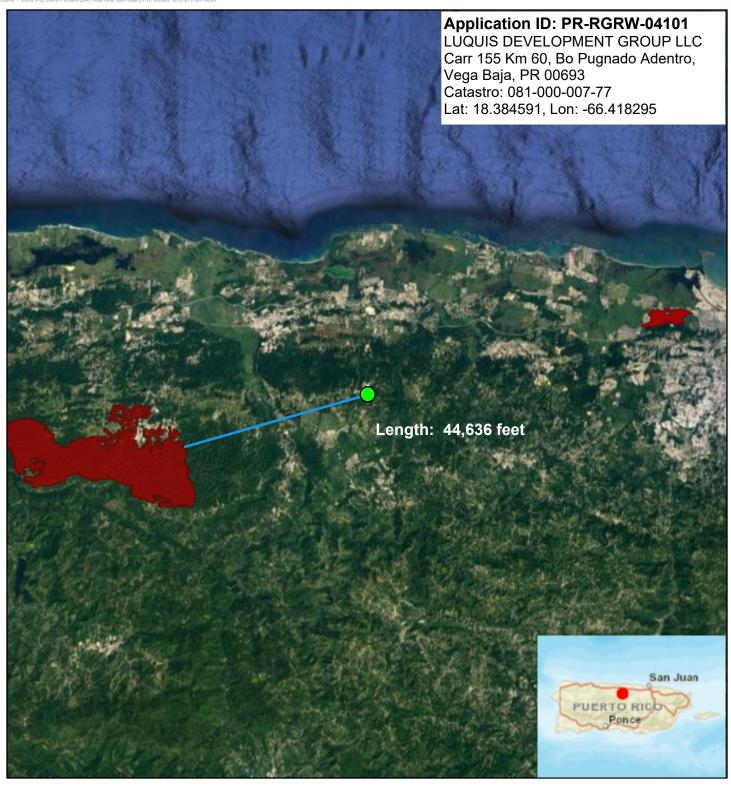


Source

U.S. Environmental Protection Agency (EPA) Facility Registry Service (FRS) https://www.epa.gov/frs



Figure 7 PR-RGRW-04101 Endangered Species



10/3/2023, 3:10:44 PM

Critical Habitat for Threatened & Endangered Species




Final



USFWS Critical Habitat - Final



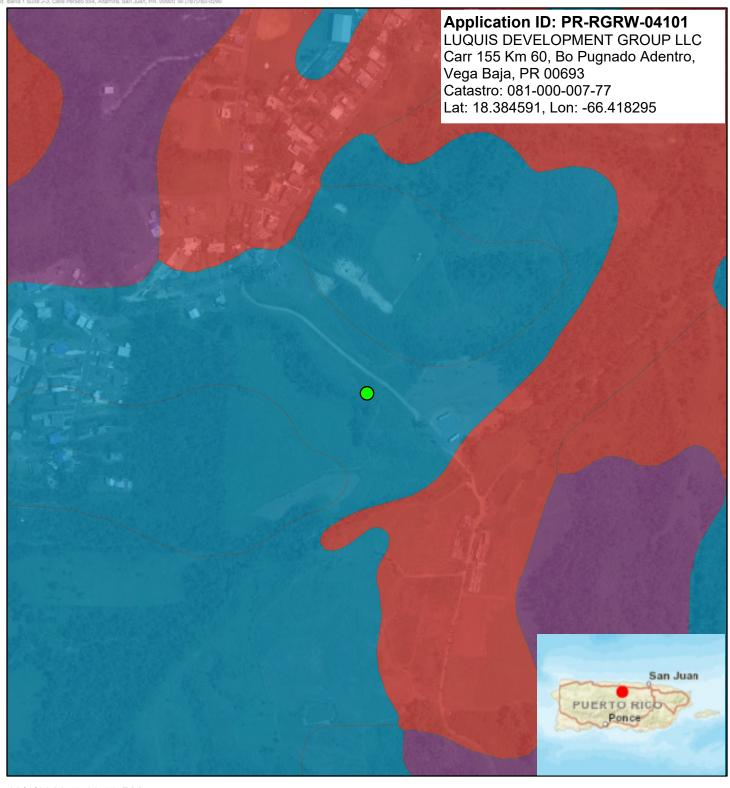


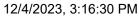


National Oceanic and Atmospheric Administration (NOAA) Office of Response and Restoration https://response.restoration.noaa.gov/



Figure 8 PR-RGRW-04101 Farmland






Farmland Protection

All areas are prime farmland

Farmland of statewide importance

Not prime farmland
PR-RGRW-04101



Source

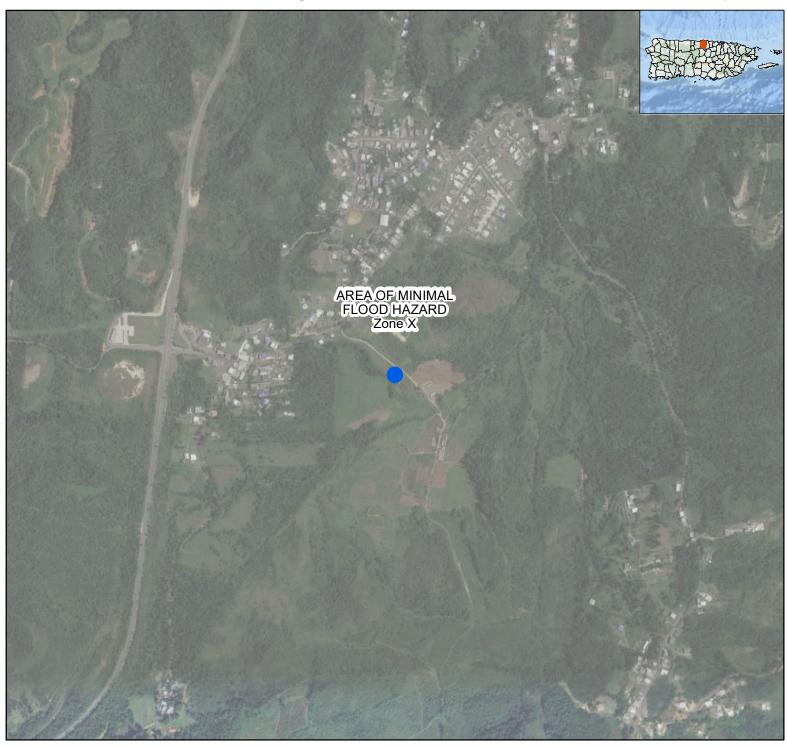
Natural Resources Conservation Service (NRCS) Gridded Soil Survey Geographic Database (gSSURGO) https://data.nal.usda.gov/dataset/soil-survey-geographic-database-ssurgo



Figure 9: Advisory Base Flood Elevation Map

Puerto Rico Department of Housing ReGrow

LuquiDevelopment Group LLC Carr. 155 Km. 60 Bo. Pugnado Adentro Vega Baja, PR 00693 Catastro:081-000-007-77 Lat:18.384591 Long:-66.418295



Legend:



PR-RGRW-04101



Area of Minimal Flood Hazard Zone X



Service Layer Credits: Esri, Garmin, GEBCO, NOAA NGDC, and

Source

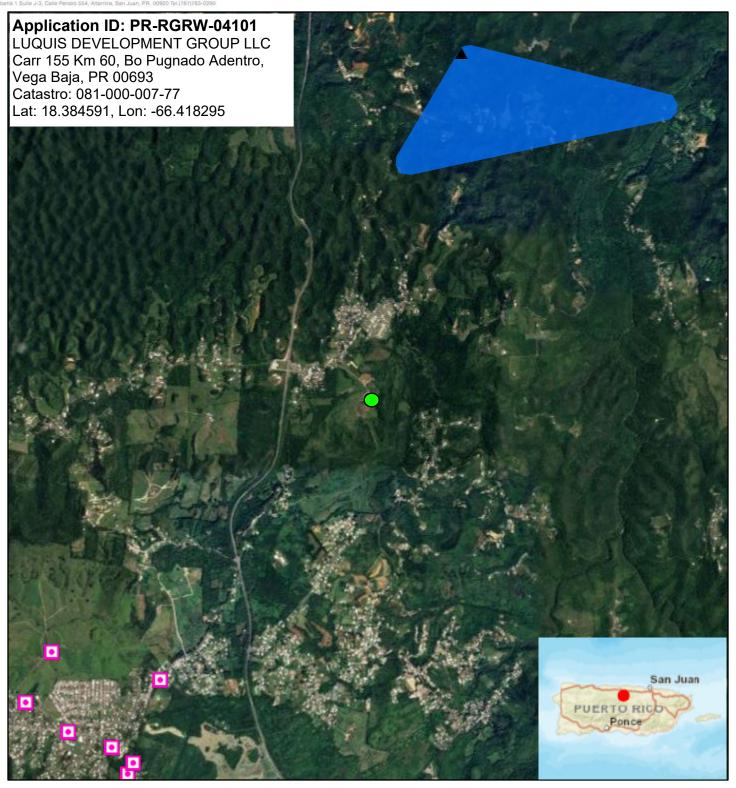
Federal Emergency Management Agency (FEMA) FEMA's National Flood Hazard Layer https://www.fema.gov/flood-maps/national-flood-hazard-layer



1:10,000



Figure 10 PR-RGRW-04101 Historic Preservation




10/3/2023, 3:39:31 PM



- Cultural_Resourses Cultural Value Places
- Cultural_Resourses Archeological Resourses





Source

National Park Service (NPS) - National Register of Historic Places (NRHP) https://www.nps.gov/subjects/nationalregister/index.htm State Historic Preservation Office (SHPO) https://oech.pr.gov/Pages/default.aspx



Figure 11 PR-RGRW-04101 Wetland



12/4/2023, 3:19:58 PM


WETLANDS - National Wetlands Inventory



Hidrografia - Oficina Plan de Agua







Source

U.S. Fish and Wildlife Service (FWS): National Wetlands Inventory https://www.fws.gov/program/national-wetlands-inventory



Figure 12 PR-RGRW-04101 Wild and Scenic Rivers

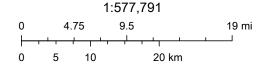


10/3/2023, 3:43:21 PM

National Wild and Scenic River Line



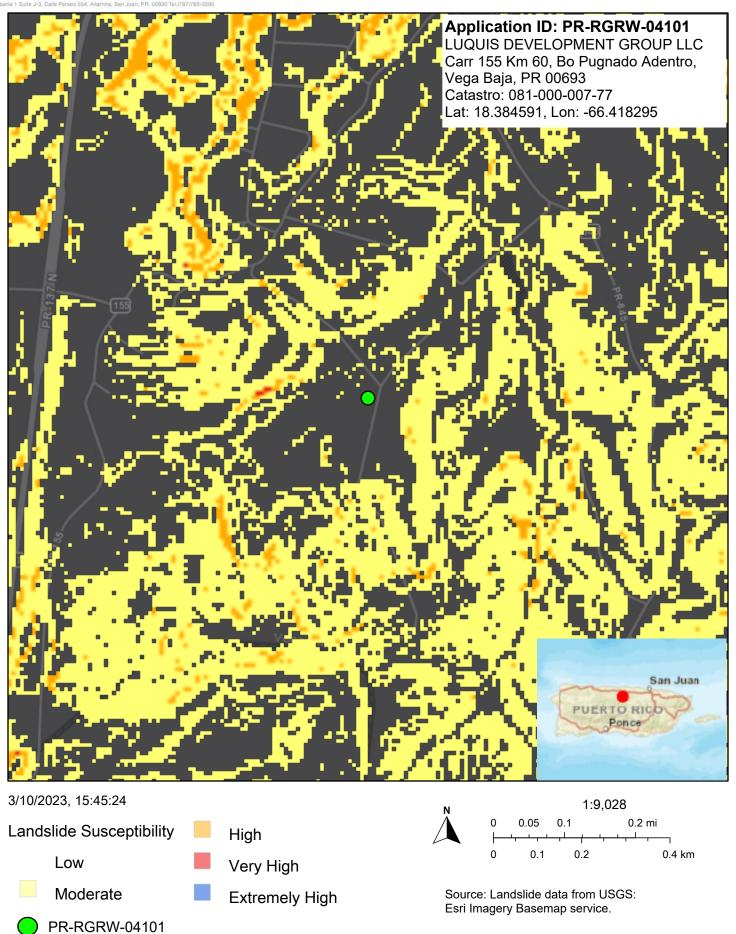




Source

U.S. Fish and Wildlife Service (FWS) National Wild and Scenic Rivers System https://www.rivers.gov/mapping-gis.php

Figure 13 PR-RGRW-04101 Landslide





Appendix 1



GOVERNMENT OF PUERTO RICO

STATE HISTORIC PRESERVATION OFFICE

Executive Director I Carlos A. Rubio-Cancela I carubio@prshpo.pr.gov

November 28, 2023

Lauren Bair Poche

HORNE- Architectural Historian Manager 10000 Perkins Rowe, Suite 610 Bldg G Baton Rouge, LA 70810

SHPO: 11-22-23-04 PUERTO RICO DISASTER RECOVERY, CDBG-DR RE-GROW PR URBAN-RURAL AGRICULTURAL RE-GROW PROGRAM, PR-RGRW-04101, LUQUIS DEVELOPMENT GROUP LLC, CARR. 155 KM 60, BO. PUGNADO ADENTRO, VEGA BAJA,, PUERTO RICO

Dear Ms. Poche,

Our Office has received and reviewed the above referenced project in accordance with 54 USC 306108 (commonly known as Section 106 of the National Historic Preservation Act, as amended) and 36 CFR Part 800: Protection of Historic Properties from the Advisory Council on Historic Preservation. The State Historic Preservation Officer (SHPO) is to advise and assist federal agencies and other responsible entities when identifying historic properties, assessing effects upon them, and considering alternatives to avoid or reduce the project's effects.

Our records support your finding of **no historic properties affected** within the project's area of potential effects.

Please note that should the Agency discover any historic properties at any point during project implementation, you should notify the SHPO immediately. If you have any questions concerning our comments, do not hesitate to contact our Office.

Sincerely,

Carlos A. Rubio-Cancela

Couly appular

State Historic Preservation Officer

CARC/GMO/LGC





October 16, 2023

Carlos A. Rubio Cancela State Historic Preservation Officer Puerto Rico State Historic Preservation Office Cuartel de Ballajá (Tercer Piso) San Juan, PR 00902-3935

Puerto Rico Disaster Recovery, CDBG-DR Re-Grow PR Urban-Rural Agricultural (Re-Grow PR) Program

Section 106 NHPA Effect Determination Submittal: PR-RGRW-04101 – Luquis Development Group LLC – Carr 155 Km 60, Bo. Pugnado Adentro, Vega Baja, Puerto Rico – *No Historic Properties Affected*

Dear Architect Rubio Cancela,

In accordance with Section 106 of the National Historic Preservation Act and its implementing regulations, 36 CFR Part 800, HORNE is providing information for your review and requesting your concurrence regarding the above-referenced projects on behalf of the Puerto Rico Department of Housing (PRDOH). On February 9, 2018, an allocation of Community Development Block Grant - Disaster Recovery (CDBG-DR) funds was approved by the United States Department of Housing and Urban Development (HUD) under the Federal Register Volume 83, No. 28, 83 FR 5844, to assist the Commonwealth of Puerto Rico in meeting unmet needs in the wake of Hurricanes Irma and Maria. On August 14, 2018, an additional \$8.22 billion recovery allocation was allocated to Puerto Rico under the Federal Register Volume 83, No. 157, 83 FR 40314. With these funding allocations, the Puerto Rico Department of Housing (Housing) aims to lead a comprehensive and transparent recovery for the benefit of Puerto Rico residents.

On behalf of PRDOH and the subrecipient, the Puerto Rico Department of Agriculture, HORNE is submitting documentation for activities proposed by Luquis Development Group LLC located at Carr 155 Km 60 in Bo. Pugnado Adentro, in the municipality of Vega Baja. The undertaking for this project includes the purchase and installation of a single, 2-tunnel greenhouse, which includes a new solar panel system. The greenhouse will be placed above ground and measure 32 feet by 158 feet, and it will be supported with galvanized steel pillars buried to a depth of 2 feet. The water needed for the greenhouses will be provided by an existing water well on the property and the power needed to operate will be provided by built-in solar panels.

Based on the submitted documentation, the Program requests a concurrence that a finding of no historic properties affected is appropriate for this proposed project.



Please contact me by email at lauren.poche@horne.com or phone at 225-405-7676 with any questions or concerns.

Kindest regards,

Lauren Bair Poche, M.A.

Architectural Historian, Historic Preservation Senior Manager

Attachments

PUERTO RICO 2017 DISASTER RECOVERY, CDBG-DR PROGRAM REGROW PUERTO RICO PROGRAM Section 106 NHPA Effect Determination	GOVERNMENT OF PUERTO RICO DEPARTMENT OF HOUSING
Applicant: Luquis Development Group LLC	1 7
Case ID: PR-RGRW-04101	City: Vega Baja

Project Location: Carr 155 Km 60 Bo. Pugnado Adentro, Vega Baja, PR 00693		
Project Coordinates: 18.384591 -66.418295		
TPID (Número de Catastro): 081-000-007-77		
Type of Undertaking:		
☐ Substantial Repair/Improvements		
Construction Date (AH est.): n/a	Property Size (acres): 149.6	

SOI-Qualified Archaeologist: Jaqueline López Meléndez
Date Reviewed: September 13, 2023

In compliance with Section 106 of the National Historic Preservation Act (NHPA), the Program is responsible for identifying historic properties listed in the NRHP and any properties not listed that would be considered eligible for listing that are located within the geographic area of potential effects (APE) of the proposed project and assessing the potential effects of its undertakings on these historic properties.

Project Description (Undertaking)

The proposed activities for PR-RGRW-04101, consist of the purchase and installation of a single, 2-tunnel greenhouse, which includes a new solar panel system. The greenhouse will be placed above ground and measure 32 feet by 158 feet, and it will be supported with galvanized steel pillars by immersion buried to a depth of 2 feet, so there will be ground disturbance. The water needed for the greenhouses will be provided by an existing water well on the property and the power needed to operate will be provided by built-in solar panels. The project area is located at Carr 155 Km 60, Bo Pugnado Adentro within the Municipality of Vega Baja. Based on a review of historical aerial imagery, the general area has been used for agricultural purposes for the past 5 years.

Area of Potential Effects

As defined in 36 CFR §800.16(d), the area of potential effects (APE) is the geographic area or areas within which an undertaking may directly or indirectly cause changes in the character or use of historic properties if any such properties exist. Based on this definition and the nature and scope of the Undertaking, the Program has determined that the direct APE for this project is the location of the greenhouses plus a 15-meter buffer and the visual APE is the viewshed of the proposed project.

PUERTO RICO 2017 DISASTER RECOVERY, CDBG-DR PROGRAM REGROW PUERTO RICO PROGRAM Section 106 NHPA Effect Determination	GOVERNMENT OF PUERTO RICO DEPARTMENT OF HOUSING
Applicant: Luquis Development Group LLC	• ;
Case ID: PR-RGRW-04101	City: Vega Baja

Identification of Historic Properties - Archaeology

Existing information on previously identified historic properties has been reviewed to determine if any such properties are located within the APE of this undertaking. The review of this existing information by a Program contracted Historic Preservation Specialist meeting the Secretary of the Interior's Professional Qualification Standards (36 CFR Part 61), shows that there are no reported archaeological sites, archaeological materials of significant cultural properties within a half-mile (0.50 miles) radius of the project location. The closest reported archaeological site to the PR-RGRW-04101 project area is a Pre-Columbian site VB-26 (ICP: VB-26), located 1.34 miles northeast. The proposed project is located in Vega Baja, at an elevation of 443 feet above sea level. Per the USGS/NRCS Web Soil Survey, the project area is within mapped soil series: Naranjo clay. The project area APE is in NaD. The closest source of water to the project is The Hicateca Creek located 0.08 miles southeast of the project.

There are three (3) archaeological studies within a 0.50-miles radius of the proposed project area, all with negative results (see table).

The project area does not have cultural resources that are listed either on the National Register of Historic Places (NRHP) or in a Traditional Urban Center or Historic District. The project area is located in the rural mountainous area of Vega Baja. On September 12, 2023, we visually inspected the project area. The land where the project will be developed has a moderate slope. The surface is covered with grass and stones.

The soil in the project area has been classified as Naranjo clay, 12 to 20 percent slopes (NaD). The Naranjo series consists of deep, well-drained soils that are calcareous and moderately permeable. These soils are on foot slopes and low hills. They formed in residual material weathered from soft limestone.

Determination

The project area is not within or adjacent to the boundaries of a National Register of Historic Places (NRHP)-eligible or listed historic district or Traditional Urban Center. There are no reported archaeological materials or significant cultural properties within a half-mile radius of the proposed project location. There are no known archaeological sites or NRHP listed/eligible historic properties are within or adjacent to the property or the parcel in which the Area of Potential Effect of case PR-RGRW-04101 is located. The installation of the greenhouse will minimally impact the surface of the project area. The construction of public roads and agricultural infrastructure has minimally impacted the surrounding terrain. Therefore, no historic properties is will be affected by the proposed project.

PUERTO RICO 2017 DISASTER RECOVERY, CDBG-DR PROGRAM	
REGROW PUERTO RICO PROGRAM	GOVERNMENT OF PUERTO RICO
Section 106 NHPA Effect Determination	
Applicant: Luquis Development Group LLC	'
Case ID: PR-RGRW-04101	City: Vega Baja

Recommendation

The Puerto Rico Department of Housing requests that the Puerto Rico SHPO concur that the
following determination is appropriate for the undertaking (Choose One):

⋈ No Historic Properties Affected
□ No Adverse Effect
Condition (if applicable):
□ Adverse Effect
Proposed Resolution (if appliable)

This Section is to be Completed by SHPO Staff Only

	- /
The Puerto Rico State Historic Preservation Office has reviewed and:	d the above information
□ Concurs with the information provided.	
□ Does not concur with the information provided.	
Comments:	
Carlos Rubio-Cancela State Historic Preservation Officer	Date:

PUERTO RICO 2017 DISASTER RECOVERY, CDBG-DR PROGRAM REGROW PUERTO RICO PROGRAM Section 106 NHPA Effect Determination	GOVERNMENT OF PUERTO RICO DEPARTMENT OF HOUSING
Applicant: Luquis Development Group LLC	
Case ID: PR-RGRW-04101	City: Vega Baja

Table of archaeological sites, historic properties and historic districts located within the project area or within a 0.50-miles radius

Name	SHPO id #	IPRC id #	Distance/Direction	Description	NRHP (listed, eligible, non- eligible, no data)
None	-	-	-	-	-

Table of cultural resources surveys conducted within the project area or within a 0.50-miles radius.

Author	Phase/Title	Year	SHPO / IPRC code	Results	Distance/ Direction
Juan González	IA-IB/ Monte Arenas	2006	ICP/CAT-VB-	Nogativo	0.00 mi E
Juan Gonzalez	IA-IB/ Monte Arenas	2006	06-12-04	Negative	0.09 1111 E
	IB/ Highway PR-155 Morovis		ICP/CAT-		
Jesús Figueroa	to PR-2	1990	MV-90-01-	Negative	0.09 mi E 0.37 mi W 0.47 mi NE
	to PK-2		03		
Miguel Bodríguez	IA-IB/ Reemplazo del puente	1997	ICP/CAT-VB-	Nogativo	0.47 mi
Miguel Rodríguez	1493 en PR-646	1997	97-05-02	Negative	NE



Case ID: PR-RGRW-04101 City: Vega Baja

Project (PR-RGRW-04101) Location – Area of Potential Effect Map (Aerial)

BYA BEHAR-YBARRA & ASSOCIATES LLC CONSULTING ENGINEERS, ARCHITECTS AND PLANNERS

Area of Potential Effect

Puerto Rico Department of Housing ReGrow

Application ID: PR-RGRW-04101

Luquis Development Group LLC Carr 155 Km 60 Bo Pugnado Adentro Vega Baja PR 00693 Catastro: 081-000-007-77 Lat: 18.384591, Lon: -66.418295

GOVERNMENT OF PUERTO RICO



Source

Centro de Recaudación de Ingresos Municipales (CRIM) https://catastro.crimpr.net/cdprpc/ Section 106 NHPA Effect Determination

Applicant: Luquis Development Group LLC

Case ID: PR-RGRW-04101 City: Vega Baja

Project (PR-RGRW-04101) Location - Aerial Map



Location: Aerial Map Puerto Rico Department of Housing ReGrow

Application ID: PR-RGRW-04101

Luquis Development Group LLC Carr 155 Km 60 Bo Pugnado Adentro Vega Baja PR 00693 Catastro: 081-000-007-77 Lat: 18.384591, Lon: -66.418295



Centro de Recaudación de Ingresos Municipales (CRIM) https://catastro.crimpr.net/cdprpc/



Case ID: PR-RGRW-04101 City: Vega Baja

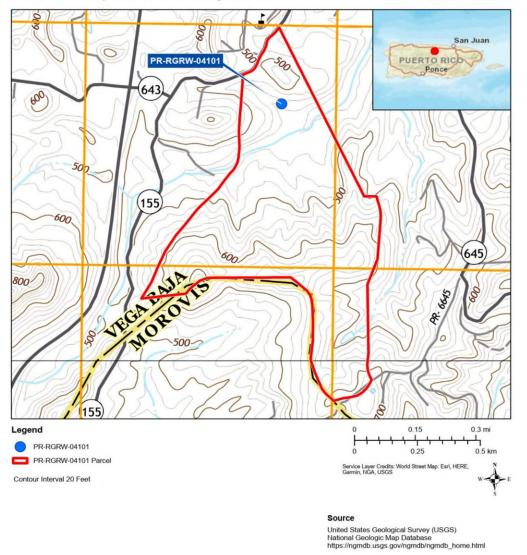
Project (PR-RGRW-04101) Location - USGS Topographic Map

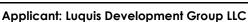
BYA BEHAR-YBARRA & ASSOCIATES LLC CONSULTING ENGINEERS, ARCHITECTS AND PLANNERS

Location: USGS Topographic Map Puerto Rico Department of Housing ReGrow

Application ID: PR-RGRW-04101

Luquis Development Group LLC Carr 155 Km 60 Bo Pugnado Adentro Vega Baja PR 00693 Catastro: 081-000-007-77 Lat: 18.384591, Lon: -66.418295





Case ID: PR-RGRW-04101 City: Vega Baja



Project (PR-RGRW-04101) Location – Soils Map



Soils Map Puerto Rico Department of Housing ReGrow

Application ID: PR-RGRW-04101

Luquis Development Group LLC Carr 155 Km 60 Bo Pugnado Adentro Vega Baja PR 00693 Catastro: 081-000-007-77 Lat: 18.384591, Lon: -66.418295



Legend



Soil Map Unit Symbol

Soil Map Unit Symbol

CIE2 - Colinas clay loam, 20 to 40 percent slopes CIF2 - Colinas clay loam, 40 to 60 percent slopes CmF2 - Colinas cobbly clay loam, 20 to 60 percent slopes, eroded Ga - Garrochales muck

JuD2 - Juncal clay, 12 to 20 percent slopes, eroded

MoC2 - Moca clay, 2 to 12 percent slopes, eroded

NaD - Naranjo clay, 5 to 20 percent slopes

NaF - Naranjo clay, 40 to 60 percent slopes PhC2 - Perchas clay, 2 to -12 percent slopes, eroded

SmF - San Sebastian gravelly clay, 20 to 60 percent slopes

SnC - Santa Clara clay, 2 to 12 percent slopes

VaC2 - Vega Alta sandy clay loam, 5 to 12 percent slopes, eroded VcB - Vega Alta clay, 2 to 5 percent slopes

VcC2 - Vega Alta clay, 5 to 12 percent slopes,

- W - Water

Service Layer Credits: World Imagery, Maxar Google Satellite: © OpenStreetMap (and) contributors CC-BY-SA World Street Map: Esri, HERE, Garmin, NGA, USGS and Google Earth

Natural Resources Conservation Service (NRCS) Gridded Soil Survey Geographic Database (gSSURGO) https://data.nal.usda.gov/dataset/soil-survey-geographic -database-ssurgo



Case ID: PR-RGRW-04101 City: Vega Baja

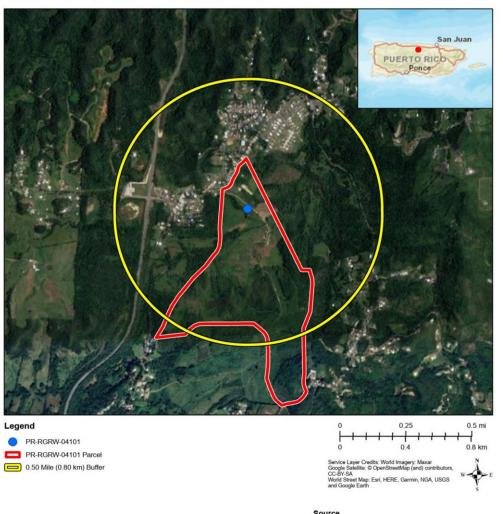
Project (PR-RGRW-04101) Location with Previous Investigations - Aerial Map



Previous Investigations: Aerial Map Puerto Rico Department of Housing ReGrow

Application ID: PR-RGRW-04101

Luquis Development Group LLC Carr 155 Km 60
Bo Pugnado Adentro
Vega Baja PR 00693
Catastro: 081-000-007-77 Lat: 18.384591, Lon: -66.418295



Source



Case ID: PR-RGRW-04101 City: Vega Baja

Project (PR-RGRW-04101) Location with Previous Investigations - Topographic Map BYA BEHAR-YBARRA & ASSOCIATES LLC Application ID: PR-RGRW-04101 Luquis Development Group LLC Carr 155 Km 60 Bo Pugnado Adentro Vega Baja PR 00693 Catastro: 081-000-007-77 Previous Investigations: USGS Topographic Map Puerto Rico Department of Housing ReGrow Lat: 18.384591, Lon: -66.418295 PUERTO RICO THORON Hicatea 0.5 mi Legend PR-RGRW-04101 0.8 km PR-RGRW-04101 Parcel 0.50 Mile (0.80 km) Buffer Contour Interval 20 Feet Source United States Geological Survey (USGS) National Geologic Map Database https://ngmdb.usgs.gov/ngmdb/ngmdb_home.html



Case ID: PR-RGRW-04101 City: Vega Baja



PUERTO RICO 2017 DISASTER RECOVERY, CDBG-DR PROGRAM
REGROW PUERTO RICO PROGRAM
Section 106 NHPA Effect Determination



Applicant: Luquis Development Group LLC

Case ID: PR-RGRW-04101 City: Vega Baja



Photo #: 1

Date: September 12, 2023

Description (include direction): General view of the area where the greenhouses will be installed, looking south.



Photo #: 2

Date: September 12, 2023

Description (include direction): General view of the area where the greenhouses will be installed, looking north.



October 20, 2022

Arch. Carlos A. Rubio Cancela

Executive Director State Historic Preservation Officer Cuartel de Ballajá Bldg. San Juan, Puerto Rico

Re: Authorization to Submit Documents

Dear Arch. Rubio Cancela:

The U.S. Department of Housing (HUD) approved the allocations of Community Development Block Grant (CDBG-DR) funds on February 9, 2018. It also approved the allocation of Community Development Block Grant Mitigation (CDBG-MIT) funds on January 27, 2020. The purpose of these allocations is to address unsatisfied needs as a result of Hurricanes Irma and Maria in September 2017; and to carry out strategic and high-impact activities to mitigate disaster risks and reduce future losses.

To comply with the environmental requirements established by HUD, the Department of Housing of Puerto Rico (PRDOH) contracted Horne Federal LLC to provide environmental registry review services, among others, that will support the objectives of the agenda for both CDBG-DR and CDBG -MIT Programs.

In line to expedite the processes, Horne Federal LLC, is authorized to submit to the State Historic Preservation Officer, documentation of projects related to both the CDBG-DR and CDBG-MIT on behalf of PRDOH.

Cordially,

Juan C Pérez Bofill, P.E. M.Eng Director of Disaster Recovery CDBG DR-MIT



Appendix 2



You are here: EPA Home > Green Book > National Area and County-Level Multi-Pollutant Information > Puerto Rico Nonattainment/Maintenance Status for Each County by Year for All Criteria Pollutants

Puerto Rico Nonattainment/Maintenance Status for Each County by Year for All Criteria Pollutants

Data is current as of March 31, 2023

Listed by County, NAAQS, Area. The 8-hour Ozone (1997) standard was revoked on April 6, 2015 and the 1-hour Ozone (1979) standard was revoked on June 15, 2005.

 * The 1997 Primary Annual PM-2.5 NAAQS (level of 15 μ g/m 3) is revoked in attainment and maintenance areas for that NAAQS. For additional information see the PM-2.5 NAAQS SIP Requirements Final Rule, effective October 24, 2016. (81 FR 58009)

Change the State:	
PUERTO RICO 🕶	GO

Important	Notes		Download	National Datas	et: dbf xls	Data	dictionary	(PDF)
	NAAQS	Area Name	Nonattainment in Year	Redesignation to Maintenance	Classification	Whole or/ Part County	Population (2010)	State/ County FIPS Codes
PUERTO	RICO							
Municipio	(2008)	Arecibo, PR	11 12 13 14 15 16 17 18 19 20 21 22 23	//		Part	32,185	72/013
Bayamon Municipio	Sulfur Dioxide (2010)	San Juan, PR	181920212223	//		Part	22,921	72/021
0.4	Sulfur	San Juan, PR	181920212223	//		Whole	28,140	72/033
Guaynabo Municipio	PM-10	Mun. of Guaynabo, PR	929394959697989900010203040506070809	02/11/2010	Moderate	Part	90,470	72/061
Guaynabo Municipio	Sulfur Dioxide (2010)	San Juan, PR	181920212223	//		Part	23,802	72/061
Calinas	Sulfur	Guayama-	181920212223	//		Part	23,401	72/123
Con Isson	Sulfur	San Juan, PR	181920212223	//		Part	147,963	72/127
Toa Baja Municipio		San Juan, PR	181920212223	//		Part	52,441	72/137

Important Notes

Discover. Connect. Ask.



Appendix 3

APPLICANT/LOCATION INFORMATION								
Applicant ID:	PR-RGRW-04101	15 11 15 16 1	E LEGISLATION					
Name:	Edwin Luquis Rivera	13.67	a Lacons	W A COLOR				
Parcel ID:	081-000-007-77		HATE IS ALL					
Latitude:	18.384590	Start	137					
Longitude:	-66.418294		1666					
Elevation:	142.03977263939277	Carrier S	(国民學)是					
Development		2000年						
Street Address:	Carr 155 Km 60, Bopugnado Adentro							
Municipio:	Vega Baja	200	THE REAL PROPERTY.	5 3 5 6 TO 10 10 10 10 10 10 10 10 10 10 10 10 10				
Zip Code:	00693	-	Service Services	5				
Site Inspector:	Danally Cruz		XO VI	STATE OF THE STATE				
Date of Visit:	September 4, 2023	SECT La Alianza						
Time of Visit:	11:00	Esri, HERE,	Powered by Esri	Esri, Maxar Powered by Esri				
	Question	Answer		Notes				
A. Is the structure in u	se?	No						
B. Is the structure a gr	reenhouse?	Yes						
C. Is Electricity connec	cted? (Utilities or Well)	Yes						
D. Is water connected	? (Utilities or Well)	Yes						
garbage, strom deb pesticides, cleaning	poor housekeeping on site? (mounds of rubble, pris, solid waste, petroleum products, paint, g fluids, vehicle batteries, abandoned vehicles, pits, pardous substances, etc.)	No						
2. Are there any 55-ga	allon drums visible on site? If yes, are they leaking?	No						
Are there any (or si property?	gns of any) underground storage tanks on the	No						
	AST on the parcel or adjacent parcel? If yes, list nd contents, if known.	No						
5. Is there any stained	d soil or pavement on the parcel?	No						
6. Is a water drainage	system in use?	No						
7. Is a warehouse in u	use for storage of Fertilizer or Pesticides?	No						
Are there any grour parcel?	ndwater monitoring wells on the site or adjacent	Yes						
9. Is there evidence of	f a faulty septic system?	No						
10. Is there distressed	vegetation on the parcel?	No						
11. Is there any visible	indication of mold?	No						
	evidence of asbestos, chipping, and flaking or zardous materials present in or on the structure?	No						
13. Are any additional s	site hazards observed?	No						
14. Is there any permai located on the site(events)?	nent standing water, such as a pond or stream, do not include ponding from recent rain / weather	No						
15. Does the subject pr	roperty have water frontage?	No						
16. Is there any indicati	ion of the presence of wetlands?	No						
17. Are there any obviousite?	ous signs of animals or birds nesting on or near the	No						
	are of any signifcant historcal event or persons structure, or of it being located in a historic district/	No						
19. Is a historic marker	present?	No						

Front of Structure

Photo Direction: South

Comments: Fron of area where greenhouse will be



Facing Away from Front

Photo Direction: Northwest

Comments: Facing away from front of area, same as back area



	Side #1 Of Structure
Photo Direction: West	
Comments: Left side of where the greenhouse will be located.	
	Facing Away From Side #1
Photo Direction: N/A	
Comments:	

Back of Structure

Photo Direction: Northwest

Comments: Back



Facing Away from Back

Photo Direction: N/A

Comments:



Side #2 of Structure

Photo Direction: East

Comments: Right side of where the structure will be located



Facing Away from Side #2

Photo Direction: west

Comments:



Streetscape #1

Comments:

Photo Direction: West

Streetscape #2

Photo Direction: East

Comments:



Evidence Photo 1

Photo Direction: N/A

Photo Description: Greenhouse is not the applicant's



Evidence Photo 2

Photo Direction: Northwest

Photo Description: Well provides water to other greenhouse located nearby not owned by the applicant.



EJScreen Environmental and Socioeconomic Indicators Data

SELECTED VARIABLES	VALUE	STATE AVERAGE	PERCENTILE IN STATE	USA AVERAGE	PERCENTILE IN USA
POLLUTION AND SOURCES					
Particulate Matter (µg/m³)	N/A	N/A	N/A	8.08	N/A
Ozone (ppb)	N/A	N/A	N/A	61.6	N/A
Diesel Particulate Matter (µg/m³)	0.0582	0.0667	64	0.261	5
Air Toxics Cancer Risk* (lifetime risk per million)	20	20	15	25	5
Air Toxics Respiratory HI*	0.2	0.19	17	0.31	4
Toxic Releases to Air	1,400	4,300	69	4,600	66
Traffic Proximity (daily traffic count/distance to road)	13	180	17	210	19
Lead Paint (% Pre-1960 Housing)	0.05	0.16	33	0.3	26
Superfund Proximity (site count/km distance)	0.17	0.15	81	0.13	82
RMP Facility Proximity (facility count/km distance)	0.12	0.47	36	0.43	38
Hazardous Waste Proximity (facility count/km distance)		0.76	31	1.9	30
Underground Storage Tanks (count/km²)		1.7	0	3.9	30
Wastewater Discharge (toxicity-weighted concentration/m distance)	0.0086	2.3	57	22	66
SOCIOECONOMIC INDICATORS					
Demographic Index	86%	83%	46	35%	98
Supplemental Demographic Index	46%	43%	51	14%	99
People of Color	98%	96%	14	39%	94
Low Income	75%	70%	49	31%	96
Unemployment Rate	11%	15%	47	6%	85
Limited English Speaking Households	70%	67%	50	5%	99
Less Than High School Education	26%	21%	64	12%	88
Under Age 5	5%	4%	68	6%	47
Over Age 64	18%	22%	33	17%	59
Low Life Expectancy	N/A	N/A%	N/A	20%	N/A

^{*}Diesel particulate matter, air toxics cancer risk, and air toxics respiratory hazard index are from the EPA's Air Toxics Data Update, which is the Agency's ongoing, comprehensive evaluation of air toxics in the United States. This effort aims to prioritize air toxics, emission sources, and locations of interest for further study. It is important to remember that the air toxics data presented here provide broad estimates of health risks over geographic areas of the country, not definitive risks to specific individuals or locations. Cancer risks and hazard indices from the Air Toxics Data Update are reported to one significant figure and any additional significant figures here are due to rounding. More information on the Air Toxics Data Update can be found at: https://www.epa.gov/haps/air-toxics-data-update.



Appendix 4



January 30, 2024

For: Puerto Rico Department of Housing CDBG-DR & CDBG-MIT Program ReGrow Environmental Assessment

From: Behar Ybarra & Associates

RE: Threatened and Endangered Species Review for Case PR-RGRW-04101 at Carr 155 Km 60 Bo. Pugnado Adentro, Vega Baja, PR 00693.

This Threatened and Endangered Species Review evaluates a greenhouse installation at the coordinates: latitude 18.384591, longitude -66.418295 on Carr 155 Km 60 Bo. Pugnado Adentro, Vega Baja, PR 00693 see Figure 1: Location Map and Figure 2: Topographic Map. The project is part of the Re-Grow Puerto Rico Urban-Rural Agriculture Program (RGRW) that aims to increase agricultural capacity while promoting and increasing food security inland wide. This Program will enhance and expand agricultural production related to economic revitalization and sustainable development activities.

The proposed activities for PR-RGRW-04101 consist of the purchase and installation of a single, 2-tunnel greenhouse, which a new solar panel system is included in the quote. The greenhouse will be placed above ground and measure 32 feet by 158 feet, and it will be supported with galvanized steel pillars by immersion buried to a depth of 2 feet, so there will be ground disturbance. The water needed for the greenhouses will be provided by an existing water well on the property and the power needed to operate will be provided by built-in solar panels. The project area is located at Carr 155 Km 60, Bo Pugnado Adentro within the Municipality of Vega Baja. Based on a review of historical aerial imagery, the general area has been used for agricultural purposes for the past 5 years. The Area of Potential Effect (APE) has been defined as the area potentially impacted by ground disturbing activities related to the installation of the greenhouse, see Figure 3: Area of Potential Effect.

Existing Conditions and Trends:

The proposed project parcel 081-000-007-77-000, the areas are designated as Farmland of statewide importance, See Figure 4: PR-RGRW-04101 Farmland Protection Map. The project area is located in a rural mountainous area of Vega Baja. The land where the project will be developed has a moderate slope. The surface is covered with grass and stones, refer to photo 1 and 2. The soil in the project area has been classified as Naranjo clay, 12 to 20 percent slopes (NaD). The Naranjo series consists of deep, well-drained soils that are calcareous and moderately permeable. The land has been used for agricultural uses for over 5 years and the proposed project will not change the land use associated with these placements. In addition, the closer Final Critical Habitat is located 44,636 feet from the project location, see Figure 5 PR-RGRW-04101 Critical Habitats Map. The Hicatea creek is 403 feet from where the greenhouse is installed. There is no wetland in the Area of Potential Effect of the project, therefore, no wetland will be affected by the project undertaking, see Figure 6 PR-RGRW-04101 Wetlands Map.



Using the Information for Planning and Consultation (IPaC) system (See Exhibit B), we have determined that the proposed project lies within the range of the following federally listed species and critical habitats:

Name of species	Threatened/Endangered/Candidate	
Reptiles		
Puerto Rican boa (Chilabothrus inornatus)	Endangered	
Critical Habitat		
There are no critical habitats within the project area.		

The nature of the project, scope of work, information available, a careful analysis of the IpaC, the Puerto Rico Boa conservation measures, the Caribbean Dkey dated November 30, 2023, in the US Fish and Wildlife Service's online IPaC application, and the observations during the field visit, were used to evaluate the potential impacts to federally listed species from this project. Based on that information and the answer inputted into the Dkey, it was determined that the proposed action will have "No Effect" determination on the Puerto Rican Boa, see Exhibit B.

Name of the species	Effect Determination	Conservation Measures that will be implemented	
Puerto Rican boa (Chilabothrus	No Effect (NE)	USFWS Puerto Rico Boa	
inornatus)		Conservation Measures 2020	
Critical Habitats			
There are no critical habitats within the project area.			

If a Puerto Rican Boa is found in the project activity site, work shall cease until the Boa moves off on its own. If the Boa does not move off, the Construction Manager shall contact the Puerto Rico Department of Natural and Environmental Resources and ask for them to relocate the Boa.

For any questions or concerns, we can be reached by phone 787-783-0290 or email (patricia.carmenatty@byaea.com).

Patricia Carmenatty Santiago

B.S. Biologist, Behar Ybarra & Associates



References:

Puerto Rican boa (*Chilabothrus inornatus*) https://ecos.fws.gov/ecp/species/6628 USFWS Puerto Rican boa Conservation Measures



Exhibit A: Figures





Application ID: PR-RGRW-04101

Luquis Development Group LLC Carr 155 Km 60 Bo Pugnado Adentro Vega Baja PR 00693 Catastro: 081-000-007-77 Lat: 18.384591, Lon: -66418295



Source

Centro de Recaudación de Ingresos Municipales (CRIN) https://catastro.crimpr.net/cdprpc/

Figure 1: PR-RGRW-04101 Location Map

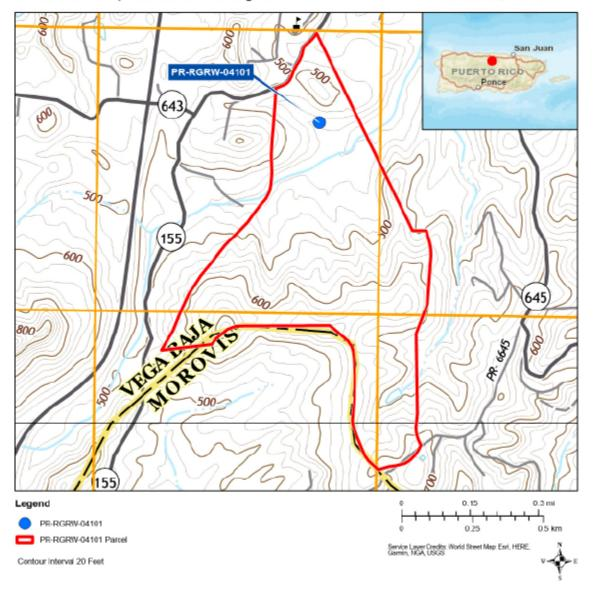




Application ID: PR-RGRW-04101

Luquis Development Group LLC Carr 155 Km 60 Bo Pugnado Adentro Vega Baja PR 00693 Catastro: 081-000-007-77 Lat: 18.384591, Lon: -66.418295

Location: USGS Topographic Map Puerto Rico Department of Housing ReGrow



Source

United States Geological Survey (USGS) National Geologic Map Database https://ngmdb.usgs.gov/ngmdb/ngmdb_home.html

Figure 2: PR-RGRW-04101 Topographic Map





Area of Potential Effect Puerto Rico Department of Housing ReGrow

Application ID: PR-RGRW-04101

Luquis Development Group LLC Carr 155 Km 60 Bo Pugnado Adentro Vega Baja PR 00693 Catastro: 081-000-007-77 Lat: 18.384591, Lon: -66.418295



Centro de Recaudación de Ingresos Municipales (CRIN) https://catastro.crimpr.net/cdprpc/

Figure 3: PR-RGRW-04101 Area of Potential Effect Map



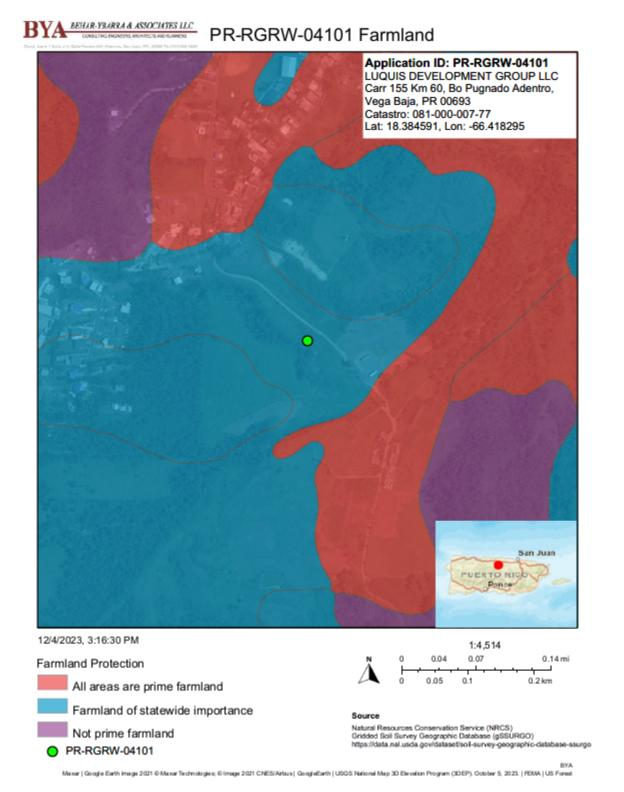
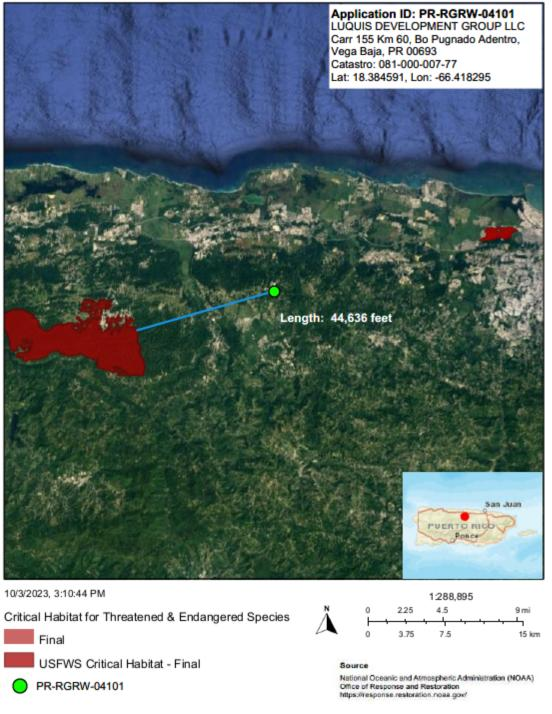


Figure 4: PR-RGRW-04101 Farmland Protection Map





PR-RGRW-04101 Endangered Species



BYA
Earthstar Geographics | Google Earth Image 2021 © Maxar Technologies; © Image 2021 CNES/Arbus | Google Earth | SGS National Map 3D Elevation Program (30EP). July 18, 2023. | US Forest

Figure 5: PR-RGRW-04101 Critical Habitats Map



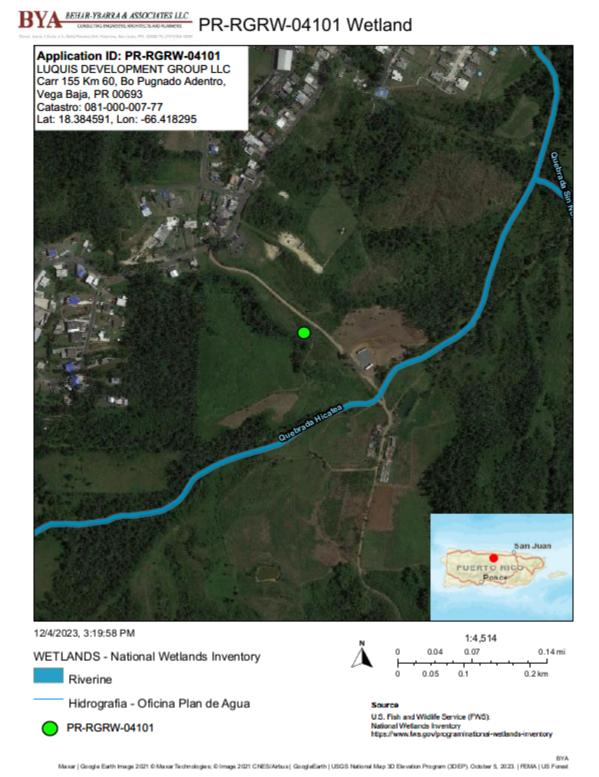


Figure 6: PR-RGRW-04101 Wetlands Map



Exhibit B: Information for Planning and Consultation (IPaC)



United States Department of the Interior



FISH AND WILDLIFE SERVICE

Caribbean Ecological Services Field Office Post Office Box 491 Boqueron, PR 00622-0491 Phone: (787) 834-1600 Fax: (787) 851-7440

Email Address: <u>CARIBBEAN ES@FWS.GOV</u>

In Reply Refer To: November 30, 2023

Project Code: 2024-0021365 Project Name: PR-RGRW-04101

Subject: List of threatened and endangered species that may occur in your proposed project

location or may be affected by your proposed project

To Whom It May Concern:

THE FOLLOWING SPECIES LIST IS NOT A SECTION 7 CONSULTATION. PLEASE CONTACT OUR OFFICE TO COMPLETE THE CONSULTATION PROCESS

The purpose of the Endangered Species Act (Act) is to provide a means whereby threatened, and endangered species and the ecosystems upon which they depend may be conserved. Under sections 7(a)(1) and 7(a)(2) of the Act and its implementing regulations (50 CFR 402 et seq.), Federal agencies are required to utilize their authorities to carry out programs for the conservation of threatened and endangered species and to determine whether projects may affect those species and/or their designated critical habitat.

Federal agencies are required to "request of the Secretary of Interior information whether any species which is listed or proposed to be listed may be present in the area of a proposed action". The enclosed species list provides information to assist with the U.S. Fish and Wildlife Service (Service) consultation process under section 7 of the Act. However, **the enclosed species list does not complete the required consultation process.** The species list identifies threatened, endangered, proposed and candidate species, as well as proposed and designated critical habitats, that may occur within the boundary of your proposed project and/or may be affected by your proposed project. A discussion between the Federal agency and the Service should include what types of listed species may occur in the proposed action area and what effect the proposed action may have on those species. This process initiates informal consultation.

Once a species list is obtained for the proposed project, an effect determination for endangered and threatened species should be made. The applicant could make an effect determination by using available keys on IPaC for specific species. For species with no determination keys, the applicant should request concurrence from the Service by sending a project package

11/30/2023 2

to <u>caribbean es@fws.gov</u>. To obtain guidance for completing this process and the minimum requirements for project packages, please visit:

https://www.fws.gov/sites/default/files/documents/consultation-under-section-7-of-the-endangered-species-act-with-the-caribbean-ecological%20Services-field-office-template-letter.pdf

When a federal agency, after discussions with the Service, determines that the proposed action is not likely to adversely affect any listed species, or adversely modify any designated critical habitat, and the Service concurs, the informal consultation is complete, and the proposed project moves ahead. If the proposed action is suspected to affect a listed species or modify designated critical habitat, the Federal agency may then prepare a Biological Assessment (B.A.) to assist in its determination of the project's effects on species and their habitat. However, a B.A. is required for construction projects (or other undertakings having similar physical impacts) that are major Federal actions significantly affecting the quality of the human environment as defined in the National Environmental Policy Act (42 U.S.C. 4332(2) (c)). For projects other than major construction activities, the Service suggests that a biological evaluation similar to a B.A. where the agency provides the Service with an evaluation on the likely effects of the action to determine whether the project may affect listed or proposed species and/or designated or proposed critical habitat. Recommended contents of a B.A. are described at 50 CFR 402.12.

If a federal agency determines, based on its B.A. or biological evaluation, that listed species and/ or designated critical habitat may be affected by the proposed project, the agency is required to further consult with the Service pursuant to 50 CFR 402. In addition, the Service recommends that candidate species, proposed species, and proposed critical habitat be addressed within the consultation process. More information on the regulations and procedures for section 7 consultation, including the role of permit or license applicants, can be found in the "Endangered Species Consultation Handbook" at:

https://www.fws.gov/sites/default/files/documents/endangered-species-consultation-handbook.pdf

New information based on updated surveys, changes in the abundance and distribution of species, changed habitat conditions, or other factors could change this list. Please feel free to contact us if you need more current information or assistance regarding the potential impacts to federally proposed, listed, and candidate species.

This list is provided pursuant to Section 7 of the Endangered Species Act and fulfills the requirement for Federal agencies to "request of the Secretary of the Interior information whether any species which is listed or proposed to be listed may be present in the area of a proposed action". Please use this list to determine whether your project requires consultation and to make your effects determination. For more guidance, use the Guideline for Consultation under Section 7 of the Endangered Species Act with the Caribbean Ecological Services Field Office by clicking here.

This species list is provided by:

Caribbean Ecological Services Field Office caribbean es@fws.gov
Post Office Box 491
Boqueron, PR 00622-0491
(786) 244-0081

Attachment(s):

- Official Species List
- USFWS National Wildlife Refuges and Fish Hatcheries
- Bald & Golden Eagles
- Migratory Birds
- Wetlands

OFFICIAL SPECIES LIST

This list is provided pursuant to Section 7 of the Endangered Species Act, and fulfills the requirement for Federal agencies to "request of the Secretary of the Interior information whether any species which is listed or proposed to be listed may be present in the area of a proposed action".

This species list is provided by:

Caribbean Ecological Services Field Office Post Office Box 491 Boqueron, PR 00622-0491 (787) 834-1600

PROJECT SUMMARY

Project Code: 2024-0021365 Project Name: PR-RGRW-04101

Project Type: New Constr - Above Ground

Project Description: The proposed activities for PR-RGRW-04101, consist of the purchase and

construction of two multi-tunnel greenhouses with two bays each. The greenhouses will be placed above ground and measure 32 feet by 158 feet, and it will be supported with galvanized steel pillars by immersion buried to a depth of 2 feet, so there will be ground disturbance. The water needed for the greenhouses will be provided by an existing water well on the property and the power needed to operate will be provided by existing solar panels. The project area is located at Carr 155 Km 60, Bo Pugnado Adentro within the Municipality of Vega Baja. Based on a review of historical aerial imagery, the general area has been used for agricultural

purposes for the past 5 years.

Project Location:

The approximate location of the project can be viewed in Google Maps: https://www.google.com/maps/@18.38467225,-66.41827477607042,14z



Counties: Vega Baja County, Puerto Rico

ENDANGERED SPECIES ACT SPECIES

There is a total of 1 threatened, endangered, or candidate species on this species list.

Species on this list should be considered in an effects analysis for your project and could include species that exist in another geographic area. For example, certain fish may appear on the species list because a project could affect downstream species.

IPaC does not display listed species or critical habitats under the sole jurisdiction of NOAA Fisheries¹, as USFWS does not have the authority to speak on behalf of NOAA and the Department of Commerce.

See the "Critical habitats" section below for those critical habitats that lie wholly or partially within your project area under this office's jurisdiction. Please contact the designated FWS office if you have questions.

1. <u>NOAA Fisheries</u>, also known as the National Marine Fisheries Service (NMFS), is an office of the National Oceanic and Atmospheric Administration within the Department of Commerce.

REPTILES

NAME STATUS

Puerto Rican Boa Chilabothrus inornatus

Endangered

No critical habitat has been designated for this species. Species profile: https://ecos.fws.gov/ecp/species/6628

General project design guidelines:

 $\frac{https://ipac.ecosphere.fws.gov/project/WSI4655OKJDAXIATJ7MWHPIY7I/documents/generated/7140.pdf$

CRITICAL HABITATS

THERE ARE NO CRITICAL HABITATS WITHIN YOUR PROJECT AREA UNDER THIS OFFICE'S JURISDICTION.

YOU ARE STILL REQUIRED TO DETERMINE IF YOUR PROJECT(S) MAY HAVE EFFECTS ON ALL ABOVE LISTED SPECIES.

USFWS NATIONAL WILDLIFE REFUGE LANDS AND FISH HATCHERIES

Any activity proposed on lands managed by the <u>National Wildlife Refuge</u> system must undergo a 'Compatibility Determination' conducted by the Refuge. Please contact the individual Refuges to discuss any questions or concerns.

THERE ARE NO REFUGE LANDS OR FISH HATCHERIES WITHIN YOUR PROJECT AREA.

BALD & GOLDEN EAGLES

Bald and golden eagles are protected under the Bald and Golden Eagle Protection Act¹ and the Migratory Bird Treaty Act².

Any person or organization who plans or conducts activities that may result in impacts to bald or golden eagles, or their habitats³, should follow appropriate regulations and consider implementing appropriate conservation measures, as described below.

- 1. The <u>Bald and Golden Eagle Protection Act</u> of 1940.
- 2. The Migratory Birds Treaty Act of 1918.
- 3. 50 C.F.R. Sec. 10.12 and 16 U.S.C. Sec. 668(a)

THERE ARE NO BALD AND GOLDEN EAGLES WITHIN THE VICINITY OF YOUR PROJECT AREA.

MIGRATORY BIRDS

Certain birds are protected under the Migratory Bird Treaty Act¹ and the Bald and Golden Eagle Protection Act².

Any person or organization who plans or conducts activities that may result in impacts to migratory birds, eagles, and their habitats³ should follow appropriate regulations and consider implementing appropriate conservation measures, as described below.

- 1. The Migratory Birds Treaty Act of 1918.
- 2. The <u>Bald and Golden Eagle Protection Act</u> of 1940.
- 3. 50 C.F.R. Sec. 10.12 and 16 U.S.C. Sec. 668(a)

THERE ARE NO FWS MIGRATORY BIRDS OF CONCERN WITHIN THE VICINITY OF YOUR PROJECT AREA.

WETLANDS

Impacts to <u>NWI wetlands</u> and other aquatic habitats may be subject to regulation under Section 404 of the Clean Water Act, or other State/Federal statutes.

For more information please contact the Regulatory Program of the local <u>U.S. Army Corps of</u> Engineers District.

Please note that the NWI data being shown may be out of date. We are currently working to update our NWI data set. We recommend you verify these results with a site visit to determine the actual extent of wetlands on site.

THERE ARE NO WETLANDS WITHIN YOUR PROJECT AREA.



United States Department of the Interior



FISH AND WILDLIFE SERVICE

Caribbean Ecological Services Field Office Post Office Box 491 Boqueron, PR 00622-0491

Phone: (787) 834-1600 Fax: (787) 851-7440 Email Address: <u>CARIBBEAN ES@FWS.GOV</u>

In Reply Refer To: November 30, 2023

Project code: 2024-0021365 Project Name: PR-RGRW-04101

Subject: Consistency letter for the project named 'PR-RGRW-04101' for specified threatened

and endangered species, that may occur in your proposed project location, pursuant to

the IPaC determination key titled Caribbean Determination Key (DKey).

Dear Applicant:

Thank you for using the assisted evaluation keys in IPaC. This letter is provided pursuant to the Service's authority under the Endangered Species Act of 1973, as amended (ESA) (87 Stat. 884; 16 U.S.C. 1531et seq.). On November 30, 2023, Patricia Carmenatty used the Caribbean DKey; dated October 12, 2023, in the U.S. Fish and Wildlife Service's online IPaC application to evaluate potential impacts to federally listed species, from a project named 'PR-RGRW-04101'. The project is located in Vega Baja County, Puerto Rico (shown below).

The approximate location of the project can be viewed in Google Maps: https://www.google.com/maps/@18.38467225,-66.41827477607042,14z



The following description was provided for the project 'PR-RGRW-04101':

The proposed activities for PR-RGRW-04101, consist of the purchase and construction of two multi-tunnel greenhouses with two bays each. The greenhouses will be placed above ground and measure 32 feet by 158 feet, and it will be supported with galvanized steel pillars by immersion buried to a depth of 2 feet, so there will be ground disturbance. The water needed for the greenhouses will be provided by an existing water well on the property and the power needed to operate will be provided by existing solar panels. The project area is located at Carr 155 Km 60, Bo Pugnado Adentro within the Municipality of Vega Baja. Based on a review of historical aerial imagery, the general area has been used for agricultural purposes for the past 5 years.

Based on your answers and the assistance of the Service's Caribbean DKey, you determined the proposed Action will have "No Effect" on the following species:

SpeciesListing StatusDeterminationPuerto Rican Boa (Chilabothrus inornatus)EndangeredNo effect

Thank you for informing the Service of your "No Effect" determination(s) for this project. No further consultation/coordination for this project is required for these species. However, be aware that reinitiation of consultation may be necessary if later modifications are made to the project so that it no longer meets the criteria or outcome described above, or if new information reveals effects of the action that could affect listed species or critical habitat in a manner or to an extent not previously considered, or if a new species is listed.

This letter serves as documentation of your consideration of the federally listed species as required under section 7 of the ESA. However, effects to the other federally listed species or critical habitat as listed below from the "IPaC print-out for the project" (see below) should be considered as part of your ESA review for the project.

The Service will notify you within 30 calendar days if we determine that this proposed Action does not meet the criteria for a "No Effect" (NE) determination for Federally listed species in the Caribbean. If we do not notify you within that timeframe, you may proceed with the Action under the terms of the NE concurrence provided here. This verification period allows the Caribbean Ecological Services Field Office to apply local knowledge to evaluate the Action, as we may identify a small subset of actions having unanticipated impacts. In such instances, the Caribbean Ecological Services Field Office may request additional information to verify the effects determination reached through the DKey.

Note: Projects located within the range of the Puerto Rican boa or the Virgin Islands tree boa might encounter these species during project activities. **This letter does not provide take to handle or move these species.** If relocation of the species is needed, please contact either the Puerto Rico Department of Natural Resources (DNER) at 787-724-5700, 787-230-5550, or 787-771-1124 for projects in Puerto Rico, or the Virgin Islands Department of Planning and Natural Resources, Division of Fish and Wildlife (DFW) at 340-775-6762 for projects in the Virgin Islands. Otherwise, contact the Caribbean Ecological Services Field Office (caribbean_es@fws.gov) to determine whether the consultation needs to be reinitiated.

If the proposed project is located within species range where a DKey has not been developed for those species, please follow the established guidance for initiating section 7 consultation Caribbean Ecological Services Field Office.

We appreciate your interest in protecting endangered species and their habitats. It is the Service's mission to work with others to conserve, protect, and enhance fish, wildlife, and plants and their habitats for the continuing benefit of our people. If you have any questions or require additional information, please contact our office at Caribbean_es@fws.gov.

Action Description

You provided to IPaC the following name and description for the subject Action.

1. Name

PR-RGRW-04101

2. Description

The following description was provided for the project 'PR-RGRW-04101':

The proposed activities for PR-RGRW-04101, consist of the purchase and construction of two multi-tunnel greenhouses with two bays each. The greenhouses will be placed above ground and measure 32 feet by 158 feet, and it will be supported with galvanized steel pillars by immersion buried to a depth of 2 feet, so there will be ground disturbance. The water needed for the greenhouses will be provided by an existing water well on the property and the power needed to operate will be provided by existing solar panels. The project area is located at Carr 155 Km 60, Bo Pugnado Adentro within the Municipality of Vega Baja. Based on a review of historical aerial imagery, the general area has been used for agricultural purposes for the past 5 years.

The approximate location of the project can be viewed in Google Maps: https://www.google.com/maps/@18.38467225,-66.41827477607042,14z



QUALIFICATION INTERVIEW

1. Is the proposed project an EPA Multi-Sector General Permit (MSGP) renewal for an existing project? (MSGP Fact Sheet)

No

2. Is the proposed project within an urban developed area? (i.e., cities, downtowns, shopping malls etc.)

Note: Urban and developed areas has one or more of the following characteristics: Presence of existing buildings, residential areas, and commercial establishments. Well-established infrastructure including roads, utilities, and urban facilities. High population density. Established neighborhoods and urban amenities ("urbanizaciones"). Developed landscape with paved surfaces, parking lots, and industrial areas. Signs of human activity and urbanization, such as shopping centers and recreational facilities. Location within the boundaries of a city or town ("casco urbano"). High concentration of built-up structures and limited open spaces. Aerial imagery might be requested to the applicant.

No

3. Does the proposed project consist of rehabilitation or demolition of existing single-family homes and buildings?

No

4. Does the proposed project consist of improvements to existing facilities?

Note: Examples of facilities are occupied single family homes, and buildings; existing recreational facilities, including the installation of roofs to existing basketball courts, etc.

No

5. Does the proposed project consist of repavement or repair of existing roads and installing transit signage or guardrails?

No

6. Does the proposed project consist of the construction of gutters and/or sidewalks along existing roads, and developments?

No

7. Does the proposed project consist of replacement or repair of existing bridges which include cutting vegetation or earth movement?

No

8. Does the proposed project consist of activities within existing Right of Ways (ROWs) along roads which include cutting vegetation or earth movement?

No

9. Is the proposed project located within a rural area covered by grassland (pasture lands "pastos")?

Yes

10. [Hidden Semantic] Does the proposed project intersect the Puerto Rican boa area of influence?

Automatically answered

Yes



Exhibit C: Field Visit Photos





Photo #: 1

Date: September 12, 2023

Description (include direction): General view of the area where the greenhouses will be installed, looking south.



Photo #: 2

Date: September 12, 2023

Description (include direction): General view of the area where the greenhouses will be installed, looking north.