

Environmental Review for Activity/Project that is Categorically Excluded Subject to Section 58.5 Pursuant to 24 CFR 58.35(a)

Project Information

Project Name: PR-RGRW-01757

HEROS Number: 900000010370359

State / Local Identifier:

Project Location: , Maricao, PR 00606

Additional Location Information:

Location centroid: Latitude 18.157107, longitude -66.877847 at the address given above. Cadastral: 263-000-010-15-000

Description of the Proposed Project [24 CFR 50.12 & 58.32; 40 CFR 1508.25]:

The project business is Monte Azul Inc. located at Km. 29.1 PR 128, Indiera Alta, Maricao, PR 00606. Project includes land acquisition and the purchase of farm equipment including an ATV.

Level of Environment Review Determination:

Categorically Excluded per 24 CFR 58.35(a), and subject to laws and authorities at §58.5:

Grant Number	HUD Program	Program Name	
B-17-DM-72-	Community Planning and	Community Development Block Grants	\$0.00
0001	Development (CPD)	(Disaster Recovery Assistance)	
B-18-DE-72-	Community Planning and	Community Development Block Grants	\$0.00
0001	Development (CPD)	(Disaster Recovery Assistance)	
B-18-DP-72-	Community Planning and	Community Development Block Grants	\$0.00
0001	Development (CPD)	(Disaster Recovery Assistance)	
B-19-DP-78-	Community Planning and	Community Development Block Grants	\$0.00
0002	Development (CPD)	(Disaster Recovery Assistance)	

Funding Information

Estimated Total HUD Funded Amount: \$48,443.69

Estimated Total Project Cost [24 CFR 58.2 (a) (5)]: \$48,443.69

Mitigation Measures and Conditions [CFR 1505.2(c)]:

Summarized below are all mitigation measures adopted by the Responsible Entity to reduce, avoid or eliminate adverse environmental impacts and to avoid non-compliance or non-conformance with the above-listed authorities and factors. These measures/conditions must be incorporated into project contracts, development agreements and other relevant documents. The staff responsible for implementing and monitoring mitigation measures should be clearly identified in the mitigation plan.

Law, Authority, or Factor	Mitigation Measure or Condition	Comments on Completed Measures	Complete
Endangered Species Act	Nationwide Standard Conservation Measures, USFWS Puerto Rico Boa Conservation Measures 2020: If a Puerto Rican Boa is found in the project activity site, work shall cease until the Boa moves off on its own. If the Boa does not move off, the CM shall contact the local office of the PRDNER (Puerto Rico Department of Natural and Environmental Resources) and ask for them to relocate the Boa.	N/A	

Determination:

	This categorically excluded activity/project converts to EXEMPT per Section 58.34(a)(12), because it does not require any mitigation for compliance with any listed statutes or authorities, nor requires any formal permit or license; Funds may be committed and drawn down after certification of this part for this (now) EXEMPT project; OR
	This categorically excluded activity/project cannot convert to Exempt status because one or more statutes or authorities listed at Section 58.5 requires formal consultation or mitigation. Complete consultation/mitigation protocol requirements, publish NOI/RROF and obtain "Authority to Use Grant Funds" (HUD 7015.16) per Section 58.70 and 58.71 before committing or drawing down any funds; OR
	This project is not categorically excluded OR, if originally categorically excluded, is now subject to a full Environmental Assessment according to Part 58 Subpart E due to extraordinary circumstances (Section 58.35(c)).
Prepa	rer Signature: Date: March 20, 2024

Name / Title / Organization: Ricardo Espiet Lopez / / Department of Housing - Puerto Rico

Responsible Entity Agency Official Signature:

Date: March 20, 2024

Name/ Title: Mónica M. Machuca Ríos / Permits and Environmental Compliance Specialist

This original, signed document and related supporting material must be retained on file by the Responsible Entity in an Environment Review Record (ERR) for the activity / project (ref: 24 CFR Part 58.38) and in accordance with recordkeeping requirements for the HUD program(s).

U.S. Department of Housing and Urban Development 451 Seventh Street, SW Washington, DC 20410 www.hud.gov espanol.hud.gov

Environmental Review for Activity/Project that is Categorically Excluded Subject to Section 58.5 Pursuant to 24 CFR 58.35(a)

Project Information

Project Name: PR-RGRW-01757
HEROS Number: 90000010370359
Responsible Entity (RE): Department of Housing - Puerto Rico, P.O. Box 21365 San Juan PR, 00928
State / Local Identifier:
RE Preparer: Ricardo Espiet Lopez
Certifying Office Monica M. Machuca Rios r:
Grant Recipient (if different than Responsible Ent ity):
Point of Contact:
Consultant (if applicabl HORNE LLP e):
Point of Contact: Paige Pilkinton

Project Location: , Maricao, PR 00606

Additional Location Information:

Location centroid: Latitude 18.157107, longitude -66.877847 at the address given above. Cadastral: 263-000-010-15-000

Direct Comments to:

Description of the Proposed Project [24 CFR 50.12 & 58.32; 40 CFR 1508.25]:

The project business is Monte Azul Inc. located at Km. 29.1 PR 128, Indiera Alta, Maricao, PR 00606. Project includes land acquisition and the purchase of farm equipment including an ATV.

Maps, photographs, and other documentation of project location and description: <u>PR-RGRW-01757 Site Map.pdf</u> <u>PR-RGRW-01757 IUGF.pdf</u>

Level of Environmental Review Determination:

Categorically Excluded per 24 CFR 58.35(a), and subject to laws and authorities at 58.5:

Determination:

	This categorically excluded activity/project converts to EXEMPT per Section 58.34(a)(12), because it does not require any mitigation for compliance with any listed statutes or authorities, nor requires any formal permit or license; Funds may be committed and drawn down after certification of this part for this (now) EXEMPT project; OR
✓	This categorically excluded activity/project cannot convert to Exempt status because one or more statutes or authorities listed at Section 58.5 requires formal consultation or mitigation. Complete consultation/mitigation protocol requirements, publish NOI/RROF and obtain "Authority to Use Grant Funds" (HUD 7015.16) per Section 58.70 and 58.71 before committing or drawing down any funds; OR
	This project is not categorically excluded OR, if originally categorically excluded, is now subject to a full Environmental Assessment according to Part 58 Subpart E due to extraordinary circumstances (Section 58.35(c)).

Approval Documents:

<u>01757-SIG-PAGE(1).pdf</u> <u>01757-SIG-PAGE.pdf</u>

7015.15 certified by Certifying Officer on:

7015.16 certified by Authorizing Officer on:

Funding Information

Grant / Project Identification Number	HUD Program	Program Name	Funding Amount
B-17-DM-72-0001	Community Planning and Development (CPD)	Community Development Block Grants (Disaster Recovery Assistance)	\$0.00
B-18-DE-72-0001	Community Planning and Development (CPD)	Community Development Block Grants (Disaster Recovery Assistance)	\$0.00
B-18-DP-72-0001	Community Planning and Development (CPD)	Community Development Block Grants (Disaster Recovery Assistance)	\$0.00
B-19-DP-78-0002	Community Planning and Development (CPD)	Community Development Block Grants (Disaster Recovery Assistance)	\$0.00

Estimated Total HUD Funded, Assisted or Insured Amount: \$48,443.69

Estimated Total Project Cost:

\$48,443.69

Compliance with 24 CFR §50.4, §58.5 and §58.6 Laws and Authorities

Compliance Factors : Statutes, Executive Orders, and Regulations listed at 24 CFR §50.4, §58.5, and §58.6	Are formal compliance steps or mitigation required?	Compliance determination (See Appendix A for source determinations)
STATUTES, EXECUTIVE ORD	DERS, AND REGULATIO	NS LISTED AT 24 CFR §50.4 & § 58.6
Airport Hazards Clear Zones and Accident Potential Zones; 24 CFR Part 51 Subpart D	□ Yes ☑ No	The nearest airport RPZ/CZ is approximately 95,900.3 feet away. The project site is not within 15,000 feet of a military airport or 2,500 feet of a civilian airport. The project is in compliance with Airport Hazards requirements.
Coastal Barrier Resources Act Coastal Barrier Resources Act, as amended by the Coastal Barrier Improvement Act of 1990 [16 USC 3501]	□ Yes 🗹 No	This project is not located in a CBRS Unit. It is 73,489 feet from a protected area. Therefore, this project has no potential to impact a CBRS Unit and is in compliance with the Coastal Barrier Resources Act.
Flood Insurance Flood Disaster Protection Act of 1973 and National Flood Insurance	□ Yes ☑ No	Flood Map Number 72000C1045H, effective on 4/19/2005: The structure or insurable property is not located in a

Reform Act of 1994 [42 USC 4001- 4128 and 42 USC 5154a]		FEMA-designated Special Flood Hazard Area. While flood insurance may not be mandatory in this instance, HUD recommends that all insurable structures maintain flood insurance under the National Flood Insurance Program (NFIP). The project is in compliance with flood insurance
STATUTES, EXECUTIVE ORD	LERS, AND REGULATIO	requirements.
Air Quality Clean Air Act, as amended, particularly section 176(c) & (d); 40 CFR Parts 6, 51, 93	☐ Yes ☑ No	Based on the project description, this project includes no activities that would require further evaluation under the Clean Air Act. The project is in compliance with the Clean Air Act.
Coastal Zone Management Act Coastal Zone Management Act, sections 307(c) & (d)	□ Yes ☑ No	The project is located 55,366.5 feet from the coastal zone. This project is not located in or does not affect a Coastal Zone as defined in the state Coastal Management Plan. The project is in compliance with the Coastal Zone Management Act.
Contamination and Toxic Substances 24 CFR 50.3(i) & 58.5(i)(2)]	□ Yes ☑ No	Site contamination was evaluated as follows: None of the above. On-site or nearby toxic, hazardous, or radioactive substances that could affect the health and safety of project occupants or conflict with the intended use of the property were not found. The project is in compliance with contamination and toxic substances requirements. The environmental field observation did not note any items of concern. See the attached environmental field observation report.
Endangered Species Act Endangered Species Act of 1973, particularly section 7; 50 CFR Part 402	☑ Yes □ No	This project May Affect, but is Not Likely to Adversely Affect, listed species, and informal consultation was conducted. With mitigation, identified in the mitigation section of this review, the project will be in compliance with the Endangered Species Act.
Explosive and Flammable Hazards Above-Ground Tanks)[24 CFR Part 51 Subpart C	□ Yes ☑ No	Based on the project description the project includes no activities that would require further evaluation under this

		section. The project is in compliance
		with explosive and flammable hazard
		requirements.
Farmlands Protection	🗆 Yes 🗹 No	This project does not include any
Farmland Protection Policy Act of		activities that could potentially convert
1981, particularly sections 1504(b)		agricultural land to a non-agricultural
and 1541; 7 CFR Part 658		use. The project is in compliance with
		the Farmland Protection Policy Act.
Floodplain Management	🗆 Yes 🗹 No	The following exception applies, so the
Executive Order 11988, particularly		project is in compliance with Executive
section 2(a); 24 CFR Part 55		Order 11988: 55.12(c)(3), The approval
		of financial assistance for restoring and
		preserving the natural and beneficial
		functions and values of floodplains and
		wetlands, including through acquisition
		of such floodplain and wetlands
		property, but only if:(i) The property is
		cleared of all existing structures and
		related improvements;(ii) The property
		is dedicated for permanent use for flood
		control, wetlands protection, park land,
		or open space; and (iii) A permanent
		covenant or comparable restriction is
		placed on the property's continued use
		to preserve the floodplain or wetlands
		from future development.
Historic Preservation	🗆 Yes 🗹 No	Based on the project description the
National Historic Preservation Act of		project is covered by a Programmatic
1966, particularly sections 106 and		Agreement that includes an applicable
110; 36 CFR Part 800		exemption that exempts this project
		from the requirements of Section 106.
		The project is in compliance with
		Section 106.
Noise Abatement and Control	🗆 Yes 🗹 No	Based on the project description, this
Noise Control Act of 1972, as		project includes no activities that would
amended by the Quiet Communities		require further evaluation under HUD's
Act of 1978; 24 CFR Part 51 Subpart		noise regulation. The project is in
B		compliance with HUD's Noise
		regulation.
Sole Source Aquifers	🗆 Yes 🗹 No	Based on the project description, the
Safe Drinking Water Act of 1974, as		project consists of activities that are
amended, particularly section		unlikely to have an adverse impact on
1424(e); 40 CFR Part 149		groundwater resources. The project is in
		compliance with Sole Source Aquifer
		requirements. According to EPA, there
L	I	

Environmental Justice Executive Order 12898	□ Yes ☑ No	No adverse environmental impacts were identified in the project's total environmental review. The project is in compliance with Executive Order 12898.	
	ENVIRONMENTAL J		
HUD HC	OUSING ENVIRONMEN	ITAL STANDARDS	
		and Scenic River. The project is in compliance with the Wild and Scenic Rivers Act.	
Wild and Scenic Rivers Act Wild and Scenic Rivers Act of 1968, particularly section 7(b) and (c)	□ Yes ☑ No	This project is not within proximity of a NWSRS river. The project is located 378,448.8 feet from the nearest Wild	
Wetlands Protection Executive Order 11990, particularly sections 2 and 5	□ Yes ☑ No	Rico. Based on the project description this project includes no activities that would require further evaluation under this section. The project is in compliance with Executive Order 11990.	
		are no sole source aquifers in Puerto	

Mitigation Measures and Conditions [40 CFR 1505.2(c)]:

Summarized below are all mitigation measures adopted by the Responsible Entity to reduce, avoid or eliminate adverse environmental impacts and to avoid non-compliance or non-conformance with the above-listed authorities and factors. These measures/conditions must be incorporated into project contracts, development agreements and other relevant documents. The staff responsible for implementing and monitoring mitigation measures should be clearly identified in the mitigation plan.

Law, Authority, or Factor	Mitigation Measure or Condition	Comments on Completed Measures	Mitigation Plan	Complete
Endangered	Nationwide Standard	N/A		
Species Act	Conservation Measures, USFWS			
	Puerto Rico Boa Conservation			
	Measures 2020:			
	If a Puerto Rican Boa is found in			
	the project activity site, work			
	shall cease until the Boa moves			
	off on its own. If the Boa does not			
	move off, the CM shall contact			
	the local office of the PRDNER			
	(Puerto Rico Department of			
	Natural and Environmental			

Resources) and ask for them to		
relocate the Boa.		

Project Mitigation Plan

Nationwide Standard Conservation Measures, USFWS Puerto Rico Boa Conservation Measures 2020: If a Puerto Rican Boa is found in the project activity site, work shall cease until the Boa moves off on its own. If the Boa does not move off, the CM shall contact the local office of the PRDNER (Puerto Rico Department of Natural and Environmental Resources) and ask for them to relocate the Boa.

Supporting documentation on completed measures

APPENDIX A: Related Federal Laws and Authorities

Airport Hazards

General policy	Legislation	Regulation
It is HUD's policy to apply standards to		24 CFR Part 51 Subpart D
prevent incompatible development		
around civil airports and military airfields.		

1. To ensure compatible land use development, you must determine your site's proximity to civil and military airports. Is your project within 15,000 feet of a military airport or 2,500 feet of a civilian airport?

✓ No

Based on the response, the review is in compliance with this section. Document and upload the map showing that the site is not within the applicable distances to a military or civilian airport below

Yes

Screen Summary

Compliance Determination

The nearest airport RPZ/CZ is approximately 95,900.3 feet away. The project site is not within 15,000 feet of a military airport or 2,500 feet of a civilian airport. The project is in compliance with Airport Hazards requirements.

Supporting documentation

PR-RGRW-01757 Airports.pdf

Are formal compliance steps or mitigation required?

Yes

Coastal Barrier Resources

General requirements	Legislation	Regulation
HUD financial assistance may not be	Coastal Barrier Resources Act	
used for most activities in units of the	(CBRA) of 1982, as amended by	
Coastal Barrier Resources System	the Coastal Barrier Improvement	
(CBRS). See 16 USC 3504 for limitations	Act of 1990 (16 USC 3501)	
on federal expenditures affecting the		
CBRS.		

1. Is the project located in a CBRS Unit?

✓ No

Document and upload map and documentation below.

Yes

Screen Summary

Compliance Determination

This project is not located in a CBRS Unit. It is 73,489 feet from a protected area. Therefore, this project has no potential to impact a CBRS Unit and is in compliance with the Coastal Barrier Resources Act.

Supporting documentation

PR-RGRW-01757 CBRS.pdf

Are formal compliance steps or mitigation required?

Yes

Flood Insurance

General requirements	Legislation	Regulation
Certain types of federal financial assistance may not be	Flood Disaster	24 CFR 50.4(b)(1)
used in floodplains unless the community participates	Protection Act of 1973	and 24 CFR 58.6(a)
in National Flood Insurance Program and flood	as amended (42 USC	and (b); 24 CFR
insurance is both obtained and maintained.	4001-4128)	55.1(b).

1. Does this project involve <u>financial assistance for construction, rehabilitation, or</u> <u>acquisition of a mobile home, building, or insurable personal property</u>?

No. This project does not require flood insurance or is excepted from flood insurance.

✓ Yes

2. Upload a FEMA/FIRM map showing the site here:

PR-RGRW-01757 Flood Map.pdf

The Federal Emergency Management Agency (FEMA) designates floodplains. The <u>FEMA</u> <u>Map Service Center</u> provides this information in the form of FEMA Flood Insurance Rate Maps (FIRMs). For projects in areas not mapped by FEMA, use the best available information to determine floodplain information. Include documentation, including a discussion of why this is the best available information for the site. Provide FEMA/FIRM floodplain zone designation, panel number, and date within your documentation.

Is the structure, part of the structure, or insurable property located in a FEMAdesignated Special Flood Hazard Area?

🗸 No

Based on the response, the review is in compliance with this section.

Yes

4. While flood insurance is not mandatory for this project, HUD strongly recommends that all insurable structures maintain flood insurance under the National Flood Insurance Program (NFIP). Will flood insurance be required as a mitigation measure or condition?

03/20/2024 15:07

Yes

✓ No

Screen Summary

Compliance Determination

Flood Map Number 72000C1045H, effective on 4/19/2005: The structure or insurable property is not located in a FEMA-designated Special Flood Hazard Area. While flood insurance may not be mandatory in this instance, HUD recommends that all insurable structures maintain flood insurance under the National Flood Insurance Program (NFIP). The project is in compliance with flood insurance requirements.

Supporting documentation

Are formal compliance steps or mitigation required?

Yes

Air Quality

General requirements	Legislation	Regulation
The Clean Air Act is administered	Clean Air Act (42 USC 7401 et	40 CFR Parts 6, 51
by the U.S. Environmental	seq.) as amended particularly	and 93
Protection Agency (EPA), which	Section 176(c) and (d) (42 USC	
sets national standards on	7506(c) and (d))	
ambient pollutants. In addition,		
the Clean Air Act is administered		
by States, which must develop		
State Implementation Plans (SIPs)		
to regulate their state air quality.		
Projects funded by HUD must		
demonstrate that they conform		
to the appropriate SIP.		

1. Does your project include new construction or conversion of land use facilitating the development of public, commercial, or industrial facilities OR five or more dwelling units?

Yes

✓ No

Based on the response, the review is in compliance with this section.

Screen Summary

Compliance Determination

Based on the project description, this project includes no activities that would require further evaluation under the Clean Air Act. The project is in compliance with the Clean Air Act.

Supporting documentation

Are formal compliance steps or mitigation required?

- Yes
- ✓ No

Coastal Zone Management Act

General requirements	Legislation	Regulation
Federal assistance to applicant	Coastal Zone Management	15 CFR Part 930
agencies for activities affecting	Act (16 USC 1451-1464),	
any coastal use or resource is	particularly section 307(c)	
granted only when such	and (d) (16 USC 1456(c) and	
activities are consistent with	(d))	
federally approved State		
Coastal Zone Management Act		
Plans.		

1. Is the project located in, or does it affect, a Coastal Zone as defined in your state Coastal Management Plan?

Yes

✓ No

Based on the response, the review is in compliance with this section. Document and upload all documents used to make your determination below.

Screen Summary

Compliance Determination

The project is located 55,366.5 feet from the coastal zone. This project is not located in or does not affect a Coastal Zone as defined in the state Coastal Management Plan. The project is in compliance with the Coastal Zone Management Act.

Supporting documentation

PR-RGRW-01757 CZM.pdf

Are formal compliance steps or mitigation required?

Yes

Contamination and Toxic Substances

General requirements	Legislation	Regulations
It is HUD policy that all properties that are being		24 CFR 58.5(i)(2)
proposed for use in HUD programs be free of		24 CFR 50.3(i)
hazardous materials, contamination, toxic		
chemicals and gases, and radioactive		
substances, where a hazard could affect the		
health and safety of the occupants or conflict		
with the intended utilization of the property.		

1. How was site contamination evaluated? Select all that apply. Document and upload documentation and reports and evaluation explanation of site contamination below.

American Society for Testing and Materials (ASTM) Phase I Environmental Site Assessment (ESA) ASTM Phase II ESA Remediation or clean-up plan ASTM Vapor Encroachment Screening

✓ None of the Above

2. Were any on-site or nearby toxic, hazardous, or radioactive substances found that could affect the health and safety of project occupants or conflict with the intended use of the property? (Were any recognized environmental conditions or RECs identified in a Phase I ESA and confirmed in a Phase II ESA?)

✓ No

Explain: There are no toxic sites within 3,000 feet of the applicant location.

Based on the response, the review is in compliance with this section.

Yes

Screen Summary

Compliance Determination

Site contamination was evaluated as follows: None of the above. On-site or nearby toxic, hazardous, or radioactive substances that could affect the health and safety of project occupants or conflict with the intended use of the property were not found. The

03/20/2024 15:07

project is in compliance with contamination and toxic substances requirements. The environmental field observation did not note any items of concern. See the attached environmental field observation report.

Supporting documentation

PR-RGRW-01757 EFOR.docx PR-RGRW-01757 Toxics.pdf

Are formal compliance steps or mitigation required?

Yes

Endangered Species

General requirements	ESA Legislation	Regulations
Section 7 of the Endangered Species Act (ESA)	The Endangered	50 CFR Part
mandates that federal agencies ensure that	Species Act of 1973	402
actions that they authorize, fund, or carry out	(16 U.S.C. 1531 et	
shall not jeopardize the continued existence of	seq.); particularly	
federally listed plants and animals or result in	section 7 (16 USC	
the adverse modification or destruction of	1536).	
designated critical habitat. Where their actions		
may affect resources protected by the ESA,		
agencies must consult with the Fish and Wildlife		
Service and/or the National Marine Fisheries		
Service ("FWS" and "NMFS" or "the Services").		

1. Does the project involve any activities that have the potential to affect specifies or habitats?

No, the project will have No Effect due to the nature of the activities involved in the project.

No, the project will have No Effect based on a letter of understanding, memorandum of agreement, programmatic agreement, or checklist provided by local HUD office

 ✓ Yes, the activities involved in the project have the potential to affect species and/or habitats.

2. Are federally listed species or designated critical habitats present in the action area?

No, the project will have No Effect due to the absence of federally listed species and designated critical habitat

✓ Yes, there are federally listed species or designated critical habitats present in the action area.

3. What effects, if any, will your project have on federally listed species or designated critical habitat?

No Effect: Based on the specifics of both the project and any federally listed species in the action area, you have determined that the project will have absolutely no effect on listed species or critical habitat. in the action area.

 May Affect, Not Likely to Adversely Affect: Any effects that the project may have on federally listed species or critical habitats would be beneficial, discountable, or insignificant.

Likely to Adversely Affect: The project may have negative effects on one or more listed species or critical habitat.

4. Informal Consultation is required

Section 7 of ESA (16 USC. 1536) mandates consultation to resolve potential impacts to endangered and threatened species and critical habitats. If a HUD-assisted project may affect any federally listed endangered or threatened species or critical habitat, then compliance is required with Section 7. See 50 CFR Part 402 Subpart B Consultation Procedures.

Did the Service(s) concur with the finding that the project is Not Likely to Adversely Affect?

✓ Yes, the Service(s) concurred with the finding.

Based on the response, the review is in compliance with this section. Document and upload the following below:

- (1) A biological evaluation or equivalent document
- (2) Concurrence(s) from FWS and/or NMFS
- (3) Any other documentation of informal consultation

Exception: If finding was made based on procedures provided by a letter of understanding, memorandum of agreement, programmatic agreement, or checklist provided by local HUD office, provide whatever documentation is mandated by that agreement.

No, the Service(s) did not concur with the finding.

6. For the project to be brought into compliance with this section, all adverse impacts must be mitigated. Explain in detail the exact measures that must be implemented to mitigate for the impact or effect, including the timeline for implementation. This information will be automatically included in the Mitigation summary for the environmental review. If negative effects cannot be mitigated, cancel the project using the button at the bottom of this screen.

✓ Mitigation as follows will be implemented:

Nationwide Standard Conservation Measures, USFWS Puerto Rico Boa Conservation Measures 2020: If a Puerto Rican Boa is found in the project activity site, work shall cease until the Boa moves off on its own. If the Boa does not move off, the CM shall contact the local office of the PRDNER (Puerto Rico Department of Natural and Environmental Resources) and ask for them to relocate the Boa.

No mitigation is necessary.

Screen Summary

Compliance Determination

This project May Affect, but is Not Likely to Adversely Affect, listed species, and informal consultation was conducted. With mitigation, identified in the mitigation section of this review, the project will be in compliance with the Endangered Species Act.

Supporting documentation

PR-RGRW-01757 USFWS concurence letter.pdf 20240122_Conservation measures_PR boa.pdf PR-RGRW-01757 Site Map(1).pdf PR-RGRW-01757 Endangered Species.pdf

Are formal compliance steps or mitigation required?

✓ Yes

No

Explosive and Flammable Hazards

	General requirements	Legislation	Regulation
н	UD-assisted projects must meet	N/A	24 CFR Part 51
Ac	cceptable Separation Distance (ASD)		Subpart C
re	quirements to protect them from		
ex	plosive and flammable hazards.		

1. Is the proposed HUD-assisted project itself the development of a hazardous facility (a facility that mainly stores, handles or processes flammable or combustible chemicals such as bulk fuel storage facilities and refineries)?

✓ No

Yes

2. Does this project include any of the following activities: development, construction, rehabilitation that will increase residential densities, or conversion?

✓ No

Based on the response, the review is in compliance with this section.

Yes

Screen Summary

Compliance Determination

Based on the project description the project includes no activities that would require further evaluation under this section. The project is in compliance with explosive and flammable hazard requirements.

Supporting documentation

Are formal compliance steps or mitigation required?

Yes

Farmlands Protection

General requirements	Legislation	Regulation
The Farmland Protection	Farmland Protection Policy	<u>7 CFR Part 658</u>
Policy Act (FPPA) discourages	Act of 1981 (7 U.S.C. 4201	
federal activities that would	et seq.)	
convert farmland to		
nonagricultural purposes.		

1. Does your project include any activities, including new construction, acquisition of undeveloped land or conversion, that could convert agricultural land to a non-agricultural use?

Yes

✓ No

If your project includes new construction, acquisition of undeveloped land or conversion, explain how you determined that agricultural land would not be converted:

The current land use is for agricultural purposes, and the land will continue to be used for agriculture.

Based on the response, the review is in compliance with this section. Document and upload all documents used to make your determination below.

Screen Summary

Compliance Determination

This project does not include any activities that could potentially convert agricultural land to a non-agricultural use. The project is in compliance with the Farmland Protection Policy Act.

Supporting documentation

PR-RGRW-01757 Farmlands.pdf

Are formal compliance steps or mitigation required?

Yes

✓ No

03/20/2024 15:07

Floodplain Management

General Requirements	Legislation	Regulation
Executive Order 11988,	Executive Order 11988	24 CFR 55
Floodplain Management,		
requires federal activities to		
avoid impacts to floodplains		
and to avoid direct and		
indirect support of floodplain		
development to the extent		
practicable.		

1. Do any of the following exemptions apply? Select the applicable citation? [only one selection possible]

✓ 55.12(c)(3)
55.12(c)(4)
55.12(c)(5)
55.12(c)(6)
55.12(c)(7)
55.12(c)(8)
55.12(c)(9)
55.12(c)(10)
55.12(c)(11)
None of the above

Based on the response, the review is in compliance with this section.

Screen Summary

Compliance Determination

The following exception applies, so the project is in compliance with Executive Order 11988: 55.12(c)(3), The approval of financial assistance for restoring and preserving the natural and beneficial functions and values of floodplains and wetlands, including through acquisition of such floodplain and wetlands property, but only if:(i) The property is cleared of all existing structures and related improvements;(ii) The property is dedicated for permanent use for flood control, wetlands protection, park land, or open space; and (iii) A permanent covenant or comparable restriction is placed on the property's continued use to preserve the floodplain or wetlands from future development.

Supporting documentation

PR-RGRW-01757 ABFE.pdf

Are formal compliance steps or mitigation required?

Yes

Historic Preservation

General requirements	Legislation	Regulation
Regulations under	Section 106 of the	36 CFR 800 "Protection of Historic
Section 106 of the	National Historic	Properties"
National Historic	Preservation Act	https://www.govinfo.gov/content/pkg/CF
Preservation Act	(16 U.S.C. 470f)	R-2012-title36-vol3/pdf/CFR-2012-title36-
(NHPA) require a		vol3-part800.pdf
consultative process		
to identify historic		
properties, assess		
project impacts on		
them, and avoid,		
minimize, or mitigate		
adverse effects		

Threshold

Is Section 106 review required for your project?

 No, because the project consists solely of activities listed as exempt in a Programmatic Agreement (PA). (See the PA Database to find applicable PAs.) No, because the project consists solely of activities included in a No Potential to Cause Effects memo or other determination [36 CFR 800.3(a)(1)].
Yes, because the project includes activities with potential to cause effects (direct or indirect).

Threshold (a). Either upload the PA below or provide a link to it here:

https://www.hudexchange.info/sites/onecpd/assets/File/PR-FEMA-Prototype-2019-PA-Section-106.pdf Upload exemption(s) below or copy and paste all applicable text here:

Stipulations I.A.7.i and I.A.7.j STIPULATIONS- I. GENERAL A. Applicability 7. FEMA has determined that the following types of activities have limited or no potential to affect historic properties and FEMA has no further Section 106 responsibilities with regards to them, pursuant to 36 CFR s. 800.3(a)(1): i. Funding the administrative action of acquisition or lease of existing facilities where planned uses conform to past use or local land use requirements. j. Funding the administrative action of acquiring properties in acquisition projects, including the real estate transaction Based on the response, the review is in compliance with this section.

Screen Summary

Compliance Determination

Based on the project description the project is covered by a Programmatic Agreement that includes an applicable exemption that exempts this project from the requirements of Section 106. The project is in compliance with Section 106.

Supporting documentation

PR-RGRW-01757 Historic Map.pdf

Are formal compliance steps or mitigation required?

Yes

Noise Abatement and Control

General requirements	Legislation	Regulation
HUD's noise regulations protect	Noise Control Act of 1972	Title 24 CFR 51
residential properties from		Subpart B
excessive noise exposure. HUD	General Services Administration	
encourages mitigation as	Federal Management Circular	
appropriate.	75-2: "Compatible Land Uses at	
	Federal Airfields"	

1. What activities does your project involve? Check all that apply:

New construction for residential use

Rehabilitation of an existing residential property

A research demonstration project which does not result in new construction or reconstruction

An interstate land sales registration

Any timely emergency assistance under disaster assistance provision or appropriations which are provided to save lives, protect property, protect public health and safety, remove debris and wreckage, or assistance that has the effect of restoring facilities substantially as they existed prior to the disaster

✓ None of the above

Screen Summary

Compliance Determination

Based on the project description, this project includes no activities that would require further evaluation under HUD's noise regulation. The project is in compliance with HUD's Noise regulation.

Supporting documentation

Are formal compliance steps or mitigation required?

- Yes
- ✓ No

03/20/2024 15:07

Sole Source Aquifers

General requirements	Legislation	Regulation
The Safe Drinking Water Act of 1974	Safe Drinking Water	40 CFR Part 149
protects drinking water systems	Act of 1974 (42 U.S.C.	
which are the sole or principal	201, 300f et seq., and	
drinking water source for an area	21 U.S.C. 349)	
and which, if contaminated, would		
create a significant hazard to public		
health.		

1. Does the project consist solely of acquisition, leasing, or rehabilitation of an existing building(s)?

✓ Yes

Based on the response, the review is in compliance with this section.

No

Screen Summary

Compliance Determination

Based on the project description, the project consists of activities that are unlikely to have an adverse impact on groundwater resources. The project is in compliance with Sole Source Aquifer requirements. According to EPA, there are no sole source aquifers in Puerto Rico.

Supporting documentation

Are formal compliance steps or mitigation required?

Yes

✓ No

03/20/2024 15:07

Wetlands Protection

General requirements	Legislation	Regulation
Executive Order 11990 discourages direct or	Executive Order	24 CFR 55.20 can be
indirect support of new construction impacting	11990	used for general
wetlands wherever there is a practicable		guidance regarding
alternative. The Fish and Wildlife Service's		the 8 Step Process.
National Wetlands Inventory can be used as a		
primary screening tool, but observed or known		
wetlands not indicated on NWI maps must also		
be processed Off-site impacts that result in		
draining, impounding, or destroying wetlands		
must also be processed.		

1. Does this project involve new construction as defined in Executive Order 11990, expansion of a building's footprint, or ground disturbance? The term "new construction" shall include draining, dredging, channelizing, filling, diking, impounding, and related activities and any structures or facilities begun or authorized after the effective date of the Order

✓ No

Based on the response, the review is in compliance with this section.

Yes

Screen Summary

Compliance Determination

Based on the project description this project includes no activities that would require further evaluation under this section. The project is in compliance with Executive Order 11990.

Supporting documentation

PR-RGRW-01757 Wetlands.pdf

Are formal compliance steps or mitigation required?

Yes

Wild and Scenic Rivers Act

General requirements	Legislation	Regulation
The Wild and Scenic Rivers Act	The Wild and Scenic Rivers	36 CFR Part 297
provides federal protection for	Act (16 U.S.C. 1271-1287),	
certain free-flowing, wild, scenic	particularly section 7(b) and	
and recreational rivers	(c) (16 U.S.C. 1278(b) and (c))	
designated as components or		
potential components of the		
National Wild and Scenic Rivers		
System (NWSRS) from the effects		
of construction or development.		

1. Is your project within proximity of a NWSRS river?

✓ No

Yes, the project is in proximity of a Designated Wild and Scenic River or Study Wild and Scenic River.

Yes, the project is in proximity of a Nationwide Rivers Inventory (NRI) River.

Screen Summary

Compliance Determination

This project is not within proximity of a NWSRS river. The project is located 378,448.8 feet from the nearest Wild and Scenic River. The project is in compliance with the Wild and Scenic Rivers Act.

Supporting documentation

PR-RGRW-01757 W S Rivers.pdf

Are formal compliance steps or mitigation required?

Yes

Environmental Justice

General requirements	Legislation	Regulation
Determine if the project	Executive Order 12898	
creates adverse environmental		
impacts upon a low-income or		
minority community. If it		
does, engage the community		
in meaningful participation		
about mitigating the impacts		
or move the project.		

HUD strongly encourages starting the Environmental Justice analysis only after all other laws and authorities, including Environmental Assessment factors if necessary, have been completed.

1. Were any adverse environmental impacts identified in any other compliance review portion of this project's total environmental review?

Yes

✓ No

Based on the response, the review is in compliance with this section.

Screen Summary

Compliance Determination

No adverse environmental impacts were identified in the project's total environmental review. The project is in compliance with Executive Order 12898.

Supporting documentation

Are formal compliance steps or mitigation required?

- Yes
- ✓ No



DEPARTAMENTO DE LA VIVIENDA PROGRAMA RENACER AGRÍCOLA DE PUERTO RICO – AGRICULTURA URBANA Y RURAL FORMULARIO SOBRE USO PREVISTO DE LOS FONDOS

Yo, Andrew Michael Hermann Holland, representante autorizado/a para el negocio Monte Azul Inc., con el Caso Número PR-RGRW-01757 para el Programa Renacer Agrícola de Puerto Rico – Agricultura Urbana y Rural (**Programa Renacer Agrícola**), por la presente reconozco que fondos de subvención por la suma de \$48,443.69 se usarán de conformidad con el uso de fondos descrito a continuación.

Además, reconozco que, como parte del proceso de revisión de recibos, el Formulario sobre Uso Previsto de los Fondos será comparado con los recibos recopilados para verificar el cumplimiento con la información provista en dicho formulario.

Item		Equipment Expense Type RGRW	Unmet Need	Initials
ATV		Farm Equipment (Regrow Only)	\$10,383.69	AH
TERRENO CUERDAS	22	Land (Regrow Only)	\$38,060.00	AH

\$48,443.69

Total de Uso Previsto de los Fondos

Además, reconozco y entiendo que:

- El incumplimiento con el uso previsto de los fondos descrito en este Formulario podría requerir el pago de los fondos a Departamento de la Vivienda.
- Los fondos del Programa Renacer Agrícola solo pueden ser utilizados para actividades elegibles y el uso permitido de los fondos, según se establece en las Guías del Programa Renacer Agrícola.
- El Formulario sobre Uso Previsto de los Fondos será revisado por el equipo del Programa Renacer Agrícola y, **si es aprobado**, será el formulario oficial que se utilizará durante el proceso de revisión de los recibos.

Andrew Michael Hermann Holland

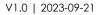
ander Afen

11/22/2023

Nombre

Firma

Fecha





CDBG-DR PROGRAM

Re-Grow PR Urban-Rural Agriculture (RGRW) Program

ENVIRONMENTAL FIELD OBSERVATION REPORT

Application General Information				
Application No.:	PR-RGRW-01757	Applicant Name:	Monte Azul Inc.	
PROPERTY INFORMATION				

Property Address: Km. 29.1 PR 128, Indiera Alta, Maricao, PR 00606

Latitude:	18.15711	Longitude:	-66.87785
Property Type:	Farm	Year Built:	2003
Number of Buildings:	1	Are Utilities Connected?	No

Property Remarks:

The scope of work for this project is land acquisition for farming. There is a shed on the land being acquired. Photos provided of the shed and the areas where crops will be planted. Rear of shed is inaccessible for photos due to being on a steep slope.

Is there evidence of damage from a previous disaster?

No

Damage Remarks:

Click or tap here to enter text.

SIGNATURES OF INSPECTION REPORT

Environmental Inspector:

Blas Guernica Printed Name

Signature

12-14-2023

Date

Environmental Observations		
Item	Observation	Remarks
Are there any signs of poor housekeeping on the site? (mounds of rubble, garbage, or solid waste or improperly stored household quantities of petroleum products, pesticides, paints, thinners, cleaning fluids, automotive batteries, damaged, abandoned, and/or dangerous vehicles or other motorized equipment; pits, pools, lagoons, or ponds of hazardous substances or petroleum products located on the site)	☐ Yes ⊠ No	
Are there any 55-gallon drums or containers visible on the site?	☐ Yes ⊠ No	
If drums located, are they leaking?	⊠ N/A □ Yes □ No	
Are there any signs of petroleum underground storage tanks (PUSTs) on the site?	☐ Yes ⊠ No	
Are there any UST locations visible from the site?	☐ Yes ⊠ No	
Are there any signs of above-ground storage tanks (ASTs) on the site, or immediate adjacent visible sites?	⊠ Yes □ No	There are two cisterns.
Are there any signs of surface staining?	☐ Yes ☐ No	
Are there any ground water monitoring or injection wells on the site?	☐ Yes ☐ No	
Is there evidence of a faulty septic system on the site?	☐ Yes ☐ No	
Is there any permanent standing water, such as a pond or stream, located on the site? (Do not include run-off or ponding from recent weather events.)	⊠ Yes □ No	A stream runs through the land being acquired.
Is there any distressed vegetation on the site?	☐ Yes ⊠ No	
Does the subject lot have water frontage?	☐ Yes ⊠ No	
Is there any visible apparent indication of other environmental conditions?	☐ Yes ⊠ No	
Is there any visible apparent evidence of lead-based paint or hazardous materials present in the structure?	☐ Yes ⊠ No	
Are there other unusual conditions on site? (Explain in attached supporting material. Please take photographs, if possible.)	☐ Yes ⊠ No	
Is the structure 45 years or older?	☐ Yes ⊠ No	
Is the applicant aware of any significant historical events or persons associated with the structure; or does the home have a historic marker?	☐ Yes ⊠ No	

CDBG-DR Program Re-Grow PR Urban-Rural Agriculture Program Environmental Field Observation Report Page 3 / 7

REQUIRED PHOTOS



INACCESSIBLE

Front of Property

Rear of Property



Left Side of Property

Right Side of Property

CDBG-DR Program Re-Grow PR Urban-Rural Agriculture Program Environmental Field Observation Report Page 4 / 7

PHOTOS OF RECOGNIZED ENVIRONMENTAL CONDITIONS (add additional pages as necessary)



INACCESSIBLE

Front of Property Outward

Rear of Property Outward





Left Side of Property Outward

Right Side of Property Outward

ADDITIONAL PHOTOS (add additional pages as necessary)



Streetscape Left



Streetscape Right





Stream

ASTs

Additional Photos (add additional pages as necessary)





Area for Crops

Area for Crops







Area for Crops

ADDITIONAL PHOTOS (add additional pages as necessary)

CDBG-DR Program Re-Grow PR Urban-Rural Agriculture Program Environmental Field Observation Report Page 7 / 7



Area for Crops





United States Department of the Interior

FISH AND WILDLIFE SERVICE Caribbean Ecological Services Field Office Bayamón | Mayagüez | Maricao | Río Grande | St Croix P.O. Box 491 Boquerón, Puerto Rico 00622



In Reply Refer to: FWS/R4/CESFO/72093-Gen

Submitted Via Electronic Mail: jcperez@vivienda.pr.gov

Juan Carlos Pérez-Bofill, PE, MEng. Director – Disaster Recovery CDBG-DR Program Puerto Rico Department of Housing P.O. Box 21365 San Juan, P.R 00928-1365

> Re: CDBG-DR RGRW-01757 Monte Azul Inc., Maricao, Puerto Rico

Dear Mr. Pérez-Bofill

Thank you for your letter dated February 09, 2024, requesting informal consultation on the above referenced project. As per your request, our comments are provided under the Endangered Species Act (Act) (87 Stat. 884, as amended; 16 United States Code 1531 et seq.), and the Fish and Wildlife Coordination Act (48 Stat. 401, as amended; 16 U.S.C. 661 et seq.).

The Puerto Rico Department of Housing (PRDOH) is proposing to purchase a parcel of land (acreage not provided) on State Road PR-128, Km 29.9, Indiera Alta Ward in the municipality of Maricao (18°09'25.6"N 66°52'40.3"W) to continue to be used for the harvesting of bananas, pumpkins, tubers, and planting of coffee in shaded areas. According to PRDOH, no construction will take place on the property.

Using the U.S. Fish and Wildlife Service's (Service) Information for Planning and Consultation (IPaC) system (Project code: 2024-0023841), the PRDOH has determined that the proposed project lies within the range of the Puerto Rican boa (*Epicrates inornatus* now known as *Chilabothrus inornatus*), Puerto Rican parrot (*Amazona vittata*), Puerto Rican sharp-shinned hawk (*Accipier striatus venator*), Puerto Rican broad-winged hawk (*Buteo platypterus brunnescens*) and Puerto Rican harlequin butterfly (*Atlantea tulita*).

The PRDOH has determined that the proposed project will have no effect (NE) on the Puerto Rican harlequin butterfly due to the lack of suitable habitat for this species in the property. We acknowledge receipt of PRDOH's NE determination for the Puerto Rican harlequin butterfly. Currently, we do not have any information to refute that determination. Because PRDOH made a NE determination, PRDOH is not required to conduct formal or informal section 7 consultation with the and the Service is not required to concur with PRDOH's NE determination.

Eng. Santiago

Based on the nature of the project, scope of work, information available, and existing habitat, the PRDOH has determined that the proposed project may affect but is not likely to adversely affect the Puerto Rican boa, Puerto Rican parrot, Puerto Rican sharp-shinned hawk and Puerto Rican broadwinged hawk. Conservation measures previously provided to PRDOH by the Service will be implemented prior to and during the project activities to avoid and minimize impacts to this species.

We have reviewed the information provided and our files, and concur with PRDOH's determination that the proposed project may affect, but is not likely to adversely affect the Puerto Rican boa, Puerto Rican parrot, Puerto Rican sharp-shinned hawk and Puerto Rican broad-winged hawk with the implementation of the conservation measures.

As per the conservation measures, please note that if a Puerto Rican boa is encountered during the project activities, it should not be captured. If a boa needs to be moved out of harm's way, the Puerto Rico Department of Natural and Environmental Resources (PRDNER) should be contacted for safe capture and relocation of the animal. If immediate relocation is not an option, project-related activities in the area where the boa is found must stop until it moves out of harm's way on its own.

In view of this, we believe that requirements of section 7 of the Endangered Species Act (Act) have been satisfied. However, obligations under section 7 of the Act must be reconsidered if: (1) new information reveals impacts of this identified action that may affect listed species or critical habitat in a manner that was not previously considered; (2) this action is subsequently modified in a manner not previously considered in this assessment; or, (3) a new species is listed, or critical habitat determined that may be affected by the identified action.

Thank you for the opportunity to comment on this project. If you have any questions or require additional information, please contact us via email at <u>caribbean_es@fws.gov</u> or by phone at (786) 244-0081.

Sincerely,

LOURDES MENA Digitally signed by LOURDES MENA Date: 2024.02.27 09:49:40 -04'00' Adobe Acrobat version: 2023.008.20533

Lourdes Mena Acting Field Supervisor

drr

Enclosure: Puerto Rican Boa Conservation Measures



PR-RGRW-01757 ABFE



Legend		0	0.04		0.09		0.1	7 mi	
A	Coastal A Zone and Floodway		 	_		 			
AO	Zone/BFE Boundary						Ν		
AE	1% Annual Chance Flood						\wedge		
Coastal A Zone	0.2% Annual Chance Flood					V	/◄	Ε	
VE	Limit of Moderate Wave Action (LiMWA)						Y		
0.2% Annual Chance Flood Zone	Advisory Base Flood Elevation (zoom in to make visible)						S		
A-Floodway	Streamline (zoom in to make visible)					FEM	A Map S	Service	ś
AE-Floodway							-		
							ABFE	1PCT	



PR-RGRW-01757 Airports



Runway Protection Zones

Major Civil and Military Airports



PR-RGRW-01757 CBRS



U.S. Fish and Wildlife Service

Coastal Barrier Resources Act Program



PR-RGRW-01757 CZM

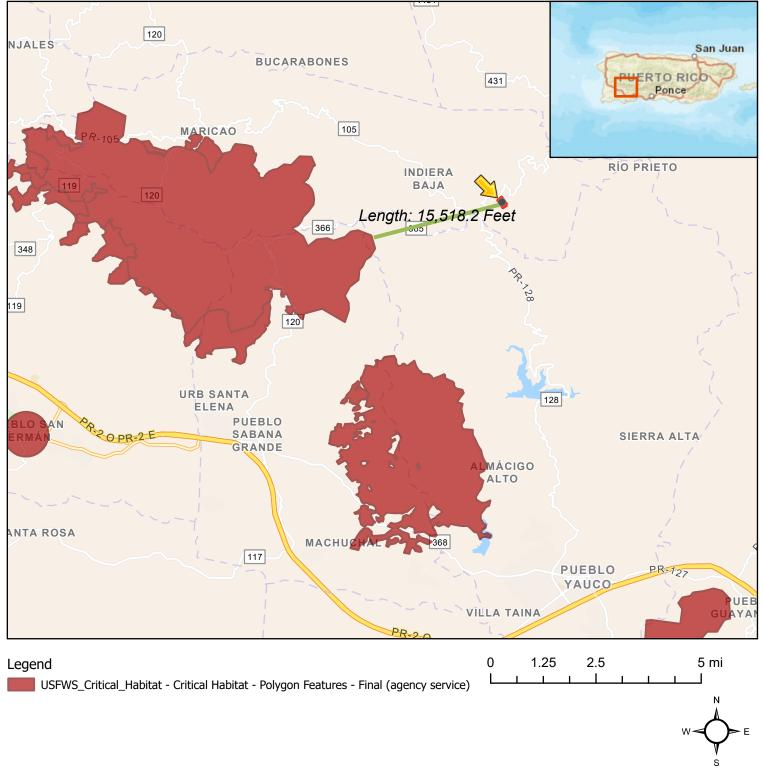




Coastal Zone Management Act



PR-RGRW-01757 Endangered

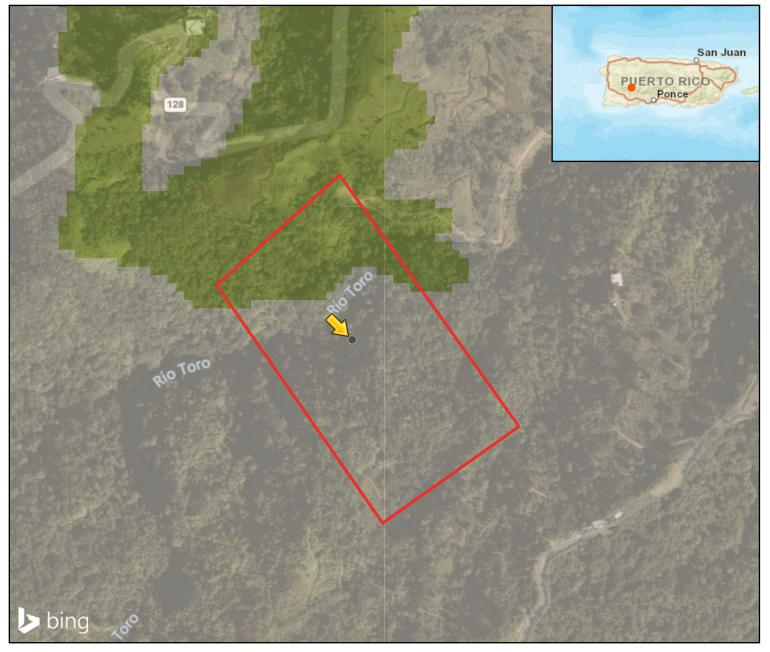


Endangered Species Habitat

U.S. Fish and Wildlife Service



PR-RGRW-01757 Farmlands



Legend	0	0.0	04	0.0)9	 	0.17 r	mi
Prime Farmland	L					I] N	
Farmland of Local Importance						10/ -	\wedge	F
Farmland of Statewide Importance						vv-	\bigvee	Ē
Farmland of Unique Importance							S	
Not Prime Farmland						USG	s usa s	Soils

Farmland dataset



PR-RGRW-01757 Flood Map

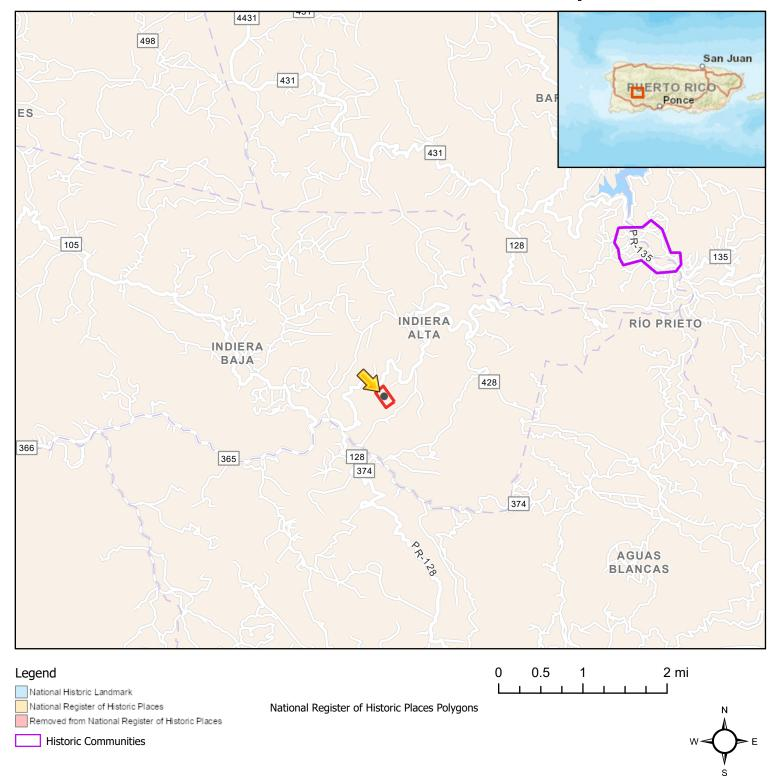


Legend	0 0.04 0.09 0.17 mi							
FEMA Flood Zones - Effective	<u> </u>							
1% Annual Chance Flood Hazard	Å							
Kegulatory Floodway	W < > E							
Special Floodway	\checkmark							
Area of Undetermined Flood Hazard	S							
0.2% Annual Chance Flood Hazard	FEMA Map Service							
Future Conditions 1% Annual Chance Flood Hazard	Flood Insurance Rate Maps							
Mrea with Reduced Risk Due to Levee								
X, Area of Minimal Flood Hazard								
FEMA Flood Zone Panel								

https://hazards-fema.maps.arcgis.com/apps/webappviewer/index.html?id=8b0adb51996444d4879338b5529aa9cd



PR-RGRW-01757 Historic Map



National Register of Historic Places

Local Historic Areas digitized by Horne


https://sigejp.pr.gov/portal/apps/webappviewer/index.html?id=b36c00df6e064b6a8f70a6593cf64b7e https://arcgis.horne.com/portal/apps/experiencebuilder/experience/?id=883eb165a91d411996af67b92f45a429 https://www.nps.gov/maps/full.html?mapId=7ad17cc9-b808-4ff8-a2f9-a99909164466



PR-RGRW-01757 Site Map

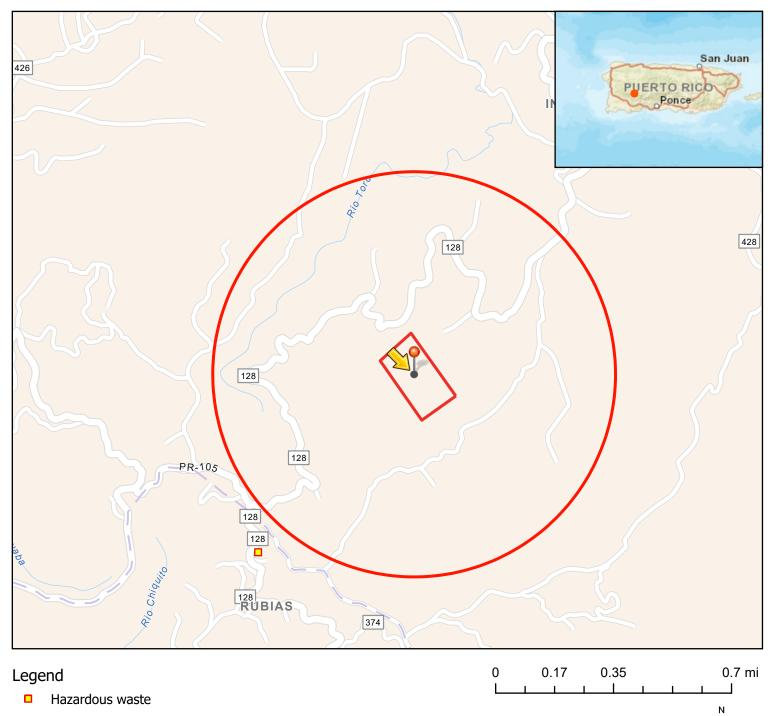


Legend





PR-RGRW-01757 Toxics





PR-RGRW-01757 W & S Rivers



National Wild and Scenic River System

National Park Service