# Environmental Assessment Determinations and Compliance Findings for HUD-assisted Projects 24 CFR Part 58

### **Project Information**

Project ID: PR-RGRW-00048

Project Name: Jahaira Rivera Soto

Responsible Entity: Puerto Rico Department of Housing

Grant Recipient (if different than Responsible Entity): Same as above

State/Local Identifier: Puerto Rico / Lares, PR

Preparer: Yazmín M. Acevedo

**Certifying Officer Name and Title:** Permit and Environmental Compliance Officers: Sally Acevedo Cosme, Pedro de León Rodriguez, María T. Torres Bregon, Ivelisse Lorenzo,

Angel Gabriel Lopez Guzman, Janette Cambrelen, and Santa Ramirez.

Consultant: Behar Ybarra & Associates LLC

Direct comments to: Angel G. Lopez-Guzman (environmentcdbg@vivienda.pr.gov)

**Project Location:** 

Barrio Buenos Aires Sector El Jobo Carr 128, Lares, PR 00669

Greenhouse: latitude 18.270681, longitude -66.863097

Parcel cadastral # 186-000-001-23

**Description of the Proposed Project** [24 CFR 58.32; 40 CFR 1508.25]:

The project consists of the purchase and installation of a new 60' x 100' Tunnel-type greenhouse with straight walls covered with plastic materials that will be used for hydroponic cultivation of lettuce and cilantrillo. The project also includes the purchase of a utility vehicle. The new hydroponic system will use the existing system that carries water to the existing greenhouse located southeast of the new greenhouse proposed location. The pipes will run above ground. The greenhouse installation includes arches on the ceiling in 1 1/4 inch pipes spaced 8 feet apart with a 1 1/2 x 1 anchors that will be buried two feet deep. Based on this definition and the nature and scope of the project, the APE has been defined as the area potentially impacted by ground disturbing activities related to the installation of the greenhouse. The area of potential effects (APE) measures 0.582001 acre (2,355.27 square meters).

A site Map is included in Figure 1, illustrating the location of the new greenhouse on the property. Photos of the locations are included in the Section 106 documentation, Appendix 1.

**Statement of Purpose and Need for the Proposal** [40 CFR 1508.9(b)]: In September of 2017, Puerto Rico was impacted by Hurricanes Irma and Maria affecting the agricultural production across the island. These hurricanes caused the loss of eighty percent of crop value island wide, exacerbating challenges to food security and agricultural business development. Many properties were damaged by the hurricanes, resulting in struggling businesses.

The Re-Grow Puerto Rico Urban-Rural Agriculture Program (RGRW) will increase agricultural capacity while promoting and increasing food security inland wide. This Program will enhance and expand agricultural production related to economic revitalization and sustainable development activities. Agricultural capacity and strong food systems are fundamental to resiliency of economies and, as Puerto Rico's entire agriculture sector was devastated by the Hurricanes, this Program is designed to revitalize this industry.

The applicant does not have the resources to fund the purchase and installation of a new greenhouse and the utility vehicle for an agricultural project nor has the applicant received any other outside source of funding for the project. The project undertaking would improve agricultural use and production and will support continued local agricultural production during future disasters. Further discussion of the environmental impacts of the proposed action and alternatives is provided in this Environmental Assessment document.

#### Existing Conditions and Trends [24 CFR 58.40(a)]:

The existing area for the proposed greenhouse and the utility vehicle is used for agricultural purposes. There is a greenhouse of approximately 60 x 100 feet located southeast of the new greenhouse proposed location. Therefore, there is no change in land use associated with these placements and some ground disturbance will be required.

### **Funding Information**

Grant Number	HUD Program	Funding Amount
B-18-DP-72-0001	CDBG-DR, Re-Grow Puerto	\$172,500,000.00
B-17-DM-72-0001	Rico Urban-Rural	
	Agriculture Program	

Estimated Total HUD Funded Amount: \$ 46,600.00

Estimated Total Project Cost (HUD and non-HUD funds) [24 CFR 58.32(d)]: \$46,600.00

### Compliance with 24 CFR 58.5 and 58.6 Laws and Authorities

Record below the compliance or conformance determinations for each statute, executive order, or regulation. Provide credible, traceable, and supportive source documentation for each authority. Where applicable, complete the necessary reviews or consultations and obtain or note applicable permits of approvals. Clearly note citations, dates/names/titles of contacts, and page references. Attach additional documentation as appropriate.

Compliance Factors: Statutes, Executive Orders, and Regulations listed at 24 CFR §58.5 and §58.6	Are formal compliance steps or mitigation required	Compliance determinations
STATUTES, EXECUTIVE ORDERS,	AND REGULATI	ONS LISTED AT 24 CFR 58.6
Airport Hazards  24 CFR Part 51 Subpart D	Yes No	This project consists only of purchase and installation of a new 60' x 100' Tunnel-type greenhouse and a utility vehicle and will have no impact on any Airports. This topic is in compliance with the HUD's Airport Hazard regulations without further evaluation. The site is located 97,763 feet from the nearest major civil airport, Eugenio María de Hostos Airport. See the attached Airport map Runway Protection Zone, Figure 2.
Coastal Barrier Resources  Coastal Barrier Resources Act, as amended by the Coastal Barrier Improvement Act of 1990 [16 USC 3501]	Yes No	This project is not located in a CBRS Unit. The project is located 76,994 feet northeast of the nearest Coastal Barrier Resource System, PR-79. Therefore, this project has no potential to impact a CBRS Unit and is in compliance with the Coastal Barrier Resources Act. See the attached CBRS map, Figure 3.
Flood Insurance Flood Disaster Protection Act of 1973 and National Flood Insurance Reform Act	Yes No	The project is located in a Zone X, Panel 72000C0590H, 4/19/2005. The project does not require flood insurance or is excepted from flood insurance. See attached Flood Map, Figure 4.

of 1994 [42 USC 4001-4128 and 42 USC 5154a]			
STATUTES, EXECUTIVE ORDERS,	AND RE	GULATIO	ONS LISTED AT 24 CFR 58.5
Clean Air  Clean Air Act, as amended, particularly section 176(c) & (d); 40 CFR Parts 6, 51, 93	Yes	No 	This project consists only of the purchase and installation of a new 60' x 100' Tunnel-type greenhouse and a utility vehicle for an agricultural site and is not located in a nonattainment municipality of Puerto Rico (Arecibo, Bayamón, Cataño, Guaynabo, Salinas, San Juan, Toa Baja). The installation and operation of this project will have no impact and is in compliance with the Clean Air Act without further evaluation. See attached published list of Puerto Rico Nonattainment/Maintenance Status for each country by year for all criteria pollutants included in Appendix 2.
Coastal Zone Management Coastal Zone Management Act, sections 307(c) & (d)	Yes	No	The project is located 75,365 feet from the nearest Coastal Zone Management area and does not affect a Coastal Zone as defined in the state Coastal management Plan. The project is in compliance with the Coastal Zone Management Act. See the attached CZMA map, Figure 5.
Contamination and Toxic Substances  24 CFR Part 58.5(i) (2)	Yes	No 🔀	This project consists of the purchase and installation of a new 60' x 100' Tunnel-type greenhouse and a utility vehicle for an agricultural project. On-site or nearby toxic, hazardous, or radioactive substances that could affect the health and safety of project occupants or conflict with the intended use of the property were not found. There are no sites of environmental concern identified within 3,000 feet from the project site. The project is in compliance with contamination and toxic substances

		requirements. See attached Toxics Map, Figure 6.
Endangered Species Act of 1973, particularly section 7; 50 CFR Part 402	Yes No	This project will have No Effect on listed species due to the nature of the activities involved in the project. The project is 45,439 feet from the nearest proposed endangered species critical habitat. The scope of work includes continued agricultural use of the property with no intention to cut down trees. Additionally, the project has no critical habitats in the area. If a Puerto Rican Boa is found in the project activity site, work shall cease until the Boa moves off on its own. If the Boa does not move off, the Construction Manager shall contact the Puerto Rico Department of Natural and Environmental Resources and ask for them to relocate the Boa. As established by the USFWS Puerto Rican Boa Conservation Measures Guideline. https://ipac.ecosphere.fws.gov/guideline/design/population/156/office/41430.pdf This project is in compliance with the Endangered Species Act. See attached Endangered Species map, Figure 7.
Explosive and Flammable Hazards  24 CFR Part 51 Subpart C	Yes No	This project consists only of purchase and installation of a new 60' x 100' Tunnel-type greenhouse and a utility vehicle and does not include development, construction or rehabilitation that will increase residential density. This project is in compliance.
Farmlands Protection  Farmland Protection Policy Act of 1981, particularly sections 1504(b) and 1541; 7 CFR Part 658	Yes No	This project does not include any activities that could potentially convert agricultural land to non-agricultural use. All areas under the project site are not prime farmlands. The project is in compliance with the Farmland

			Protection Policy Act. See the attached Farmlands map, Figure 8.
Floodplain Management  Executive Order 11988, particularly section 2(a); 24  CFR Part 55	Yes	No	The project is located in a Zone X, Panel 72000C0590H, 4/19/2005 (Figure 4). The site is not located in a Preliminary Firm or an Advisory Base Flood Elevation special flood hazard area. The project is in compliance with Executive Order 11988. See attached Flood Map (Figure 9).
Historic Preservation  National Historic  Preservation Act of 1966, particularly sections 106 and 110; 36 CFR Part 800	Yes	No 🖂	The site was visited on February 7, 2023, by SOI-qualified archaeologist. Based on this definition and the nature and scope of the project, the APE has been defined as the area potentially affected by ground-disturbing activities related to the new greenhouse facility.  Documentation with photographs and maps was subsequently submitted to SHPO (attached Appendix 1). In a response from PR SHPO dated April 18, 2023, SHPO concurred with a finding of No Historic Properties Affected within the project's Area of Potential Effects (see attached Appendix 1). The property is not considered historic or contributing to an historic district (See attached Historic map, Figure 10). Therefore, this activity is in compliance.
Noise Abatement and Control  Noise Control Act of 1972, as amended by the Quiet Communities Act of 1978; 24 CFR Part 51 Subpart B	Yes	No 🔀	This project consists only of the purchase and installation of of a new 60' x 100' Tunnel-type greenhouse and a utility vehicle for an agricultural site. The project does not include new construction for residential use or rehabilitation of an existing residential property. The site is rural in nature and there will be no impact to or from the surrounding area from a noise perspective. This topic is in compliance.
Sole Source Aquifers	Yes	No	There are no sole source aquifers in Puerto Rico. The project is in compliance

Safe Drinking Water Act of 1974, as amended, particularly section 1424(e); 40 CFR Part 149		with this citation without further evaluation.
Wetlands Protection  Executive Order 11990, particularly sections 2 and 5	Yes No	There is no wetland in the project area. The project is in compliance with Executive Order 11990. See the attached Wetlands map, Figure 11.
Wild and Scenic Rivers  Wild and Scenic Rivers Act of 1968, particularly section 7(b) and (c)	Yes No	This project is not within proximity of a NWSRS river. The project is in compliance with the Wild and Scenic Rivers Act. The project is located 372,153 feet from the nearest Wild and Scenic River. See Map, Figure 12)
ENVIRONMENTAL JUSTICE		
Environmental Justice  Executive Order 12898	Yes No	Based on the scope of work for this project, there will be no additional impact on low-income or minority residents. This proposed activity will not have a negative impact on Environmental Justice. Therefore, the proposed activity complies.

**Environmental Assessment Factors** [24 CFR 58.40; Ref. 40 CFR 1508.8 &1508.27] Recorded below is the qualitative and quantitative significance of the effects of the proposal on the character, features and resources of the project area. Each factor has been evaluated and documented, as appropriate and in proportion to its relevance to the proposed action. Verifiable source documentation has been provided and described in support of each determination, as appropriate. Credible, traceable and supportive source documentation for each authority has been provided. Where applicable, the necessary reviews or consultations have been completed and applicable permits of approvals have been obtained or noted. Citations, dates/names/titles of contacts, and page references are clear. Additional documentation is attached, as appropriate. **All conditions, attenuation or mitigation measures have been clearly identified.** 

**Impact Codes**: Use an impact code from the following list to make the determination of impact for each factor.

- (1) Minor beneficial impact
- (2) No impact anticipated
- (3) Minor Adverse Impact May require mitigation
- **(4)** Significant or potentially significant impact requiring avoidance or modification which may require an Environmental Impact Statement.

Environmental	Impact	
Assessment Factor	Code	Impact Evaluation
LAND DEVELOP	MENT	
Conformance with Plans / Compatible Land Use and Zoning / Scale and Urban Design	2	The proposed action is continued agricultural use of property which is compatible with zoning and existing land use. There is no urban design associated with this rural, agricultural site.
Soil Suitability/ Slope/ Erosion/ Drainage/ Storm Water Runoff	2	The soil is currently being used for agriculture purposes. There is no change in land use since the land will continue to be used to agriculture purposes. Although the landslide data indicates high landslide susceptibility, no erosion is expected to occur from this project. The project will not affect the drainage in the area. There will be little to no additional runoff associated with the project. See Landslide Susceptibility Map, Figure 13).
Hazards and Nuisances including Site Safety and Noise	2	There are no specific environmental hazards that have been identified for this site. The site is not in a high Noise Level area, nor will the project generate any additional noise. Additionally, the project does not include housing or such to where inhabitants would be affected.
Energy Consumption	2	The project should not trigger any additional energy consumption since the project is a purchase and installation of a new 60' x 100' Tunnel-type greenhouse and a utility vehicle on an existing agricultural farm

		and will not require any expansion to existing power facilities.
Environmental Assessment Factor	Impact Code	Impact Evaluation
SOCIOECONON	AIC .	
Employment and Income Patterns	2	The project will result in short-term benefit to employment when contractors are hired for the construction of the new greenhouse. After construction, there may be a net positive benefit for the farm, a small business receiving this funding for economic development recovery purposes, which will aid in the continued operations of the intended use of the farm which products will be used by Puerto Rico population. The project is not anticipated to have a significant impact on Employment and Income Patterns, however, the project may help restore employment opportunities and income patterns.
Demographic Character Changes, Displacement	2	The proposed project will not alter the demographic characteristics of Lares, PR. The applicant is already located at this location and the project will provide opportunities for the continuous agricultural growth of the business.

Environmental Assessment Factor	Impact Code	Impact Evaluation
COMMUNITY FA	CILITIES A	ND SERVICES
Educational and Cultural Facilities	2	The project consists of the purchase and installation of a new 60' x 100' Tunnel-type greenhouse and a utility vehicle for an agricultural site and will have no impact on educational and cultural facilities.
Commercial Facilities	2	The proposed project may aid in restoring the demand for local commercial services; however, not to the point of putting undue pressure on commercial facilities.
Health Care and Social Services	2	The project consists of the purchase and installation of a new 60' x 100' Tunnel-type greenhouse and a utility

		vehicle for an agricultural site and will have no impact on Health Care and Social Services.
Solid Waste Disposal / Recycling	2	The proposed project will have no impact on Solid Waste Disposal / Recycling services. The products and by-products are agricultural, and any waste would be biodegradable.
Wastewater / Sanitary Sewers	2	The proposed project will have no impact on Wastewater / Sanitary Sewers.
Water Supply	2	The proposed project will require additional water supply for the hydroponic system and will use the existing system that carries water to the existing greenhouse located southeast of the new greenhouse proposed location. The proposed project will have no impact on the water supply.
Public Safety - Police, Fire and Emergency Medical	2	The project consists of the purchase and installation of a new 60' x 100' Tunnel-type greenhouse and a utility vehicle for an agricultural site and will have no impact on Public Safety.
Parks, Open Space and Recreation	2	The proposed project will have no impact to Parks, Open Space and Recreation. The property being used is agricultural and it will continue as agricultural use.
Transportation and Accessibility	2	The project consists of the purchase and installation of a new 60' x 100' Tunnel-type greenhouse and a utility vehicle for an agricultural site and will have no impact on transportation and accessibility.

Environmental Assessment Factor	Impact Code	Impact Evaluation
NATURAL FEATURES		
Unique Natural Features, Water Resources	2	The proposed project will be situated on previous agriculture property and will have no impact to unique natural features or water resources.
Vegetation, Wildlife	2	The proposed project will occur in land previously used for agricultural purposes and will continue in that capacity. There may be wildlife attracted to the greenhouse but no negative impact on wildlife.
Climate Change	2	The Re-Grow Program proposed project aims to increase resiliency in the agricultural industry to prepare for future climate related disasters. The project will not contribute to climate change and will provide a minor net benefit by allowing for increased food production.

Additional Studies Performed: Not applicable.

**Field Inspection** (Date and completed by): February 7, 2023, Jaqueline Lopez, SOI-Qualified Archaeologist

#### List of Sources, Agencies and Persons Consulted [40 CFR 1508.9(b)]:

FAA, National Plan for Integrated Airport Systems: <a href="https://www.faa.gov/airports/planning-capacity/npias/reports/NPIAS-Report-2017-2021-Appendix-B-Part6.pdf">www.faa.gov/airports/planning-capacity/npias/reports/NPIAS-Report-2017-2021-Appendix-B-Part6.pdf</a>

John H. Chafee Coastal Barrier Resources System, Puerto Rico map. www.fws.gov/CBRA/Maps/Locator/PR.pdf

National Park Service, National Registry of Natural Landmarks. <a href="https://www.nature.nps.gov/nnl/docs/NNLRegistry.pdf">www.nature.nps.gov/nnl/docs/NNLRegistry.pdf</a>

US Fish and Wildlife Service, Wild and Scenic Rivers – correspondence to Agency on October 16, 2018

National Wild and Scenic Rivers System: <a href="https://www.rivers.gov/puerto-rico.php">www.rivers.gov/puerto-rico.php</a>

Puerto Rico Community Development Block Grant Disaster Recovery Action Plan, July 2018. <a href="https://www.cdbg-dr.pr.gov/en/action-plan/">www.cdbg-dr.pr.gov/en/action-plan/</a>

Programmatic Agreement among the Federal Emergency Management Agency, the Puerto Rico State Historic Preservation Office and the Central Office for Recovery, Reconstruction and Resilience – amended to include the Puerto Rico Department of Housing.

Sierra Research for Office of Mobile Sources. US Environmental Protection Agency. Report No. SR93-03-02, Evaluation of Methodologies to Estimate Nonroad Mobile Source Usage, March 19, 1993: <a href="http://nepis.epa.gov/Exe/ZyPURL.cgi?Dockey=9100UR51.txt">http://nepis.epa.gov/Exe/ZyPURL.cgi?Dockey=9100UR51.txt</a>

US Environmental Protection Agency, National Ambient Air Quality Standards, Nonattainment Areas for Criteria Pollutants (Green Book): <a href="https://www3.epa.gov/airquality/greenbook/anayo">www3.epa.gov/airquality/greenbook/anayo</a> pr.html

US EPA, Environmental Topics, Air Topics: www.epa.gov/environmental-topics/air-topics

US Fish and Wildlife Service, Environmental Conservation Online System: <a href="https://ecos.fws.gov/ecp0/reports/species-listed-by-state-report?state=PR&status=listed-by-state-report?state-report.state-report.state-report.state-report.st

Federal Emergency Management Agency, Flood Mapping Service: <a href="https://msc.fema.gov/portal/home">https://msc.fema.gov/portal/home</a> (compilation of numerous maps)

Puerto Rico Planning Board, Communication regarding Floodplain Management, November 29, 2018.

US Fish and Wildlife Service, National Wetlands Inventory: <a href="https://www.fws.gov/wetlands/data/mapper.html">www.fws.gov/wetlands/data/mapper.html</a> (compilation of numerous maps)

US Army Corps of Engineers, Jacksonville District, Antilles Section, Communication regarding Wetlands Management, November 13, 2018.

Puerto Rico Coastal Zone Management Program Plan, September 2009.

Puerto Rico Planning Board, Communication regarding Coastal Zone Management, November 16, 2018 (No response).

US EPA, Sole Source Aquifers. Esri HERE, Garmin, NOAA, USGS, EPA.

US Fish and Wildlife Service, Caribbean Ecological Services Field Office. E-mail communication regarding October 23, 2018 letter on Threatened and Endangered Species and Critical Habitats.

NOAA Fisheries / National Marine Fisheries Service, NEPA Coordinator Southeast Regional Office. Communication on October 16, 2018 regarding designated critical habitat. (No response).

US Geological Survey, Data Release of May Showing Concentration of Landslides Caused by Hurricane Maria, <a href="https://doi:10.5066/F7JD4VRF">https://doi:10.5066/F7JD4VRF</a>

**List of Permits Obtained:** None required.

**Public Outreach** [24 CFR 58.43]: Puerto Rico Department of Agriculture has worked closely with the agricultural community. This project includes a FONSI/NOI-RROF in compliance with NEPA regulations for HUD.

**Cumulative Impact Analysis** [24 CFR 58.32]: In accordance with 24 CFR 58.32 (Aggregation), there are no cumulative impacts associated with the purchase and installation of a new 60' x 100' Tunnel-type greenhouse and a utility vehicle for an agricultural site.

#### **Alternatives** [24 CFR 58.40(e); 40 CFR 1508.9]

The "Alternative" action would mean that the applicant would continue cultivating using the existing greenhouse limiting herself to what she can produce with the existing greenhouse. The "Alternative" action would also mean that the Applicant will not have an additional capacity to expand her harvest. With this alternative, the applicant would not be able to experience the growth needed to recover and expand their agriculture activities. The Alternative action would not allow for this economic development for this applicant. A provision of the grant allows for economic development for businesses and will allow the applicant to continue cultivating lettuce and cilantrillo. The location for the placement of the new greenhouse will be at the back of the existing greenhouse, approximately 300 feet from the entrance to the property. The existing area for the proposed placements is used for agricultural purposes.

#### No Action Alternative [24 CFR 58.40(e)]:

The 'No-Action' alternative would mean that the applicant would not receive federal funding to provide for the purchase and installation of a new 60' x 100' Tunnel-type greenhouse and a utility vehicle for an agricultural site which would inhibit the economic growth opportunity that the applicant would not otherwise have under the PRDOH Re-Grow Puerto Rico program. As a result, these owners may not be able to experience the growth needed to recover and expand their agriculture activities. A provision of the grant allows for economic development for businesses. The No-Action alternative would not allow for the economic development for this applicant.

**Summary of Findings and Conclusions:** The proposed activity has been found to not have any adverse effects on the environmental nor is there the requirement for further consultation with any agency. There are no environmental review topics addressed that result in the need for formal compliance steps or the requirement for mitigation.

### Mitigation Measures and Conditions [40 CFR 1505.2(c)]

Summarize below all mitigation measures adopted by the Responsible Entity to reduce, avoid, or eliminate adverse environmental impacts and to avoid non-compliance or non-conformance with the above-listed authorities and factors. These measures/conditions must be incorporated into project contracts, development agreements, and other relevant documents. The staff responsible for implementing and monitoring mitigation measures should be clearly identified in the mitigation plan.

Law, Authority, or Factor	Mitigation Measure

Determination.	
Finding of No Significant Impact [24 CFR 58.40(g)(1);	1); 40 CFR 1508.27]
The project will not result in a significant impact on environment.	on the quality of the humar
Finding of Significant Impact [24 CFR 58.40(g)(2); 40 (	40 CFR 1508.27]
The project may significantly affect the quality of the hun	numan environment.
Preparer Signature:	Date: _4 <u>.21.2022</u> _
Name/Title/Organization: <u>Yazmin Acevedo / Environmen</u> <u>Associates LLC</u>	ental Specialist/ Behar Ybarra 8
Certifying Officer Signature: Lanta O. Raming Lebror	Date: <u>June 1, 2</u> 023
Name/Title: Santa D. Ramírez Lebrón / Permits and Environmental Compliance Sp	e Specialist

This original, signed document and related supporting material must be retained on file by the Responsible Entity in an Environmental Review Record (ERR) for the activity/project (ref: 24 CFR Part 58.38) and in accordance with recordkeeping requirements for the HUD program(s).



**Figures** 



### Figure 1

Location: Aerial Map
Puerto Rico Department of Housing ReGrow

### Application ID: PR-RGRW-00048

Jahaira Rivera Soto Barrio Buenos Aires Sector El Jobo Carr 128 Lares, PR 00669

Catastro: 186-000-001-23 Lat: 18.270681, Lon: -66.863097



#### Legend




PR-RGRW-00048



PR-RGRW-00048 Parcel



**CRIM Parcels** 



Service Layer Credits: Sources: Esri, HERE, DeLorme, USGS, Intermap, increment P Corp., NRCAN, Esri Japan, METI, Esri China (Hong Kong), Esri (Thailand), MapmyIndia, © OpenStreetMap contributors, and the GIS User Community Source: Esri, Maxar, Earthstar Geographics, and the GIS User Community and Google Earth



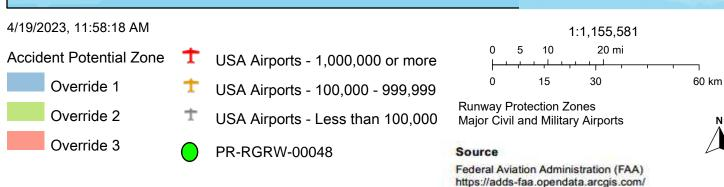
#### Source

Centro de Recaudación de Ingresos Municipales (CRIM) https://catastro.crimpr.net/cdprpc/



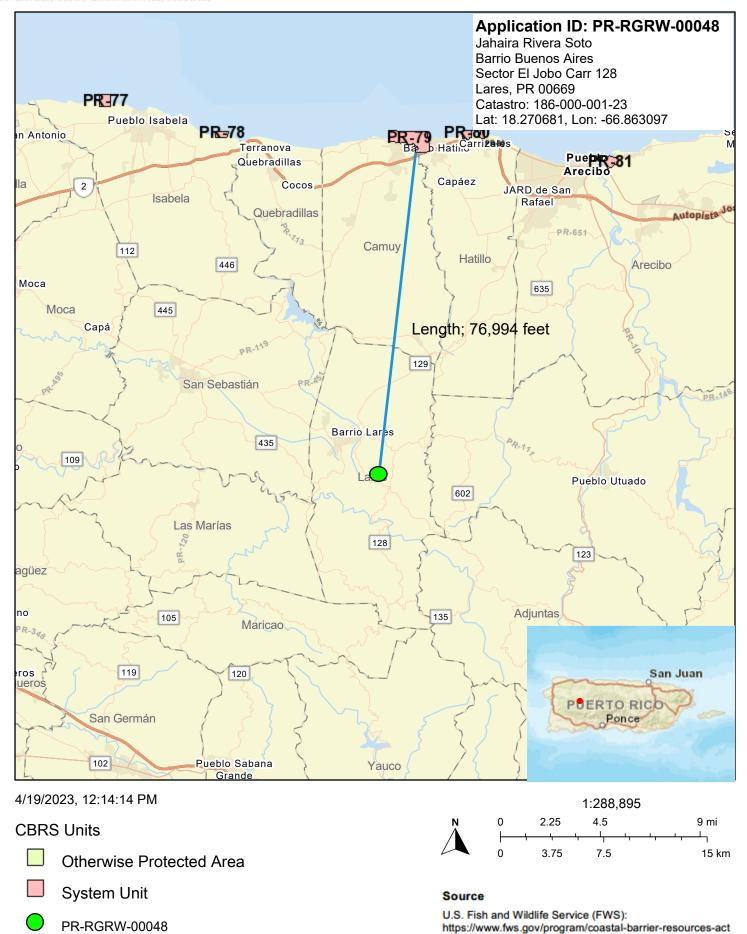
# Figure 2 PR-RGRW-00048 Airports







# Figure 3 PR-RGRW-00048 CBRS



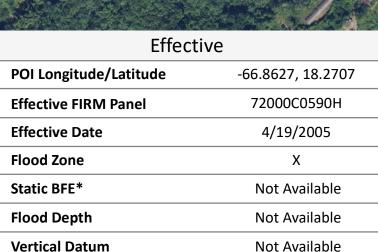
# **Comparison of Flood Hazard**


Effective & Preliminary Flood Hazards

Figure 4









Preliminary		
POI Longitude/Latitude	-66.8627, 18.2707	
Preliminary FIRM Panel	72000C0590H	
Preliminary Issue Date	11/16/2018	
Flood Zone	Not Available	
Estimated Static BFE*	Not Available	
Estimated Flood Depth	Not Available	
Vertical Datum	Not Available	

\* A Base Flood Elevation is the expected elevation of flood water during the 1% annual chance storm event. Structures below the estimated water surface elevation may experience flooding during a base flood event.

Hazard Level

#### Flood Hazard Zone

High Flood Hazard

AE, A, AH, AO, VE and V Zones. Properties in these flood zones have a 1% chance of flooding each year. This represents a 26% chance of flooding over the life of a 30-year mortgage.

Moderate Flood Hazard **Shaded Zone X.** Properties in the moderate flood risk areas also have a chance of flooding from storm events that have a less than 1% chance of occurring each year. Moderate flood risk indicates an area that may be provided flood risk reduction due to a flood control system or an area that is prone to flooding during a 0.2% annual chance storm event. These areas may have been indicated as areas of shallow flooding by your community.

**Unshaded Zone X.** Properties on higher ground and away from local flooding sources have a reduced flood risk when compared to the Moderate and High Flood Risk categories. Structures in these areas may be affected by larger storm events, in excess of the 0.2% annual chance storm event.

Low Flood Hazard

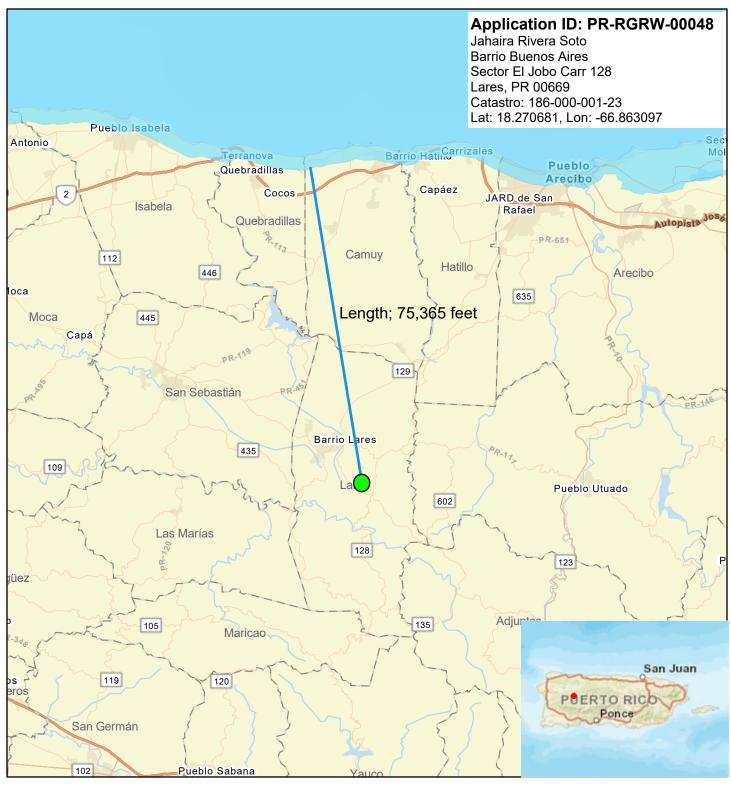
**Insurance Note:** High Risk Areas are called 'Special Flood Hazard Areas' and flood insurance is mandatory for federally backed mortgage holders. Properties in Moderate and Low Flood Risk areas may purchase flood insurance at a lower-cost rate, known as Preferred Risk Policies. See your local insurance agent or visit https://www.fema.gov/national-flood-insurance-program for more information.

**Disclaimer:** This report is for informational purposes only and is not authorized for official use. The positional accuracy may be compromised in some areas. Please contact your local floodplain administrator for more information or go to msc.fema.gov to view an official copy of the Flood Insurance Rate Maps.

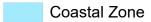
Service Laver Credits: USGS. USDA




# Figure 5 PR-RGRW-00048 CZM



4/19/2023, 12:30:01 PM



PR-RGRW-00048

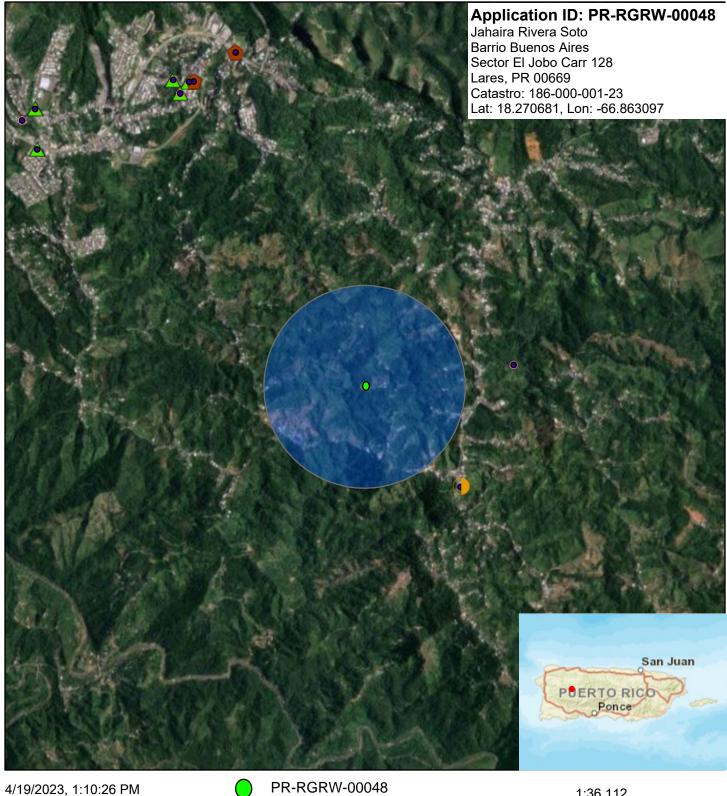


#### Source

National Oceanic and Atmospheric Administration (NOAA) NOAA Office for Coastal Management (NOAA/OCM) https://www.fisheries.noaa.gov/inport/item/53132



# Figure 6 PR-RGRW-00048 Toxic



3000ft Buffer

AIR AQS

FACILITY INTERESTS


ICIS

NPDES

RCRA

RCRA ACTIVE

RCRA INACTIVE



#### Source

U.S. Environmental Protection Agency (EPA) Facility Registry Service (FRS) https://www.epa.gov/frs



# Figure 7 RGRW-00048 Endangered Species



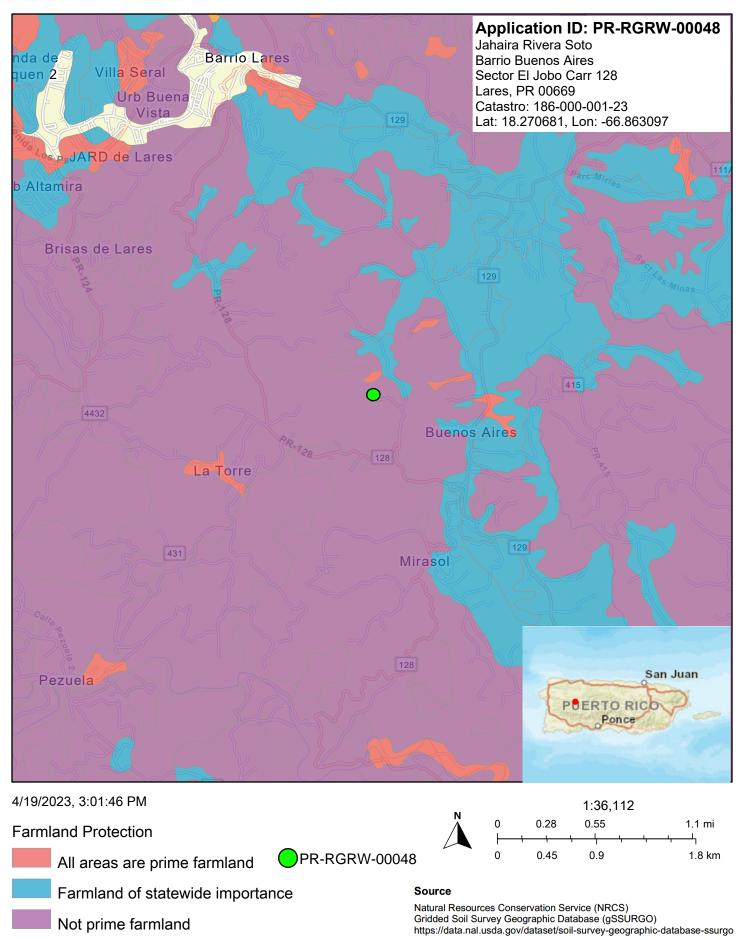




Prime farmland if drained

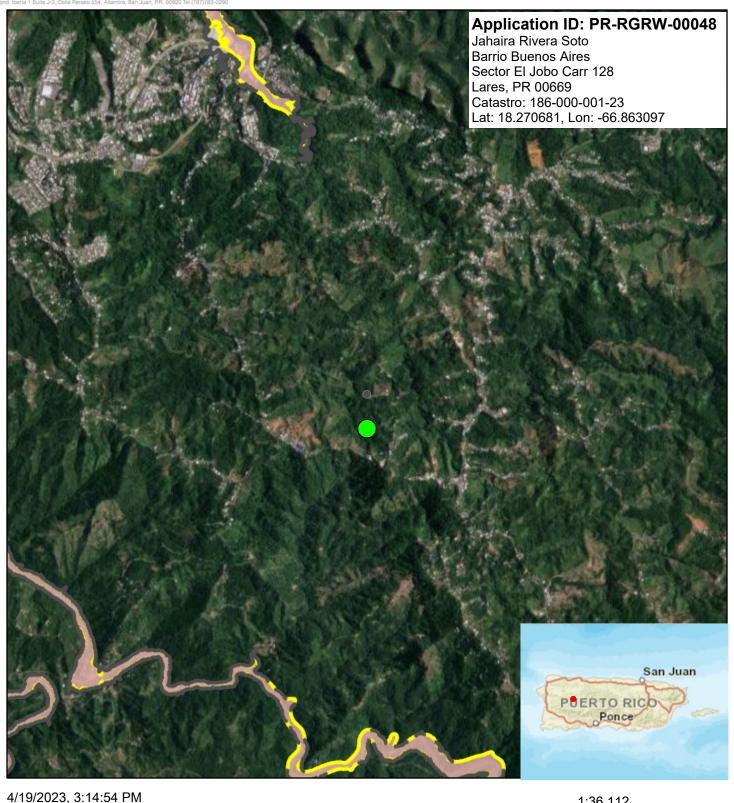
### Figure 8


## PR-RGRW-00048 Farmland






# Figure 9 PR-RGRW-00048 ABFE





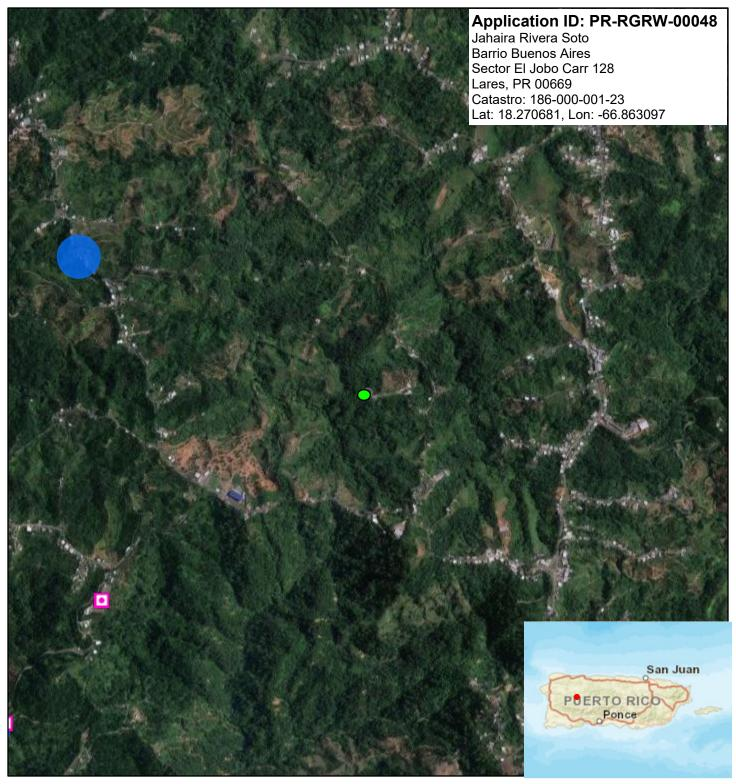


#### Source

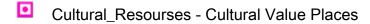
Federal Emergency Management Agency (FEMA) FEMA's National Flood Hazard Layer https://www.fema.gov/flood-maps/national-flood-hazard-layer



# Figure 10 RGRW-00048 Historic Preservation




4/19/2023, 3:30:46 PM



Cultural\_Resourses - Archeological Resourses





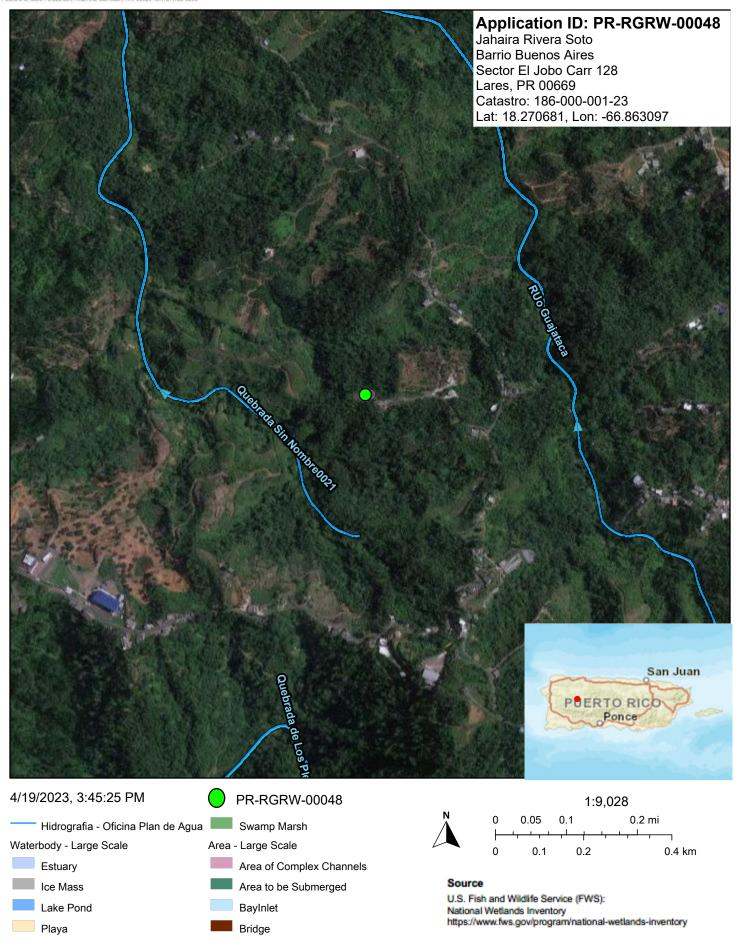


#### Source

National Park Service (NPS) - National Register of Historic Places (NRHP) https://www.nps.gov/subjects/nationalregister/index.htm State Historic Preservation Office (SHPO) https://oech.pr.gov/Pages/default.aspx



# Figure 11 PR-RGRW-00048 Wetland



CanalDitch

Reservoir



# Figure 12 PR-RGRW-00048 Wild and Scenic Rivers




4/19/2023, 3:55:09 PM



National Wild and Scenic River Line



PR-RGRW-00048

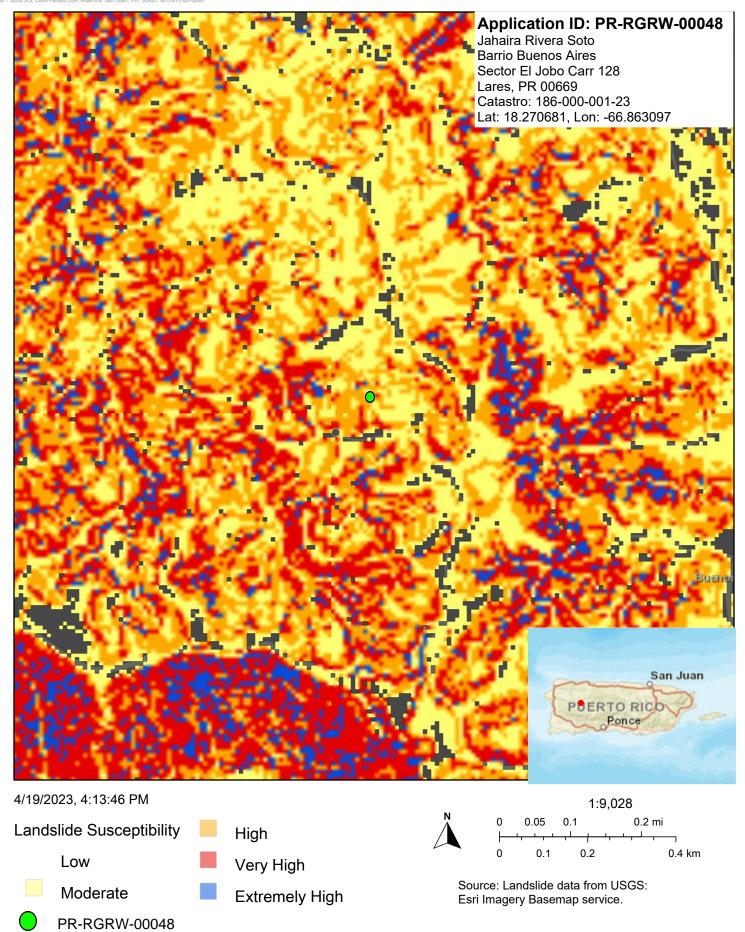


#### Source

U.S. Fish and Wildlife Service (FWS) National Wild and Scenic Rivers System https://www.rivers.gov/mapping-gis.php



### Figure 13 **Landslide**





**Appendix 1** 



### GOVERNMENT OF PUERTO RICO

#### STATE HISTORIC PRESERVATION OFFICE

Executive Director I Carlos A. Rubio-Cancela I carubio@prshpo.pr.gov

April 18, 2023

#### Lauren Bair Poche

HORNE- Architectural Historian Manager 10000 Perkins Rowe, Suite 610 Bldg. G Baton Rouge, LA 70810

SHPO: 04-04-23-13 PR-RGRW-00048 JAHAIRA RIVERA SOLTO LOCALIZADO EN EL BO. BUENOS AIRES SECTOR EL JOBO CARR. 128, LARES, PUERTO RICO

Dear Ms. Poche,

Our Office has received and reviewed the documentation above referenced project in accordance with 54 USC 306108 (commonly known as Section 106 of the National Historic Preservation Act, as amended) and 36 CFR Part 800: Protection of Historic Properties from the Advisory Council on Historic Preservation. The State Historic Preservation Officer (SHPO) is to advise and assist federal agencies and other responsible entities when identifying historic properties, assessing effects upon them, and considering alternatives to avoid or reduce the project's effects.

Our records support your finding of **no historic properties affected** within the project's area of potential effects.

Please note that should the Agency discover other historic properties at any point during project implementation, you should notify the SHPO immediately. If you have any questions concerning our comments, do not hesitate to contact our Office.

Sincerely,

Carlos A. Rubio-Cancela

State Historic Preservation Officer

arly appropri

CARC/GMO/IMC





April 5, 2023

Carlos A. Rubio Cancela Director Ejecutivo Oficina Estatal de Conservación Histórica Cuartel de Ballajá (Tercer Piso) San Juan, PR 00902-3935

Puerto Rico Disaster Recovery, CDBG-DR Re-Grow PR Urban-Rural Agricultural (Re-Grow PR) Program

Section 106 NHPA Effect Determination Submittal: PR-RGRW-00048 – Jahaira Rivera Solto – Barrio Buenos Aires, Sector El Jobo, Carr 128, Lares, Puerto Rico – *No Historic Properties Affected* 

Dear Architect Rubio Cancela,

In accordance with Section 106 of the National Historic Preservation Act and its implementing regulations, 36 CFR Part 800, HORNE is providing information for your review and requesting your concurrence regarding the above-referenced projects on behalf of the Puerto Rico Department of Housing (PRDOH) and the Home Repair, Reconstruction, or Relocation (R3) Program. On February 9, 2018, an allocation of Community Development Block Grant - Disaster Recovery (CDBG-DR) funds was approved by the United States Department of Housing and Urban Development (HUD) under the Federal Register Volume 83, No. 28, 83 FR 5844, to assist the Commonwealth of Puerto Rico in meeting unmet needs in the wake of Hurricanes Irma and Maria. On August 14, 2018, an additional \$8.22 billion recovery allocation was allocated to Puerto Rico under the Federal Register Volume 83, No. 157, 83 FR 40314. With these funding allocations, the Puerto Rico Department of Housing (Housing) aims to lead a comprehensive and transparent recovery for the benefit of Puerto Rico residents.

On behalf of PRDOH and the subrecipient, the Puerto Rico Department of Agriculture, we are submitting documentation for activities proposed by Jahaira Rivera Solto in Barrio Buenos Aires, Sector El Jobo, Carr 128 in the municipality of Lares. The proposed project consists of the purchase and installation of a new 60'  $\times$  100' Tunnel-type greenhouse with straight walls covered with plastic materials that will be used for hydroponic cultivation of lettuce and cilantrillo. The project also includes the purchase of a utility vehicle. The new hydroponic system will use the existing system that carries water to the existing greenhouse. The pipes will run above ground. The greenhouse installation includes arches on the ceiling in 1 1/4 inch pipes spaced 8 feet apart with a 1 1/2  $\times$  1 anchors that will be buried two feet deep.

Based on the submitted documentation, the Program requests a concurrence that a determination of No Historic Properties Affected is appropriate for this proposed project.



Please contact me by email at <a href="mailto:lauren.poche@horne.com">lauren.poche@horne.com</a> or phone at 225-405-7676 with any questions or concerns.

Kindest regards,

Jamen B. Pocke

Lauren Bair Poche, M.A.

Architectural Historian, Historic Preservation Senior Manager

Attachments

PUERTO RICO 2017 DISASTER RECOVERY, CDBG-DR PROGRAM

**REGROW PUERTO RICO PROGRAM** 

**Section 106 NHPA Effect Determination** 

Subrecipient: Jahaira Rivera Solto

PR-RGRW-00048

Project Location (Street Address): Barrio Buenos Aires Sector El Jobo Carr 128 | City: Lares, PR

GOVERNMENT OF PUERTO RICO

Project Location: Barrio Buenos Aires Sector El Jobo Carr 128, Lares, PR

Project Coordinates: 18.270681 -66.863097

TPID (Número de Catastro): 186-000-001-23

Type of Undertaking:

☐ Substantial Repair

☑ New Construction

Construction Date (AH est.): n/a Property Size (acres): 13.54

**SOI-Qualified Archaeologist**: Site Visit by: Jaqueline López Meléndez

**Date Reviewed**: February 7, 2023

In compliance with Section 106 of the National Historic Preservation Act (NHPA), the Program is responsible for identifying historic properties listed in the NRHP and any properties not listed that would be considered eligible for listing that are located within the geographic area of potential effects (APE) of the proposed project and assessing the potential effects of its undertakings on these historic properties.

#### **Project Description (Undertaking)**

The undertaking consists of the purchase and installation of a new 60' x 100' Tunnel-type greenhouse with straight walls covered with plastic materials that will be used for hydroponic cultivation of lettuce and cilantrillo. The project also includes the purchase of a utility vehicle. The new hydroponic system will use the existing system that carries water to the existing greenhouse. The pipes will run above ground. The greenhouse installation includes arches on the ceiling in  $1\ 1/4$  inch pipes spaced 8 feet apart with a  $1\ 1/2\ x\ 1$  anchors that will be buried two feet deep.

#### **Area of Potential Effects**

As defined in 36 CFR §800.16(d), the area of potential effects (APE) is the geographic area or areas within which an undertaking may directly or indirectly cause changes in the character or use of historic properties if any such properties exist. Based on this definition and the nature and scope of the Undertaking, the APE has been defined as the area potentially impacted by ground disturbing activities related to the installation of the metal structure. The area of potential effects (APE) measures 0.582001 acres (2,355.27square meters).

#### Identification of Historic Properties – Archaeology

A Program contracted Historic Preservation Specialist meeting the Secretary of the Interior's Professional Qualification Standards (36 CFR Part 61), conducted background research to identify archaeological surveys, previously recorded archaeological sites, and National Register districts within a 0.5 miles radius. Background research indicates no resources are present within the 0.50 miles study area. The closest identified cultural resource to the project area is Hacienda La Esperanza (LR0200007) located 0.89 miles northwest of the APE.

PUERTO RICO 2017 DISASTER RECOVERY, CDBG-DR PROGRAM
REGROW PUERTO RICO PROGRAM
Section 106 NHPA Effect Determination

Subrecipient: Jahaira Rivera Solto
PR-RGRW-00048

Project Location (Street Address): Barrio Buenos Aires Sector El Jobo Carr 128

City: Lares, PR

The project area does not have cultural resources that are included in or eligible for the National Register of Historic Places (NRHP) or in a Traditional Urban Center or Historic District.

On February 7, 2023, we visually inspected the project area. The new greenhouse will be placed to the west of an existing greenhouse. The land has a moderate slope and the surface is completely covered with vegetation. Where the existing greenhouse is located is a plain created with heavy machinery. There is a cut in the ground to the east and the surface around the existing greenhouse has good visibility. During the visual inspection of the exposed surface, we found no evidence of archaeological cultural resources within the APE (Photos 1-3)

#### **Determination**

Review of existing archaeological background information and the results of the surface walkover to the project area indicate that there are no historic properties or cultural resources within the 0.50-miles radius study area or within the project APE.

Review of existing background information found that the proposed project area is not within the boundaries or visual APE of an eligible / listed National Register of Historic Places (NRHP) nor to a Traditional Urban Center / Historic District. Visual inspection of the APE of the building and its surroundings found no evidence of cultural materials.

The impacts of construction access to the area, generational use of the land for agriculture, and cutting and grading of the original surface have altered the landscape. The topography, which is characterized by moderate to steep slopes of more than 30 degrees, is considered excessive for prehistorical and historic sites.

We have concluded that the undertaking will not affect any historic properties and that a determination of No Historic Properties Affected is appropriate for this project.

PUERTO RICO 2017 DISASTER RECOVERY, CDBG-DR PROGRAM		
ReGrow Puerto Rico Program	GOVERNMENT OF PUERTO RICO DEPARTMENT OF HOUSING	
Section 106 NHPA Effect Determination		
Subrecipient: Jahaira Rivera Solto		
PR-RGRW-00048		
Project Location (Street Address): Barrio Buenos Aires Sector El Jobo Carr 128	City: Lares, PR	

Troject Location (officer) (dates). Dather Decrease Affect Decrease 21.	Olly: Eares, 1 K		
Recommendation (Please keep on same page as SHPO Staff Sec	ction)		
The Puerto Rico Department of Housing requests that the Puerto following determination is appropriate for the undertaking (Choo			
☑ No Historic Properties Affected			
□ No Adverse Effect			
Condition (if applicable):			
□ Adverse Effect			
Proposed Resolution (if appliable)			
This Section is to be Completed by SHPO Staff Only			
The Puerto Rico State Historic Preservation Office has reviewed and:	d the above information		
☐ Concurs with the information provided.			
□ <b>Does not concur</b> with the information provided.			
Comments:			
Carlos Rubio-Cancela	Data		
01 1 11 1 1 1 1 1 1 1 1 1 1 1 1 1 1 1 1	Date:		

REGROW PUERTO RICO PROGRAM

**Section 106 NHPA Effect Determination** 

Subrecipient: Jahaira Rivera Solto

PR-RGRW-00048

Project Location (Street Address): Barrio Buenos Aires Sector El Jobo Carr 128

City: Lares, PR

GOVERNMENT OF PUERTO RICO

### Project (PR-RGRW-00048) Location – Area of Potential Effect Map (Aerial)



# Area of Potential Effect

Puerto Rico Department of Housing ReGrow

### Application ID: PR-RGRW-00048

Jahaira Rivera Soto Barrio Buenos Aires Sector El Jobo Carr 128 Lares, PR 00669 Catastro: 186-000-001-23

Lat: 18.270681, Lon: -66.863097





PR-RGRW-00048 Parcel

CRIM Parcels

Senvice Layer Credits: Sources: Esri, HERE, Del orme, USQS, Intermap, Increment P Corp., NRCAN, Esri Japan, MET, Leric China (Hong Kong), Esri (Thailand), MaprnyIndia, © OpenStreetMap contributors, and the GIS User Community and Google Earth



Centro de Recaudación de Ingresos Municipales (CRIM) https://catastro.crimpr.net/cdprpc/

REGROW PUERTO RICO PROGRAM

**Section 106 NHPA Effect Determination** 

Subrecipient: Jahaira Rivera Solto

PR-RGRW-00048

Project Location (Street Address): Barrio Buenos Aires Sector El Jobo Carr 128



City: Lares, PR

### Project (PR-RGRW-00048) Location - Aerial Map



# Location: Aerial Map Puerto Rico Department of Housing ReGrow

### Application ID: PR-RGRW-00048

Jahaira Rivera Soto Barrio Buenos Aires Sector El Jobo Carr 128 Lares, PR 00669 Catastro: 186-000-001-23


Lat: 18.270681, Lon: -66.863097







PR-RGRW-00048 Parcel CRIM Parcels



Service Layer Credis: Sources: Esri, HERE, DeLorme, USGS, Intermap, Increment P Corp., NRCAN, Esri Japan, METI, Esri China (Hong Kong), Esri (Thailand), MapmyIndia, @ OpenStreetMap contributors, and the GB User Community Source: Esri, Maxar, Earthslar Geographics, and the GIS User Community and Coggle Earth



Centro de Recaudación de Ingresos Municipales (CRIM) https://catastro.crimpr.net/cdprpc/

REGROW PUERTO RICO PROGRAM

**Section 106 NHPA Effect Determination** 



PR-RGRW-00048

Project Location (Street Address): Barrio Buenos Aires Sector El Jobo Carr 128

City: Lares, PR

GOVERNMENT OF PUERTO RICO

### Project (PR-RGRW-00048) Location - USGS Topographic Map

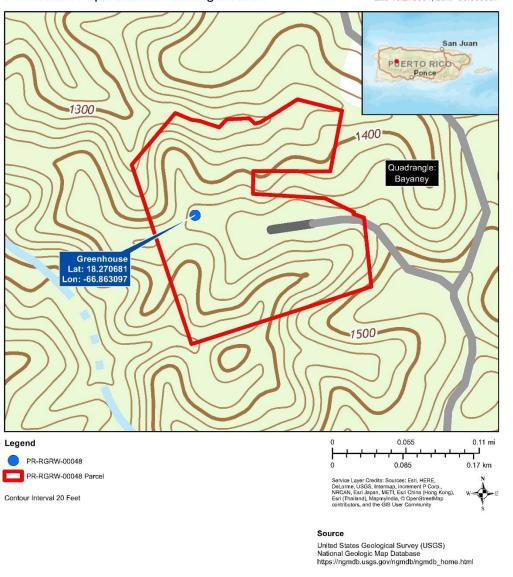
# BYA BEHAR-YBARRA & ASSOCIATES LLC

# Location: USGS Topographic Map Puerto Rico Department of Housing ReGrow

### Application ID: PR-RGRW-00048

Jahaira Rivera Soto Barrio Buenos Aires Sector El Jobo Carr 128 Lares, PR 00669 Catastro: 186-000-001-23

Lat: 18.270681, Lon: -66.863097



REGROW PUERTO RICO PROGRAM

**Section 106 NHPA Effect Determination** 

Subrecipient: Jahaira Rivera Solto

PR-RGRW-00048

Project Location (Street Address): Barrio Buenos Aires Sector El Jobo Carr 128

City: Lares, PR

GOVERNMENT OF PUERTO RICO

### Project (PR-RGRW-00048) Location – Soils Map (Only if Archaeology Review is Required)



Soils Map
Puerto Rico Department of Housing ReGrow

### Application ID: PR-RGRW-00048

Jahaira Rivera Soto Barrio Buenos Aires Sector El Jobo Carr 128 Lares, PR 00669 Catastro: 186-000-001-23

Lat: 18.270681, Lon: -66.863097



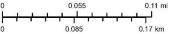




PR-RGRW-00048 Parcel Soil Map Unit Symbol

### Soil Map Unit Symbol

- · CoF2 Consumo clay, 40 to 60 percent slopes
- HmD Humatas clay, 12 to 20 percent slopes
- \* HmE2 Humatas clay, 20 to 40 percent slopes
- \* HmF2 Humatas clay, 40 to 60 percent slopes



rce: Esri, Maxar, Earthstar Geographics, and the User Community and Google Earth



Natural Resources Conservation Service (NRCS)

Gridded Soil Survey Geographic Database (gSSURGO) https://data.nal.usda.gov/dataset/soil-survey-geographic-database-ssurgo



Subrecipient: Jahaira Rivera Solto

PR-RGRW-00048

Project Location (Street Address): Barrio Buenos Aires Sector El Jobo Carr 128

City: Lares, PR

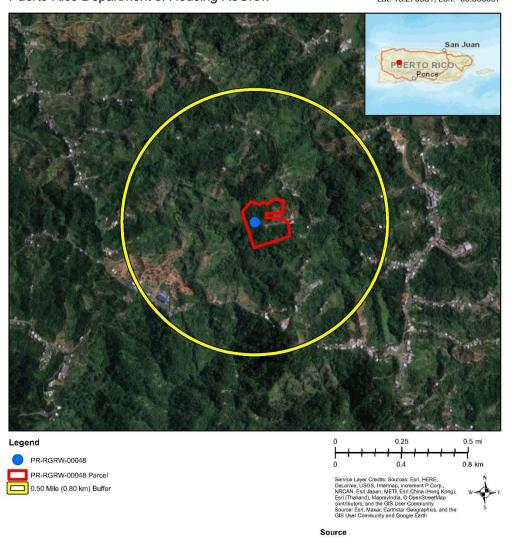
### Project (PR-RGRW-00048) Location with Previous Investigations - Aerial Map



## Previous Investigations: Aerial Map Puerto Rico Department of Housing ReGrow

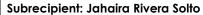
Jahaira Rivera Soto Barrio Buenos Aires Sector El Jobo Carr 128 Lares, PR 00669 Catastro: 186-000-001-23 Lat: 18.270681, Lon: -66.863097

Application ID: PR-RGRW-00048



REGROW PUERTO RICO PROGRAM

**Section 106 NHPA Effect Determination** 



PR-RGRW-00048

Project Location (Street Address): Barrio Buenos Aires Sector El Jobo Carr 128

City: Lares, PR

GOVERNMENT OF PUERTO RICO

### Project (PR-RGRW-00048) Location with Previously Recorded Cultural Resources **USGS** Topographic Map



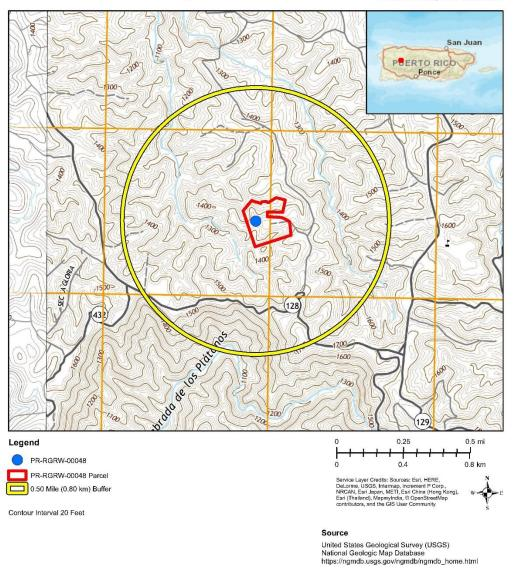
# Previous Investigations: USGS Topographic Map

Puerto Rico Department of Housing ReGrow

### Application ID: PR-RGRW-00048

Jahaira Rivera Soto Barrio Buenos Aires Sector El Jobo Carr 128 Lares, PR 00669

Catastro: 186-000-001-23 Lat: 18.270681, Lon: -66.863097



Puerto Rico 2017 Disaster Recovery, CDBG-DR Program

REGROW PUERTO RICO PROGRAM

**Section 106 NHPA Effect Determination** 

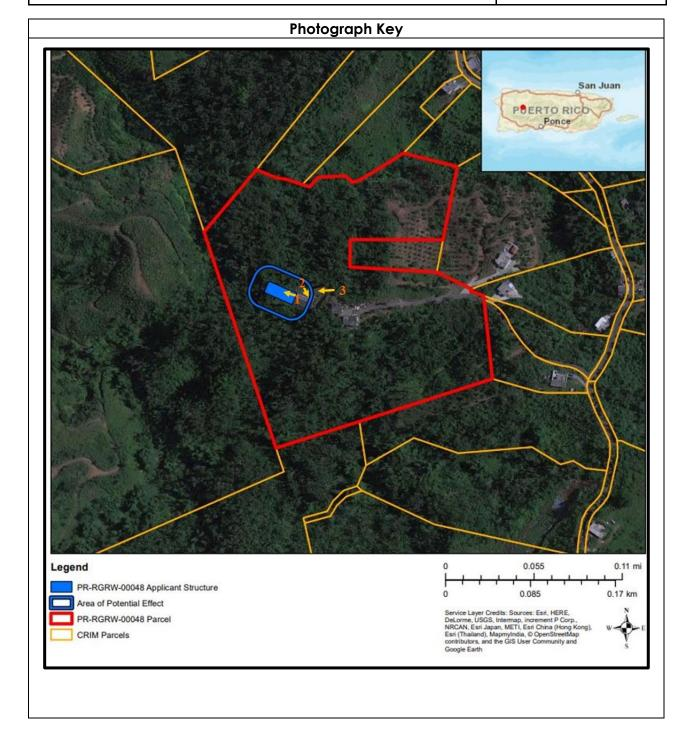
Subrecipient: Jahaira Rivera Solto

PR-RGRW-00048

Project Location (Street Address): Barrio Buenos Aires Sector El Jobo Carr 128



City: Lares, PR



REGROW PUERTO RICO PROGRAM

Section 106 NHPA Effect Determination

Subrecipient: Jahaira Rivera Solto

PR-RGRW-00048

Project Location (Street Address): Barrio Buenos Aires Sector El Jobo Carr 128

City: Lares, PR

GOVERNMENT OF PUERTO RICO DEPARTMENT OF HOUSING



Photo #: 1

Date: February 7, 2023

**Description (include direction):** Area where the new greenhouse will be placed, looking at west.



Photo #: 2

Date: Date: February 7, 2023

**Description (include direction):** Project area, looking west.

11

REGROW PUERTO RICO PROGRAM

**Section 106 NHPA Effect Determination** 

Subrecipient: Jahaira Rivera Solto

PR-RGRW-00048

Project Location (Street Address): Barrio Buenos Aires Sector El Jobo Carr 128

City: Lares, PR

GOVERNMENT OF PUERTO RICO



Photo #: 3

Date: February 7, 2023

Date: Date: February 7, 2023

**Description (include direction):** Project area, looking northwest.



October 20, 2022

### Arch. Carlos A. Rubio Cancela

Executive Director State Historic Preservation Officer Cuartel de Ballajá Bldg. San Juan, Puerto Rico

Re: Authorization to Submit Documents

Dear Arch. Rubio Cancela:

The U.S. Department of Housing (HUD) approved the allocations of Community Development Block Grant (CDBG-DR) funds on February 9, 2018. It also approved the allocation of Community Development Block Grant Mitigation (CDBG-MIT) funds on January 27, 2020. The purpose of these allocations is to address unsatisfied needs as a result of Hurricanes Irma and Maria in September 2017; and to carry out strategic and high-impact activities to mitigate disaster risks and reduce future losses.

To comply with the environmental requirements established by HUD, the Department of Housing of Puerto Rico (PRDOH) contracted Horne Federal LLC to provide environmental registry review services, among others, that will support the objectives of the agenda for both CDBG-DR and CDBG -MIT Programs.

In line to expedite the processes, Horne Federal LLC, is authorized to submit to the State Historic Preservation Officer, documentation of projects related to both the CDBG-DR and CDBG-MIT on behalf of PRDOH.

Cordially,

Juan C Pérez Bofill, P.E. M.Eng Director of Disaster Recovery CDBG DR-MIT



**Appendix 2** 



You are here: EPA Home > Green Book > National Area and County-Level Multi-Pollutant Information > Puerto Rico Nonattainment/Maintenance Status for Each County by Year for All Criteria Pollutants

# Puerto Rico Nonattainment/Maintenance Status for Each County by Year for All Criteria Pollutants

Data is current as of March 31, 2023

Listed by County, NAAQS, Area. The 8-hour Ozone (1997) standard was revoked on April 6, 2015 and the 1-hour Ozone (1979) standard was revoked on June 15, 2005.

\* The 1997 Primary Annual PM-2.5 NAAQS (level of 15  $\mu$ g/m³) is revoked in attainment and maintenance areas for that NAAQS. For additional information see the PM-2.5 NAAQS SIP Requirements Final Rule, effective October 24, 2016. (81 FR 58009)

Change the State:	
PUERTO RICO 🕶	GO

Important	Notes		Download	<b>National Datas</b>	et: dbf   xls	Data	dictionary	(PDF)		
	NAAQS	Area Name	Nonattainment in Year	Redesignation to Maintenance	Classification	Whole or/ Part County	Population (2010)	State/ County FIPS Codes		
PUERTO RICO										
Arecibo Municipio	(2008)	Arecibo, PR	11 12 13 14 15 16 17 18 19 20 21 22 23	//		Part	32,185	72/013		
Bayamon Municipio	Sulfur Dioxide (2010)	San Juan, PR	181920212223	//		Part	22,921	72/021		
G-4	Sulfur	San Juan, PR	181920212223	//		Whole	28,140	72/033		
Guaynabo Municipio	PM-10	Mun. of Guaynabo, PR	929394959697989900010203040506070809	02/11/2010	Moderate	Part	90,470	72/061		
Guaynabo Municipio	Sulfur Dioxide (2010)	San Juan, PR	181920212223	//		Part	23,802	72/061		
Colinga	Dioxide	Guayama-	181920212223	//		Part	23,401	72/123		
San Juan Municipio	Sulfur	Con Inon	181920212223	//		Part	147,963	72/127		
Toa Baja Municipio		San Juan, PR	181920212223	//		Part	52,441	72/137		

Important Notes

Discover. Connect. Ask.