Environmental Assessment

Determinations and Compliance Findings for HUD-assisted Projects 24 CFR Part 58

Project Information

Project ID: PR-RGRW-01294

Project Name: Pío Pío Farm's Corp

Responsible Entity: Puerto Rico Department of Housing

Grant Recipient (if different than Responsible Entity): same as above

State/Local Identifier: Puerto Rico / Municipio of San Germán

Preparer: Allyson Rezac, Deputy Program Manager

Certifying Officer Name and Title:

Permit and Environmental Compliance Officers:

Sally Acevedo Cosme

Pedro De León Rodriguez

Ivelisse Lorenzo Torres

Santa Damarys Ramírez Lebrón

Janette I. Cambrelén

Limary Vélez Marrero

Mónica M. Machuca Ríos

Abdul X. Feliciano Plaza

Javier Mercado Barrera

Priscilla Toro Rivera

María T. Torres Bregón - Environmental Compliance Manager

Angel G. López-Guzmán - Deputy Director

Juan C. Perez Bofill - Director for Disaster Recovery

Direct Comments to: environmentcdbg@vivienda. pr.gov

Project Location:

The proposed project, which includes the purchase of land, the purchase and installation of a chicken coop is located on an approximate 1.9-acre parcel (Parcel Number 333-009-247-09-000) located at Carretera 102 KM 27.9 Barrio Maresua Abajo, San Germán, Puerto Rico 00683, 18.089736, -67.073807, (see **Appendix A, Figure 1**- Site Location and **Figure 2**- Site Vicinity). The property is in a moderately urbanized area in

the southwestern portion of San Germán. Access to the project site is provided via a paved road from Puerto Rico Highway 102.

The applicant has identified one potential location for project activities related to the Intended Use of Grant Funds that is being evaluated under this Environmental Assessment, also shown on Figures 1 and 2:

• Greenhouse Structure Option 1 (18.08 5, -67.073932) is in the northern portion of the parcel.

Description of the Proposed Project [24 CFR 58.32; 40 CFR 1508.25]:

The proposed project includes the purchase of an approximate 1.9-acre parcel (Parcel Number 333-009-247-09), the purchase and installation of three modular greenhouse structures adapted for the purpose of housing chickens (chicken coop) on the purchased parcel.

The greenhouses to be used as a chicken coop will total 6,400 square feet (sq ft) (0.1469238 acre) in area and 10 feet in height. They will be connected into one structure, constructed in an inverse "U" shape with the largest (Greenhouse / Coop 2) being 4096 sq. ft. (0.094032 acre), situated inside the northern parcel boundary. Greenhouse / Coop 1 will be a 1600 sq. ft. (0.036731 acre) addition attached to the western end and Greenhouse / Coop 3 will be a 704 sq. ft. (0.016162 acre) addition on its eastern end. The structures will be manufactured off-site and assembled on site, erected on bare ground. Some minor ground leveling may be required prior to installation of the structures to smooth out a few bumps; however, it is not anticipated that major amounts of ground will be moved. The frames will be secured using poles that will be placed approximately 2 ft into the ground. Poles used to create its frame will be spaced approximately 4 ft apart and poles used to create its door will be spaced about 8 feet apart. The greenhouse structures will be modified to house chickens and used to collect eggs from laying hens.

Waste generated by the chicken coop will be treated on-site and turned into manure that will be donated to other farmers and associated off-site farming activities. The applicant will cover the ground with agricultural lime to neutralize the acidity of the soil and any odors. Agricultural lime will also support the development of plants by adding nutrients and reducing the toxicity of the soils. The applicant will then cover the agricultural lime with sawdust or wood chips to create composted chicken manure. The applicant will then either dispose of the manure or donate it to other farmers, such as the Association of Farmers or other non-profit organizations. The creation of composted chicken manure will be funded by the applicant's own funds and are not included in the applicant's Intended Use of Grant Funds application.

Electricity for the project will be provided by solar panels that will be installed on bare ground. The solar panels will be purchased with private funding and are not included in the applicant's Intended Use of Grant Funds application. Electricity from the solar panels will be provided through an above-ground connection. Water for the project will be provided by Puerto Rico Aqueduct and Sewers Authority (PRASA). Water from PRASA will

be provided through an existing water connection. No underground connections are required for the proposed project.

The completed greenhouse / chicken coop will primarily be constructed off-site and delivered to the project site for minor assembly and installation. The project will have some minor ground disturbance for the installation of the poles for the new structure. No vegetation clearing, pruning, or tree clearing is required for construction.

Statement of Purpose and Need for the Proposal [40 CFR 1508.9(b)]:

In September of 2017, Hurricanes Irma and María produced sustained winds and intense rainfall that decimated agricultural production across the island of Puerto Rico. These hurricanes caused the loss of eighty percent of crop value island wide, exacerbating challenges to food security and agricultural business development. The Puerto Rico Department of Agriculture (PRDA) estimated seven hundred and eighty million dollars (\$780 million) worth of damages from the hurricanes to the agricultural sector of the economy.

Many properties were damaged in Hurricane Maria, resulting in struggling businesses. The Re-Grow Puerto Rico Urban-Rural Agriculture Program (Re-Grow Program) will develop greater agricultural capacity and address the needs created by Hurricanes Irma and María with a substantial investment of CDBG-DR funds for a wide variety of viable and sustainable agricultural activities.

The applicant does not have the resources to purchase land and agricultural infrastructure nor has the applicant received any other outside source of funding for the project. The new chicken coop will allow the applicant to establish a chicken farm and increase local agricultural production. The project as a whole will support continued local agricultural production during future disasters.

Agencies consulted for the proposed project are provided in the *List of Sources*, *Agencies* and *Persons Consulted* section of this Environmental Assessment (EA). Further discussion of the environmental impacts of the proposed action and alternatives is provided in the Cumulative Impact Analysis, Alternatives/No Action Alternative, and Summary of Findings.

Existing Conditions and Trends [24 CFR 58.40(a)]:

The property is in a moderately urbanized area in the southwestern portion of San Germán Municipio. The parcel is designated as Productive Agriculture (A-P) land use and classified as Specially Protected Rustic Land – Agricultural (SREP-A). Land use immediately surrounding the parcel consists primarily of undeveloped agricultural land to the north, east, and west and low-density residential land to the south. Surrounding properties are designated as farmland and are used for livestock activities.

The property is undeveloped and consists of relatively flat topography and grassland and ruderal vegetation. The property is accessed from the south via a paved road from

Puerto Rico Highway 102. The proposed chicken coop site is currently undeveloped and consists of grassland and ruderal vegetation. The proposed activities are consistent with the current land use.

Funding Information

Grant Number	HUD Program	Funding Amount
B-17-DM-72-0001, B-18-DP-72-0001, B-19-DP-78-0002, B-18-DE-72-0001	Community Development Block Grant – Disaster Recovery (CDBG- DR)	\$11,938,162,230

Estimated Total HUD Funded Amount: \$134,895.00

Estimated Total Project Cost (HUD and non-HUD funds) [24 CFR 58.32(d)]: \$144,890.00

Compliance with 24 CFR 58.5 and 58.6 Laws and Authorities

Record below the compliance or conformance determinations for each statute, executive order, or regulation. Provide credible, traceable, and supportive source documentation for each authority. Where applicable, complete the necessary reviews or consultations and obtain or note applicable permits of approvals. Clearly note citations, dates/names/titles of contacts, and page references. Attach additional documentation as appropriate.

Compliance Factors: Statutes, Executive Orders, and Regulations listed at 24 CFR §58.5 and §58.6	Are formal compliance steps or mitigation required?	Compliance Determinations
STATUTES, EXECUTIVE ORDERS,	AND REGULATIO	ONS LISTED AT 24 CFR 58.6
Airport Hazards 24 CFR Part 51 Subpart D	Yes No	The project site is not within 2,500 ft of a civil primary or commercial service airport or within 15,000 ft of a military airport. The nearest civil primary or commercial service airport, Eugenio Maria de Hostos, is located 65,171 ft (12 miles [mi]) from the project site. The nearest military airport, Luis Munoz Marin International Airport, is located 388,226 ft (74 mi) from the project site. No further evaluation is required. The project is in compliance with airport hazards requirements. The Airport Hazards Partner Worksheet and Airport Hazards Map (Figure B 1-1) are provided in Appendix B,
Coastal Barrier Resources Coastal Barrier Resources Act, as amended by the Coastal Barrier Improvement Act of 1990 [16 USC 3501]	Yes No	The project site is not located in a Coastal Barrier Resource Systems Unit (CBRS) or Otherwise Protected Area (OPA). There are no CBRS units in San Germán Municipio. The closest CBRS unit, Punta Carenero, is located 37,469 ft (7 mi) from the project site. No further evaluation is required. The project is in compliance with the Coastal Barrier Resources Act.

		The Coastal Barrier Resources Act Partner Worksheet and Coastal Barrier Resources Map (Figure B 2-1) are provided in Appendix B, Attachment 2.
Flood Disaster Protection Act of 1973 and National Flood Insurance Reform Act of 1994 [42 USC 4001-4128 and 42 USC 5154a]	Yes No	A review of the FEMA Flood Insurance Rate Map (FIRM), Community Panel 72000C1555J (effective date 11/18/2009), shows the northwestern portion of the project site and greenhouse structure is in Flood Zone AE, which is a Special Flood Hazard Area (SFHA). The remaining portion of the project site and structure is in Flood Zone X, which is not a SFHA. Flood insurance is not required due to the proposed activity not involving a habitation building and FEMA does not provide coverage under the National Flood Insurance Program. No further evaluation is required. The project is in compliance with the Flood Disaster Protection Act and National Flood Insurance Reform Act. The Flood Insurance Partner Worksheet and FIRM (Figure B 3-1) are provided in Appendix B, Attachment 3.
STATUTES, EXECUTIVE ORDERS,	AND REGULATION	ONS LISTED AT 24 CFR 58.5
Clean Air Clean Air Act, as amended, particularly section 176(c) & (d); 40 CFR Parts 6, 51, 93	Yes No	The project site is in San Germán Municipio, which is within a U.S. Environmental Protection Agency (USEPA) designated attainment area. Municipios in Nonattainment or Maintenance areas include Arecibo, Bayamon, Catano, Guaynabo, Salinas, San Juan and Toa Baja. The project includes the purchase of land and the purchase and installation of a greenhouse for use as a chicken coop. The project is not anticipated to have a negative impact on air quality. Emissions associated with the proposed actions are temporary and limited to the use of small construction equipment and will be well below the Federal General Conformity Rule de minimis thresholds.

		No further evaluation is required. The project is in compliance with the Clean Air Act. The Air Quality Partner Worksheet, List of Non-Attainment/Maintenance Status Counties in Puerto Rico, and Clean Air Map (Figure B 4-1) are provided in Appendix B, Attachment 4.
Coastal Zone Management Coastal Zone Management Act, sections 307(c) & (d)	Yes No	The project site is not located within the Puerto Rico Coastal Management Zone. The closest coastal zone area is located 26,877 ft (5 mi) from the project site. No further evaluation is required. The project is in compliance with the Coastal Zone Management Act. The Coastal Zone Management Partner Worksheet and Coastal Zone Map (Figure B 5-1) are provided in Appendix B, Attachment 5.
Contamination and Toxic Substances 24 CFR Part 58.5(i)(2)	Yes No	The project site was evaluated for potential contamination by conducting a field site inspection on August 22, 2023 to identify any onsite hazards including, but not limited to, soil staining, above ground storage tanks, signs of underground storage tanks, odors, hazardous debris etc. The site inspection did not identify any onsite hazards, stained soil or vegetation and the project is in compliance with contamination and toxic substances requirements. HUD issued a notice effective April 11, 2024 for compliance in the consideration of radon for all projects receiving HUD funding. This applies to any structure associated with a HUD funded project where the intention is for the structure to be occupied for four or more hours a day. This project includes the purchase of land and the purchase and installation of a chicken coop whose primary purpose is to provide space for agricultural use; therefore, it falls under the exemptions listed in

"Considering radon in the environmental review" of the CPD memo.

In addition, a desktop review of USEPA databases, NEPAssist, and other sources was conducted to determine if the project site was located near dump sites, junk yards, landfills, hazardous waste sites, or industrial sites, including **USEPA** National Priorities List Sites (Superfund sites), CERCLA or stateequivalent sites, RCRA Corrective Action sites with release(s) or suspected release(s) requiring clean-up action and/or further investigation. The parcel has been used for agricultural purposes and there has been no change in land use in the last 20 years. The project is located in a rural area of San Germán Municipio and will continue to be used for agricultural purpose.

The desktop review did not find any of the above-listed toxic, hazardous or radioactive substances in or within 3,000 feet of the project area. The project is in compliance with contamination and toxic substances requirements.

The project includes the purchase of land and the purchase and installation of a chicken coop. Waste generated by the chicken coop will be treated onsite and turned into manure that will be donated to other farmers and associated off-site farming activities. The applicant will cover the ground with agricultural lime to neutralize the acidity of the soil and any odors. Agricultural lime will also support the development of plants by adding nutrients and reducing the toxicity of the soils. The applicant will then cover the agricultural lime with sawdust or wood chips to create composted chicken manure for donation to off-site agricultural activities. These activities will be covered under a permit for disposal of chicken waste.

		The Contamination and Toxics Substances Partner Worksheet, Site Inspection Report (Appendix C), and Contamination and Toxic Substances Map (Figure B 6-1) are provided in Appendix B, Attachment 6.
Endangered Species Act of 1973, particularly section 7; 50 CFR Part 402	Yes No	The project includes the purchase of land and the purchase and installation of a chicken coop. The project involves activities that have the potential to affect protected species or habitats including but not limited to activities such as ground disturbance. Threatened, endangered, and migratory bird species were identified by reviewing data from the United States Fish and Wildlife Service (USFWS) Information and Planning Consultation (IPaC) Tool and the Puerto Rico Department of Natural and Environmental Resources (DNER) Species Ranges database. In addition, critical species habitat was reviewed through the USFWS IPaC, Critical Habitat Portal, and the DNER Puerto Rico State Wildlife Action Plan, a Ten-Year Review database. The review identified one federally listed species (Puerto Rican boa [Chilobothrus inornatus]) with the potential to occur within the project area. There is no designated or proposed critical habitat within the project area; the closest final designated critical habitat is located 2 miles (9,081 ft) away. The project activities will result in ground disturbing activities for the installation of corner posts for the structure. A qualified biologist reviewed the proposed activity location(s) and determined that there is no suitable habitat present for any federal or state listed species at the proposed project location. Therefore, as currently designed, the proposed project activities are Not Likely to

		Adversely Affect any federally listed species. If a Puerto Rican Boa is found in the project action site, work shall cease until the Boa moves off on its own. If the Boa does not move off, the CM shall contact the Puerto Rico Department of Natural and Environmental Resources and ask for them to relocate the Boa. USFWS has developed the following conservation measures for the Boa that will be implemented during construction. The Endangered Species Act Partner Worksheet, Threatened and Endangered Species Technical Memorandum with IPaC, and Critical Habitat Map (Figure B 7-1) are provided in Appendix B, Attachment 7.
Explosive and Flammable Hazards 24 CFR Part 51 Subpart C	Yes No	The project includes the purchase of land and the purchase and installation of a greenhouse for use as a chicken coop. The project itself is not the development of a hazardous facility nor will the project increase residential densities. No further evaluation is required. The project is in compliance with explosive and flammable hazard requirements. The Explosive and Flammable Hazards Partner Worksheet is provided in Appendix B, Attachment 8.
Farmlands Protection Farmland Protection Policy Act of 1981, particularly sections 1504(b) and 1541; 7 CFR Part 658	Yes No	Per the USGS/NRCS Web Soil Survey, the project area crosses one mapped soil series: CoA (Coloso clay, 0 to 2 percent slopes, occasionally flooded). Prime farmlands or farmlands of statewide importance are within the project area. This project does not include any activities that could potentially convert agricultural land to non-agricultural use. Although the project includes new construction, the project is exempt from review under the Farmland Protection Policy Act (FFPA) as the project is limited

		to construction of on-farm structures needed for farm operations. No further review is required. The project is in compliance with the Farmland Protection Policy Act. The Farmlands Protection Partner Worksheet and Prime Farmland Map (Figure B 9-1) are provided in Appendix B, Attachment 9.
Executive Order 11988, particularly section 2(a); 24 CFR Part 55	Yes No	An Advisory Base Flood Elevation (ABFE) map was developed by FEMA for this FIRM, which shows that the northwestern portion of the 1.9- acre project site is in the 100-year floodplain (Flood Zone AE); therefore an 8-Step Process is required. Floodplain impacts associated with the project are limited to the installation of a purchase of land and the purchase and installation of a greenhouse for use as a chicken coop within .1469238 acres of the floodplain. The Puerto Rico Department of Housing (PRDOH) completed an eight-step process in order to comply with EO 11988. An Early notice published on 03/09/2024 and subsequent final notice published on 06/22/2024; no comments were received. The project will further minimize potential impacts by requiring applicant contractors to implement appropriate best management practices ([BMPs] including proper site management, implementation and maintenance of erosion and sedimentation control measures, and soil stabilization) during construction activities. The project is in compliance with Executive Order 11988. PFIRMs in Puerto Rico were only developed for certain sections of the municipalities of Carolina, Canovanas, Loiza, San Juan and Trujillo Alto. The proposed project is located in the municipality of San Germán; However, the proposed project is not within an area where a PFIRM was developed.

		Therefore, PFIRM was not considered in the review. HUD implemented new floodplain regulations under 89 FR 30850 effective June 24, 2024, which created the Federal Flood Risk Management Standard (FFRMS). The current project comprises non-critical actions that are within the FFRMS floodplain using the .2 Percent Flood Approach, therefore the project will be floodproofed in alignment with FEMA certification requirements post-construction and the 8-step process was completed. The Floodplain Management Partner Worksheet, Public Notice (published March 9, 2024), 8-Step Analysis, and ABFE Floodplain Map (Figure B 10-1) are provided in Appendix B, Attachment 10.
Historic Preservation National Historic Preservation Act of 1966, particularly sections 106 and 110; 36 CFR Part 800	Yes No	The project includes the purchase of land, and the purchase and installation of a chicken coop. Construction activities will occur on an undeveloped property and will include ground disturbing activities on previously undisturbed soil. State Historic Preservation Office (SHPO) consultation was performed. No National Historic Landmark (NHL) are within or near the project area. Record reviews and research were conducted at the SHPO and the Instituto de Cultura Puertorriqueña (ICP) to determine if any archaeologically sensitive resources could be present within a 0.5-mile radius. The results of the record search and the site inspection indicate that there are no historic properties or cultural resources within the 0.50-mile radius study area or within the project Area of Potential Effect (APE). Based on the results of the historic property

		determined that no historic properties will be affected. The determination was submitted to SHPO by PRDOH for concurrence on December 1, 2023, and SHPO concurred with the No Historic Properties Affected determination on December 6, 2023. No further evaluation is required. The project is in compliance with the National Historic Preservation Act. The Historic Preservation Partner Worksheet, Previously Recorded Cultural Resources Map (Figure B 11-1), and SHPO consultation are provided in Appendix B, Attachment 11.
Noise Abatement and Control Noise Control Act of 1972, as amended by the Quiet Communities Act of 1978; 24 CFR Part 51 Subpart B	Yes No	The project includes the purchase of land and the purchase and installation of a chicken coop and do not involve residential new construction or rehabilitation. No further evaluation is required. The project is in compliance with HUD's noise regulation.
Sole Source Aquifers Safe Drinking Water Act of 1974, as amended, particularly section 1424(e); 40 CFR Part 149	Yes No	According to the USEPA's Source Water Protection, Sole Source Aquifer Protection Program, there are no sole source aquifers in Puerto Rico. The Sole Source Aquifer Worksheet and Sole Source Aquifer map (Figure 12-1) are provided in Appendix B, Attachment 12.
Wetlands Protection Executive Order 11990, particularly sections 2 and 5	Yes No	The project site was reviewed for wetlands using the USFWS Wetland Inventory Mapper and a visual confirmation during the field site inspection. No wetlands were determined to be present on site. No further evaluation is required. The project is in compliance with Executive Order 11990. The Wetlands Protection Partner Worksheet and Wetland Map (Figure B 13-1) are provided in Appendix B, Attachment 13.

Wild and Scenic Rivers Wild and Scenic Rivers Act of 1968, particularly section 7(b) and (c)	Yes No	A review of the USFWS National Wild and Scenic River mapper identified no Wild and Scenic Rivers or National Rivers Inventory (NRI) rivers present in San Germán Municipio. The closest Wild and Scenic River segment is located 450,528 ft (85 mi) from the project site. No further evaluation is required. The project is in compliance with the Wild and Scenic Rivers Act.
		The Wild and Scenic Rivers Partner Worksheet and Wild and Scenic Rivers Map (Figure B 14-1) are provided in Appendix B, Attachment 14.
ENVIRONMENTAL JUSTICE		
Environmental Justice Executive Order 12898	Yes No	The ReGrow Program intends to alleviate negative economic impacts to, and strengthen, the agricultural industry in Puerto Rico. The project includes the purchase of land and the purchase and installation of a chicken coop. The project's direct and indirect impacts are limited to a small area on a single land parcel. The project will benefit the farm owner by improving agricultural use and production. The project would not facilitate development that would negatively affect human health or result in disproportionate adverse environmental impacts to low-income or minority populations. The project is in compliance with Executive Order 12898.
		The Environmental Justice Partner Worksheet and EJScreen Report are provided in Appendix B, Attachment 15 .

Environmental Assessment Factors [24 CFR 58.40; Ref. 40 CFR 1508.8 &1508.27] Recorded below is the qualitative and quantitative significance of the effects of the proposal on the character, features and resources of the project area. Each factor has been evaluated and documented, as appropriate and in proportion to its relevance to the proposed action. Verifiable source documentation has been provided and described in

support of each determination, as appropriate. Credible, traceable and supportive source documentation for each authority has been provided. Where applicable, the necessary reviews or consultations have been completed and applicable permits of approvals have been obtained or noted. Citations, dates/names/titles of contacts, and page references are clear. Additional documentation is attached, as appropriate. All conditions, attenuation or mitigation measures have been clearly identified.

Impact Codes: Use an impact code from the following list to make the determination of impact for each factor.

- (1) Minor beneficial impact
- (2) No impact anticipated
- (3) Minor Adverse Impact May require mitigation
- **(4)** Significant or potentially significant impact requiring avoidance or modification which may require an Environmental Impact Statement

	T	
Environmental Assessment Factor	Impact Code	Impact Evaluation
LAND DEVELOPMENT	•	
Conformance with Plans / Compatible Land Use and Zoning / Scale and Urban Design	ns / mpatible Land e and Zoning / ale and Urban	The project includes the purchase of land and the purchase and installation of a chicken coop. The project site location is designated as Productive Agriculture (A-P) land use and classified as Specially Protected Rustic Land – Agricultural (SREP-A). The proposed action is continued agricultural use of property, which is compatible with zoning and existing land use.
		Construction actions include new construction which increase the current function of the existing land use. There is no change in land use since the land will continue to be used for agriculture purposes. The project site is in a moderately rural area of San Germán Municipio, and project activities will not contribute to urban sprawl.
		Any necessary permits, including permits for disposal of solid waste from the chicken coop, should be obtained by the applicant and/or contractor from the appropriate department prior to construction activities.

Soil Suitability/ Slope/ Erosion/	2	The project includes the purchase of land and the purchase and installation of a chicken coop.
Drainage/Storm Water Runoff		Per the USGS/NRCS Web Soil Survey, the project area crosses one mapped soil series: CoA (Coloso clay, 0 to 2 percent slopes, occasionally flooded). Soil suitability will be assessed prior to construction and will be addressed during local permitting processes. Contractors will be required to use best management practices during construction to control erosion and prevent runoff. The soil is currently being used for agriculture purposes.
		Landslide data from the U.S. Geological Survey (USGS) indicates that no landslides have been mapped in project area (see Appendix A, Figure 3- USGS Landslide Map).
		Department of Natural and Environmental Resources (DNER) authorization may be required for any extraction, removal, excavation, and dredging of the components of the earth's crust.
Hazards and Nuisances including Site Safety and Noise	2	The project includes the purchase of land and the purchase and installation of a chicken coop. Contractors will be required to provide health and safety plans and monitoring during construction. Noise levels will temporarily increase during construction; however, program activities are limited to the existing farm property and will not elevate long-term ambient noise levels. Contractors will be required to comply with the applicable local noise ordinances. Noise impacts will be mitigated by restricting construction activities to daylight hours and at the time established in the Regulation for Noise Control and Pollution in Puerto Rico. Additionally, the project does not include housing to where inhabitants would be affected.

Environmental Assessment Factor	Impact Code	Impact Evaluation
SOCIOECONOMIC		
Employment and Income Patterns	2	The project includes the purchase of land and the purchase and installation of a chicken coop.

		The project is not anticipated to have a significant impact on employment and income patterns; however, the project may help restore employment opportunities and income patterns.
Demographic Character Changes, Displacement	2	The project includes the purchase of land and the purchase and installation of a chicken coop. The project is a moderately rural area of San Germán Municipio and will not alter the demographics or character of the surrounding community. Project activities will not result in any direct or indirect displacement of individuals or families.
Environmental Justice	2	The project includes the purchase of land and the purchase and installation of a chicken coop. The project's direct and indirect impacts are limited to a small area on a single land parcel. The project will benefit the farm owner by providing space for agricultural use and production. The project will not facilitate development that would negatively affect human health or result in disproportionate adverse environmental impacts to low-income or minority populations (see EJ Screen Report in Attachment 15).

Environmental Assessment Factor	Impact Code	Impact Evaluation
COMMUNITY FACILIT	TES AND SER	VICES
Educational and Cultural Facilities	2	The purchase of land and the purchase and installation of a chicken coop will occur on private land and will not contribute to any change in educational or cultural facilities or affect access to or capacity of educational or cultural facilities.
Commercial Facilities	2	The purchase of land and the purchase and installation of a chicken coop will increase agricultural production, resulting in a net positive impact to the applicant's farm commercial output and a positive benefit to surrounding commercial enterprises who purchase and sell the product; however, the project will not put undue pressure on commercial facilities.

Health Care and Social Services	2	The purchase of land and the purchase and installation of a chicken coop will occur on private land and will not affect access to or capacity of health care and social services.
Solid Waste Disposal / Recycling	2	The purchase of land and the purchase and installation of a chicken coop may cause an increase in short-term generation of solid waste during construction. All construction debris will be disposed of at the proper facilities for the debris type (i.e., construction waste). Waste generated by the chicken coop will be treated on-site and turned into manure that will be donated to other farmers and associated off-site farming activities. The applicant will cover the ground with agricultural lime to neutralize the acidity of the soil and any odors. Agricultural lime will also support the development of plants by adding nutrients and reducing the toxicity of the soils. The applicant will then cover the agricultural lime with sawdust or wood chips to create composted chicken manure for donation to off-site agricultural activities. These activities will be covered under a permit for disposal of chicken waste.
Wastewater / Sanitary Sewers	2	The purchase of land and the purchase and installation of a chicken coop is not expected to result in significant changes in wastewater or sanitary sewer generation.
		Sewage will not be generated from the project. No new wastewater or sanitary sewer connections are required for this project.
Water Supply	2	The project includes the purchase of land and the purchase and installation of a chicken coop.
		The proposed project activities are not expected to result in significant changes to water supply. Water from PRASA will be provided through an above-ground connection.
		The applicant should obtain authorization from PRASA or AAA prior to expanding the connections.
Public Safety - Police, Fire and Emergency Medical	2	The purchase of land and the purchase and installation of a chicken coop will occur on private land and will not affect public safety concerns such as police, fire, and emergency medical services.

Parks, Open Space and Recreation	2	The purchase of land and the purchase and installation of a chicken coop will occur on private land and will not result in any changes to access or use of parks, open space, and recreation areas.
Transportation and Accessibility	2	The purchase of land and the purchase and installation of a chicken coop will occur on private land and have no relation to transportation services. The proposed activities will not result in any changes in transportation and accessibility.

Environmental Assessment Factor	Impact Code	Impact Evaluation
NATURAL FEATURES		
Unique Natural Features, Water Resources	2	The project includes the purchase of land and the purchase and installation of a chicken coop. The project site is not located in proximity to unique natural features or water resources; therefore, construction activities will not affect quality or access to these resources.
Vegetation, Wildlife	2	The project area has already been previously disturbed for cattle grazing, and the purchase of land and installation of a chicken coop is not anticipated to result in any new impacts to trees, vegetation, wildlife or native plant communities. No tree clearing or pruning is anticipated prior to greenhouse construction.
Climate Change	2	The project includes the purchase of land and the purchase and installation of a chicken coop. The proposed ReGrow program project aims to increase resiliency in the agricultural industry to prepare for future climate related disasters, including drought. The Climate Mapping for Resilience and Adaptation Assessment tool (https://resilience.climate.gov/#assessment-tool) provides historical and future climate data for five common climate-related hazards (extreme heat, drought, wildfires, flooding, and coastal inundation). The data model for the census tract that includes application location (Census Tract 72125840600) does not indicate a significant increase in hazard risks from climate change for drought, wildfire, or flooding, when comparing historical data (1976-2005) to future

projections. The model projects a greater number of days where temperatures will exceed 90 degrees Fahrenheit after 2015, which is a systemic trend in the model across the Island.

The specific activities proposed for this economic development project are limited in scale and land impacts. The proposed land purchase and chicken coop is for individual farm use and will not result in a significant increase in electricity or water draw. The equipment that will be used during construction and operation will also be limited to occasional use at this specific land parcel, and therefore will not generate a significant amount of greenhouse gas.

Additional Studies Performed:

No additional studies were performed.

Field Inspection (Date and completed by):

Field inspection completed on August 28, 2023 – Delise Torres-Ortiz, SWCA Environmental Consultants.

List of Sources, Agencies and Persons Consulted [40 CFR 1508.9(b)]:

Department of Natural and Environmental Resources (DNER). 2023a. Puerto Rico State Wildlife Action Plan a Ten-Year Review. Accessed March 1, 2023. Available at: https://arcg.is/1DmOy1.

DNER. 2023b. Puerto Rico DNER Species Ranges – under construction. Accessed March 1, 2023. Available at: https://arcg.is/159aju0.

Federal Aviation Administration (FAA). 2022. National Plan for Integrated Airport Systems 2023-2027. Accessed January 31, 2023. Available at: <u>National Plan of Integrated Airport Systems</u> (NPIAS) 2023-2027, Appendix B: National and State Maps (faa.gov).

Federal Emergency Management Agency (FEMA). 2023. FEMA Flood Map Service Center - Map Panel 72000C1555J (effective date 11/18/2009). Accessed March 1, 2023. Available at: https://msc.fema.gov/portal/home.

Institute of Puerto Rican Culture (ICP). 2023. San Juan, Puerto Rico. Data collection conducted on October 18, 2024.

National Oceanic and Atmospheric Administration (NOAA) Office for Coastal Management. 2023. Puerto Rico Coastal Zone Boundary. Accessed March 1, 2023. Available at: Puerto Rico Coastal Vulnerability Viewer (arcgis.com).

State Historic Preservation Office (SHPO). 2023. San Juan, Puerto Rico. Data collection conducted on October 18, 2024.

U.S. Environmental Protection Agency (USEPA). 2022a. Envirofacts Mapper. Air pollution data (ICIS-AIR), Brownfields, Hazardous Waste (RCRAInfo), Superfund National Priorities List (NPL), Toxic Releases Inventory (TRI), and National Pollutants Discharge Elimination Systems (NPDES). Accessed November 1, 2022. Available

at: https://geopub.epa.gov/arcgis/rest/services/EMEF/efpoints/MapServer.

USEPA. 2022b. Sole Source Aquifer Map. Accessed March 1, 2023. Available at: https://epa.maps.arcgis.com/apps/webappviewer/index.html?id=9ebb047ba3ec41ad a1877155fe31356b.

USEPA. 2023a. Puerto Rico Nonattainment/Maintenance Status for Each County by Year for All Criteria Pollutants. USEPA Green Book. Accessed January 31, 2023. Available at: https://www3.epa.gov/airquality/greenbook/anayo_pr.html.

USEPA. 2023b. EJScreen: Environmental Justice Screening and Mapping Tool. Accessed September 15, 2023. Available at: https://www.epa.gov/ejscreen/download-ejscreen-data.

U.S. Fish and Wildlife Service (USFWS). 2019. Coastal Barrier Resources System. Accessed January 31, 2023. Available at: https://www.fws.gov/CBRA/Maps/Mapper.html.

USFWS. 2023a. Information for Planning and Consultation (IPaC). Accessed September 15, 2023. Available at: https://ipac.ecosphere.fws.gov/location/index.

USFWS. 2023b. Critical Habitat for Threatened & Endangered Species. Accessed March 1, 2023. Available at:

https://fws.maps.arcgis.com/home/webmap/viewer.html?webmap=9d8de5e265ad4fe 09893cf75b8dbfb77.

USFWS. 2023c. National Wetlands Inventory Surface Waters and Wetlands Mapper. Accessed September 15, 2023. Available at: https://fwsprimary.wim.usgs.gov/wetlands/apps/wetlands-mapper/.

U.S. Forest Service. 2022. National Wild and Scenic River Segments. Accessed January 31, 2023. Available at: https://www.rivers.gov/mapping-gis.php; Wild & Scenic Rivers | US Forest Service (usda.gov).

U.S. Geological Survey (USGS). 2022. Concentration of Landslides caused by Hurricane Maria, Puerto Rico. Accessed March 1, 2023. Available at: <u>U.S. Landslide Inventory (arcgis.com)</u>.

List of Permits Obtained:

None

Public Outreach [24 CFR 58.43]:

Puerto Rico Department of Agriculture has worked closely with the agricultural community. In compliance with the National Environmental Policy Act (NEPA) regulations for HUD, the public will be notified of the project through publication of the combined Finding of No Significant Impact (FONSI) – Notice of Intent to Request Release of Funds (NOI-RROF) notice with a 15-day public comment period.

Cumulative Impact Analysis [24 CFR 58.32]:

The construction of a new greenhouse for use as a chicken coop at the project site is not anticipated to have a negative impact on environmental resources. None of the environmental assessment factors nor the regulations reviewed in the above checklist resulted in negative environmental impacts. The water utility connections will be authorized by Prasa/AAA, and therefore will not result in a negative environmental impact. Overall, the project will have a net positive impact by helping a small business increase their capacity for agricultural production. No other planned or ongoing projects were identified in the project vicinity that could contribute to cumulative impacts of environmental resources.

Alternatives [24 CFR 58.40(e); 40 CFR 1508.9]

Within the boundaries of the property, other locations could be considered for the new greenhouses. However, other locations may require greater environmental impacts such as additional ground disturbance, grading for slopes that are not suitable for installation or additional tree clearing and would result in higher costs to the applicant.

Locating the actions outside of the 100-year floodplain – The applicant would relocate the proposed 6,400 sq. ft. greenhouse structure from the northern portion of the parcel to the southern portion of the parcel, which is located outside of the 100- and 500-year/FFRMS floodplain. The benefit of this alternative would be no impacts to the floodplain. However, this alternative prevents the applicant from having full use of property for agricultural purposes and limits the total area of the greenhouse structure. In addition, this alternative would place the proposed greenhouse structure adapted for housing chickens close to existing residential development, which may cause nuisance to surrounding properties.

No Action – Under the No Action Alternative, no floodplains would be impacted. The applicant would not receive federal funding to purchase an approximate 1.9-acre parcel (Parcel Number 333-009-247-09) and purchase and install three modular greenhouse structures adapted for the purpose of housing chickens. Consequently, the applicant may not be able to recover and continue agricultural production. Given the degree of need for greater agricultural capacity in Puerto Rico following Hurricanes Irma and María, the costs of foregoing the project would exceed the benefits.

No Action Alternative [24 CFR 58.40(e)]:

Under the No Action Alternative, the applicant would not receive federal funding to construct a new greenhouse for housing chickens. Consequently, the applicant may not be able to recover and continue agricultural production. Given the degree of need for greater agricultural capacity in Puerto Rico following Hurricanes Irma and María, the costs of foregoing the project would exceed the benefits.

Summary of Findings and Conclusions:

The proposed project would not result in any adverse impacts to the surrounding natural, historical, and water resources; generate significant air or noise pollution; or promote environmental or socioeconomic injustices. The proposed project is not located within a coastal zone or near a major water resource. There are no mitigation requirements for any of the laws and authorities assessed in this review.

Mitigation Measures and Conditions [40 CFR 1505.2(c)]

Summarize below all mitigation measures adopted by the Responsible Entity to reduce, avoid, or eliminate adverse environmental impacts and to avoid non-compliance or non-conformance with the above-listed authorities and factors. These measures/conditions must be incorporated into project contracts, development agreements, and other relevant documents. The staff responsible for implementing and monitoring mitigation measures should be clearly identified in the mitigation plan.

Law, Authority, or Factor	Mitigation Measure
	General Condition: The current project activities do not involve the removal of trees. If any tree clearing is to be proposed, the project will need to be re-evaluated for impacts to threatened and endangered species.
	If a Puerto Rican Boa (Boa) is found in the project activity site, work shall cease until the Boa moves off site on its own. If the Boa does not move off site, the construction manager shall contact the Puerto Rico DNER to relocate the Boa. The USFWS has developed the following conservation measures for the Boa:
	1. Inform all project personnel about the potential presence of the PR boa in areas where the proposed work will be conducted. A pre-construction meeting should be conducted to inform all project personnel about the need to avoid harming the species as well as penalties for harassing or harming PR boas. An

- educational poster or sign with photo or illustration of the species should be displayed at the project site.
- 2. Prior to any construction activity, including removal of vegetation and earth movements, the boundaries of the project and areas to be excluded and protected should be clearly marked in the project plan and in the field in order to avoid further habitat degradation into forested and conservation areas.
- 3. Once areas are clearly marked, and prior to the use of heavy machinery and any construction activity (including removal of vegetation and earth movement), a biologist or project personnel with experience on this species should survey the areas to be cleared to verify the presence of any PR boa within the work area.
- 4. If a PR boa is found within any of the working or construction areas, activities should stop at that area and information recorded (see #5). Do not capture the boa. If boas need to be moved out of harm's way, designated personnel shall immediately contact the Puerto Rico Department of Natural and Environmental Resources (PRDNER) Rangers for safe capture and relocation of the animal (PRDNER phone #s: (787) 724-5700, (787) 230-5550, (787) 771-1124). If immediate relocation is not an option, projectrelated activities at that area must stop until the boa moves out of harm's way on its own. Activities at other work sites, where no boas have been found after surveying the area, may continue.
- 5. For all boa sightings (dead or alive), record the time and date of the sighting and the specific location where it was found. PR boa data should also include a photo of the animal (dead or alive), site GPS coordinates, the time and date, and comments on how the animal was detected and its behavior. Last Revised: January 2024
- 6. If a PR boa is captured by PRDNER personnel, record the name of that person and information on where the PR boa will be taken. This information should be reported to the Service.
- 7. Measures should be taken to avoid and minimize PR boa casualties by heavy machinery or motor vehicles being used on site. Any heavy machinery left on site (staging) or near potential PR boa habitat

(within 50 meters of potential boa habitat), needs to be thoroughly inspected each morning before work starts to ensure that no boas have sheltered within engine compartments or other areas of the equipment. If PR boas are found within vehicles or equipment, do not capture the animal, and let it move on its own or call PRDNER Rangers for safe capture and relocation of the animal (see #4). If not possible, the animal should be left alone until it leaves the vehicle on its own.

- 8. PR boas may seek shelter in debris piles. Measures should be taken to avoid and minimize boa casualties associated with sheltering in debris piles as a result of project activities. Debris piles should be placed far away from forested areas. Prior to moving, disposing or shredding, debris piles should be carefully inspected for the presence of boas. If debris piles will be left on site, we recommend they be placed in areas that will not be disturbed in the future.
- 9. If a dead PR boa is found, immediately cease all work in that area and record the information accordingly (see #5). If the PR boa was accidentally killed as part of the project actions, please include information on what conservation measures had been implemented and what actions will be taken to avoid further killings. A dead boa report should be sent by email (see contacts below) to the Service within 48 hours of the event.
- 10. Projects must comply with all state laws and regulations. Please contact the PRDNER for further guidance.

Historic Preservation

National Historic Preservation Act of 1966, particularly sections 106 and 110: 36 CFR Part 800

General Condition:

If historic properties are discovered, unanticipated effects on historic properties are found, or cultural materials are encountered, work should cease in the immediate area; work can continue where no historic properties or cultural materials are present. Please contact PRDOH to consult on further actions that may be necessary to protect historic properties or cultural materials.

Conformance with Plans / Compatible Land Use and Zoning / Scale and Urban Design

Any necessary permits should be obtained by the applicant and/or contractor from the appropriate department prior to construction activities.

Soil Suitability/ Slope/ Erosion/ Drainage/ Storm Water Runoff	Soil suitability will be assessed prior to construction. Contractors will be required to use best management practices during construction if erosion impacts will occur. Department of Natural and Environmental Resources (DNER) authorization may be required for any extraction, removal, excavation, and dredging of the components of the earth's crust.
Vegetation, Wildlife	Department of Natural and Environmental Resources (DNER) authorization may be required for pruning. The landowner and/or the contractor will contact the Permit Management Office to determine permits and authorizations required prior to construction.
Hazards and Nuisances including Site Safety and Noise	Contractors will be required to provide health and safety plans and monitoring during construction. Contractors will be required to comply with the applicable local noise ordinances. Noise impacts will be mitigated by restricting construction activities to daylight hours.
Solid Waste Disposal / Recycling	All construction debris will be disposed of at the proper facilities for the debris type (i.e. construction waste).
	Waste generated by the chicken coop will be treated on-site and turned into manure that will be donated to other farmers and associated off-site farming activities. The applicant will cover the ground with agricultural lime to neutralize the acidity of the soil and any odors. Agricultural lime will also support the development of plants by adding nutrients and reducing the toxicity of the soils. The applicant will then cover the agricultural lime with sawdust or wood chips to create composted chicken manure for donation to off-site agricultural activities.
	The applicant will be required to acquire a permit for the disposal of chicken waste.
Floodplain Management	The project will minimize potential impacts by requiring applicant contractors to implement appropriate best management practices ([BMPs] including proper site management, implementation and maintenance of erosion and sedimentation control measures, and soil stabilization) during construction activities.

Water Supply	The applicant is required to obtain authorization or
	permits from Prasa and/or AAA prior to expanding
	water connections.

Determination:
Finding of No Significant Impact [24 CFR 58.40(g)(1); 40 CFR 1508.27] The project will not result in a significant impact on the quality of the human environment.
Finding of Significant Impact [24 CFR 58.40(g)(2); 40 CFR 1508.27] The project may significantly affect the quality of the human environment.
Preparer Signature:
Name/Title/Organization: <u>Allyson Rezac, Deputy Program Manager, SWCA</u>
Environmental Consultants
Certifying Officer Signature: A. L. Lu Lu Date: 11/4/2024
Name/Title: Pedro A. de León Rodríguez, MSEM/Permits and Environmental Compliance Specialist

This original, signed document and related supporting material must be retained on file by the Responsible Entity in an Environmental Review Record (ERR) for the activity/project (ref: 24 CFR Part 58.38) and in accordance with recordkeeping requirements for the HUD program(s).

Appendix A Project Overview Figures

Figure 1 Site Location Map

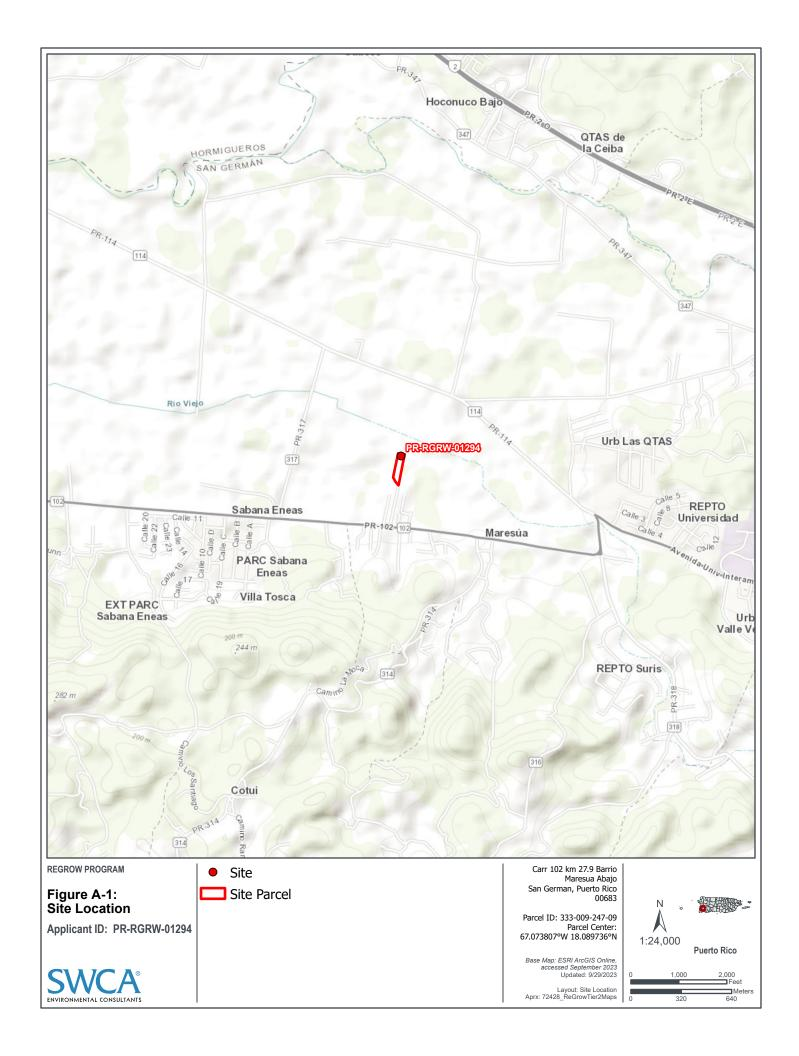


Figure 2 Site Vicinity Map



Figure A-2: Site Vicinity

Applicant ID: PR-RGRW-01294



Site Parcel Project Footprint (Option) Carr 102 km 27.9 Barrio Maresua Abajo San German, Puerto Rico 00683

Parcel ID: 333-009-247-09 Parcel Center: 67.073932°W 18.088965°N

Base Map: ESRI ArcGIS Online, accessed September 2023 Updated: 9/29/2023

Layout: Site Vicinity Aprx: 72428_ReGrowTier2Maps




Figure 3 USGS Landslide Map

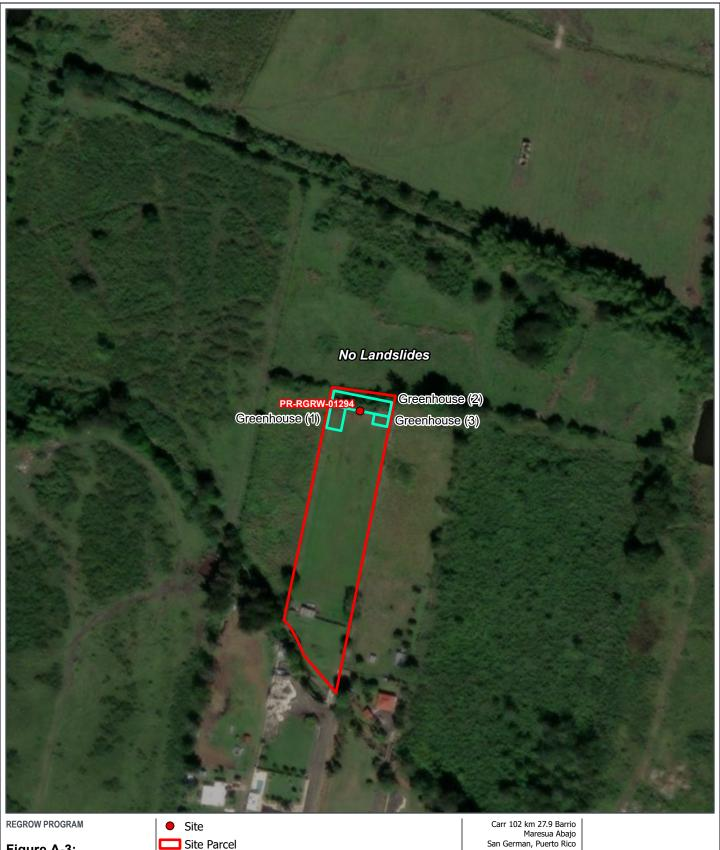


Figure A-3: USGS Landslide Map

Applicant ID: PR-RGRW-01294




Site
 Site Parcel
 Project Footprint (Option)
 Potential Area of Disturbance
 Greater than 25 Landslides per sq km
 Less than 25 Landslides per sq km
 No Landslides

Not Examined

Carr 102 km 27.9 Barrio Maresua Abajo San German, Puerto Rico 00683 Parcel ID: 333-009-247-09 Parcel Center: 67.073807°W 18.089736°N

Data Source: https://arcgis.cuahsi.org/ arcgis/rest/services/MariaRAPID/ Hurricane_Maria_Landslides/ MapServer Base Map: ESRI ArcGIS Online, accessed September 2023 Updated: 9/29/2023 Layout: Landslide



Appendix B Attachments and Supporting Documentation

Attachment 1 Airport Hazards Partner Worksheet and Airport Hazards Map



U.S. DEPARTMENT OF HOUSING AND URBAN DEVELOPMENT WASHINGTON, DC 20410-1000

This Worksheet was designed to be used by those "Partners" (including Public Housing Authorities, consultants, contractors, and nonprofits) who assist Responsible Entities and HUD in preparing environmental reviews, but legally ca

Α

	responsibilities for these reviews themselves. Responsible Entities and HUD should use the RE/HUD Vorksheet.			
rport Ha	zards (CEST and EA) – PARTNER			
:ps://www	hudexchange.info/environmental-review/airport-hazards			
1. To ensure compatible land use development, you must determine your site's proximity to ci military airports. Is your project within 15,000 feet of a military airport or 2,500 feet of a airport?				
⊠No →	If the RE/HUD agrees with this recommendation, the review is in compliance with this section. Continue to the Worksheet Summary below. Provide a map showing that the site is not within the applicable distances to a military or civilian airport.			
□Yes →	Continue to Question 2.			
Is your project located within a Runway Potential Zone/Clear Zone (RPZ/CZ) or Accident Potential Zone (APZ)?				
	ject is in an APZ → Continue to Question 3. ject is an RPZ/CZ → Project cannot proceed at this location.			
□No, proj	ect is not within an APZ or RPZ/CZ			
Coi	he RE/HUD agrees with this recommendation, the review is in compliance with this section. In tinue to the Worksheet Summary below. Continue to the Worksheet Summary below. Ovide a map showing that the site is not within either zone.			
□Yes, pro → If ti	ject in conformance with DOD guidelines for APZ? ject is consistent with DOD guidelines without further action. the RE/HUD agrees with this recommendation, the review is in compliance with this section. Intinue to the Worksheet Summary below. Provide any documentation supporting this termination.			
	In take full sion of the V rport Hair port Hair port Hair port Hair port Hair port? □ Yes → Is your proper cone (APZ □ Yes, proper			

3.

□No, the project cannot be brought into conformance with DOD guidelines and has not been approved. \rightarrow Project cannot proceed at this location.

If mitigation measures have been or will be taken, explain in detail the proposed measures that must be implemented to mitigate for the impact or effect, including the timeline for implementation.

Click here to enter text.

→ Work with the RE/HUD to develop mitigation measures. Continue to the Worksheet Summary below. Provide any documentation supporting this determination.

Worksheet Summary

Provide a full description of your determination and a synopsis of the information that it was based on, such as:

- Map panel numbers and dates
- Names of all consulted parties and relevant consultation dates
- Names of plans or reports and relevant page numbers
- Any additional requirements specific to your program or region

Include all documentation supporting your findings in your submission to HUD.

The project site is not within 2,500ft of a civil primary or commercial service airport or within 15,000 ft of a military airport. The nearest civil primary or commercial service airport, Eugenio Maria de Hostos, is located 65,171 ft(12 miles [mi]) from the project site. The nearest military airport, Luis Munoz Marin International Airport, is located 388,226 ft (74 mi) from the project site. No further evaluation is required. The project is in compliance with airport hazards requirements.



Figure B 1-1: Airport Hazards Map

Applicant ID: PR-RGRW-01294



Airport Runway

Accident Potential Zones (APZ)

Runway Protection Zones (RPZ) **」**2,500-FT Civil Airport Buffer

15,000-FT Military Airport Buffer

Maresua Abajo San German, Puerto Rico 00683 Parcel ID: 333-009-247-09

Parcel Center: 66.578955°W 18.264861°N

Data Source: https://geodata.bts.gov/ Base Map: ESRI ArcGIS Online, accessed September 2023

Updated: 9/29/2023 Layout: Airport Hazards Aprx: 72428_ReGrowTier2Maps



0	37,320	74,640
		Feet Meters
0	10,000	20,000

Attachment 2 Coastal Barrier Resources Act Partner Worksheet and Coastal Barrier Resources Map



U.S. DEPARTMENT OF HOUSING AND URBAN DEVELOPMENT

WASHINGTON, DC 20410-1000

This Worksheet was designed to be used by those "Partners" (including Public Housing Authorities, consultants, contractors, and nonprofits) who assist Responsible Entities and HUD in preparing environmental reviews, but legally cannot take full responsibilities for these reviews themselves. Responsible Entities and HUD should use the RE/HUD version of the Worksheet.

Coastal Barrier Resources (CEST and EA) - PARTNER

https://www.hudexchange.info/environmental-review/coastal-barrier-resources

Projects located in the following states must complete this form.

Alabama	Georgia	Massachusetts	New Jersey	Puerto Rico	Virgin Islands
Connecticut	Louisiana	Michigan	New York	Rhode Island	Virginia
Delaware	Maine	Minnesota	North Carolina	South Carolina	Wisconsin
Florida	Maryland	Mississippi	Ohio	Texas	

1. Is the project located in a CBRS Unit?

If the RE/HUD agrees with this recommendation, the review is in compliance with this section. Continue to the Worksheet Summary below. Provide a map showing that the site is not within a CBRS Unit.

 \square Yes \rightarrow Continue to 2.

<u>Federal assistance for most activities may not be used at this location. You must either choose an alternate site or cancel the project.</u> In very rare cases, federal monies can be spent within CBRS units for certain exempted activities (e.g., a nature trail), after consultation with the Fish and Wildlife Service (FWS) (see <u>16 USC 3505</u> for exceptions to limitations on expenditures).

2. Indicate your recommended course of action for the RE/HUD

☐ Consultation with the F	WS
☐ Cancel the project	

Worksheet Summary

Provide a full description of your determination and a synopsis of the information that it was based on, such as:

- Map panel numbers and dates
- Names of all consulted parties and relevant consultation dates
- Names of plans or reports and relevant page numbers
- Any additional requirements specific to your program or region

Include all documentation supporting your findings in your submission to HUD.

The project site is not located in a Coastal Barrier Resource Systems Unit (CBRS) or Otherwise Protected Area (OPA). There are no CBRS units in San Germán Municipio. The closest CBRS unit, Punta Carenero, is



U.S. DEPARTMENT OF HOUSING AND URBAN DEVELOPMENT

WASHINGTON, DC 20410-1000

This Worksheet was designed to be used by those "Partners" (including Public Housing Authorities, consultants, contractors, and nonprofits) who assist Responsible Entities and HUD in preparing environmental reviews, but legally cannot take full responsibilities for these reviews themselves. Responsible Entities and HUD should use the RE/HUD version of the Worksheet.

located 37,469 ft (7 mi) from the project site. No further evaluation is required. The project is in compliance with the Coastal Barrier Resources Act.



Figure B 2-1: Coastal **Barrier Resources Map**


Applicant ID: PR-RGRW-01294



System Unit

Carr 102 km 27.9 Barrio Maresua Abajo San German, Puerto Rico 00683 Parcel ID: 333-009-247-09 Parcel Center: 67.127055°W 18.08147°N

Data Source: https://cbrsgis.wim. usgs.gov/arcgis/rest/services/Coastal BarrierResourcesSystem/MapServer Base Map: ESRI ArcGIS Online, accessed September 2023 Updated: 9/29/2023 Layout: Coastal Barrier Resources System



Attachment 3 Flood Insurance Partner Worksheet and Flood Insurance Rate Map



U.S. DEPARTMENT OF HOUSING AND URBAN DEVELOPMENT WASHINGTON, DC 20410-1000

This Worksheet was designed to be used by those "Partners" (including Public Housing Authorities, consultants, contractors, and nonprofits) who assist Responsible Entities and HUD in preparing environmental reviews, but legally cannot take full responsibilities for these reviews themselves. Responsible Entities and HUD should use the RE/HUD version of the Worksheet.

Flood Insurance (CEST and EA) – PARTNER

https://www.hudexchange.info/environmental-review/flood-insurance

1.	Does this project involve mortgage insurance, refinance, acquisition, repairs, rehabilitation, or construction of a structure, mobile home, or insurable personal property? □No. This project does not require flood insurance or is excepted from flood insurance. → Continue to the Worksheet Summary.
	\boxtimes Yes \rightarrow Continue to Question 2.
2.	Provide a FEMA/FIRM map showing the site. The Federal Emergency Management Agency (FEMA) designates floodplains. The FEMA Map Service Center provides this information in the form of FEMA Flood Insurance Rate Maps (FIRMs).
	Is the structure, part of the structure, or insurable property located in a FEMA-designated Special Flood Hazard Area?
	\square No \rightarrow Continue to the Worksheet Summary.
	\boxtimes Yes \Rightarrow Continue to Question 3.
3.	Is the community participating in the National Flood Insurance Program <i>or</i> has less than one year passed since FEMA notification of Special Flood Hazards?
	 Yes, the community is participating in the National Flood Insurance Program. Flood insurance is required. Provide a copy of the flood insurance policy declaration or a paid receipt for the current annual flood insurance premium and a copy of the application for flood insurance. → Continue to the Worksheet Summary.
	 Yes, less than one year has passed since FEMA notification of Special Flood Hazards. If less than one year has passed since notification of Special Flood Hazards, no flood Insurance is required. → Continue to the Worksheet Summary.
	☐ No. The community is not participating, or its participation has been suspended.

Federal assistance may not be used at this location. Cancel the project at this location.

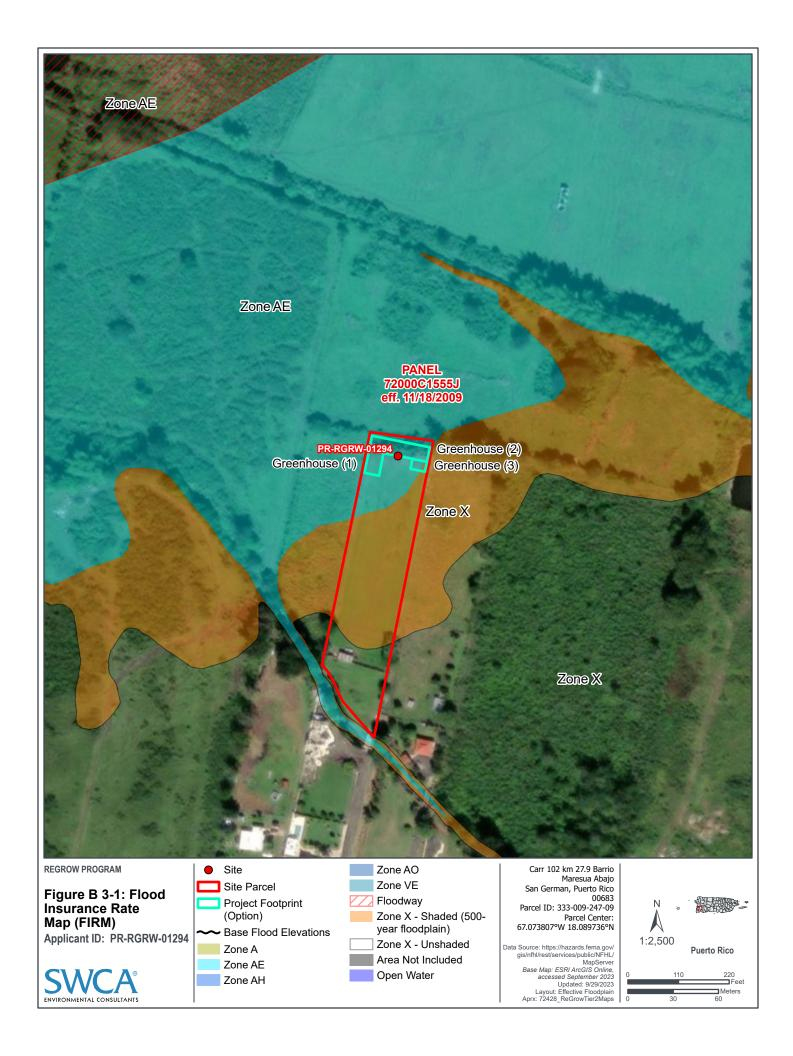
Worksheet Summary

Provide a full description of your determination and a synopsis of the information that it was based on, such as:

- Map panel numbers and dates
- Names of all consulted parties and relevant consultation dates
- Names of plans or reports and relevant page numbers
- Any additional requirements specific to your program or region

Include all documentation supporting your findings in your submission to HUD.

A review of the FEMA Flood Insurance Rate Map (FIRM), Community Panel 72000C1555J (effective date 11/18/2009), shows the northwestern portion of the project site and greenhouse structure is in Flood Zone AE, which is a Special Flood Hazard Area (SFHA). The remaining portion of the project site and structure is in Flood Zone X, which is not a SFHA. Flood insurance is not required due to the proposed activity not involving a habitation building and FEMA does not provide coverage under the National Flood Insurance Program. No further evaluation is required. The project is in compliance with the Flood Disaster Protection Act and National Flood Insurance Reform Act.



Attachment 4

Air Quality Partner Worksheet, List of Non-Attainment/Maintenance Status Counties in Puerto Rico, and Clean Air Map



U.S. DEPARTMENT OF HOUSING AND URBAN DEVELOPMENT

WASHINGTON, DC 20410-1000

This Worksheet was designed to be used by those "Partners" (including Public Housing Authorities, consultants, contractors, and nonprofits) who assist Responsible Entities and HUD in preparing environmental reviews, but legally cannot take full responsibilities for these reviews themselves. Responsible Entities and HUD should use the RE/HUD version of the Worksheet.

Air Quality (CEST and EA) - PARTNER

https://www.hudexchange.info/environmental-review/air-quality

1.	Does your project include new construction or conversion of land use facilitating the development of public, commercial, or industrial facilities OR five or more dwelling units?
	\square Yes \rightarrow Continue to Question 2.
	$oxtimes$ No $oldsymbol{ ightarrow}$ If the RE/HUD agrees with this recommendation, the review is in compliance with this section. Provide any documents used to make your determination.
2.	Is your project's air quality management district or county in non-attainment or maintenance status for any criteria pollutants?
	Follow the link below to determine compliance status of project county or air quality management district:
	http://www.epa.gov/oaqps001/greenbk/
	☐ No, project's county or air quality management district is in attainment status for all criteria pollutants
	→ If the RE/HUD agrees with this recommendation, the review is in compliance with this section. Continue to the Worksheet Summary below. Provide any documents used to make your determination.
	☐ Yes, project's management district or county is in non-attainment or maintenance status for one or more criteria pollutants. → Continue to Question 3.
3.	Determine the <u>estimated emissions levels of your project for each of those criteria pollutants</u> that are in non-attainment or maintenance status on your project area. Will your project exceed any of the <i>de minimis or threshold</i> emissions levels of non-attainment and maintenance level pollutants or exceed the screening levels established by the state or air quality management district?
	☐ No, the project will not exceed <i>de minimis</i> or threshold emissions levels or screening
	levels → If the RE/HUD agrees with this recommendation, the review is in compliance with this
	section. Explain how you determined that the project would not exceed de minimis or threshold emissions.

☐ Yes, the project exceeds <i>de minimis</i> emissions levels or screeni
--

- → Continue to Question 4. Explain how you determined that the project would not exceed de minimis or threshold emissions in the Worksheet Summary.
- 4. For the project to be brought into compliance with this section, all adverse impacts must be mitigated. Explain in detail the exact measures that must be implemented to mitigate for the impact or effect, including the timeline for implementation.

Click here to enter text.

Worksheet Summary

Provide a full description of your determination and a synopsis of the information that it was based on, such as:

- Map panel numbers and dates
- Names of all consulted parties and relevant consultation dates
- Names of plans or reports and relevant page numbers
- Any additional requirements specific to your program or region

Include all documentation supporting your findings in your submission to HUD.

The project site is in San Germán Municipio, which is within a U.S. Environmental Protection Agency (USEPA) designated attainment area. Municipios in Nonattainment or Maintenance areas include Arecibo, Bayamon, Catano, Guaynabo, Salinas, San Juan and Toa Baja. The project includes the purchase and installation of a greenhouse for use as a chicken coop. The project is not anticipated to have a negative impact on air quality. Emissions associated with the proposed actions are temporary and limited to the use of small construction equipment and will be well below the Federal General Conformity Rule de minimis thresholds. No further evaluation is required. The project is in compliance with the Clean Air Act.



You are here: EPA Home > Green Book > National Area and County-Level Multi-Pollutant Information > Puerto Rico Nonattainment/Maintenance Status for Each County by Year for All Criteria Pollutants

Puerto Rico Nonattainment/Maintenance Status for Each County by Year for All Criteria Pollutants

Data is current as of January 31, 2024

Listed by County, NAAQS, Area. The 8-hour Ozone (1997) standard was revoked on April 6, 2015 and the 1-hour Ozone (1979) standard was revoked on June 15, 2005.

* The 1997 Primary Annual PM-2.5 NAAQS (level of 15 µg/m³) is revoked in attainment and maintenance areas for that NAAQS. For additional information see the PM-2.5 NAAQS SIP Requirements Final Rule, effective October 24, 2016. (81 FR 58009)

~	GO
	~

Important Not	es		D	ownload Nationa	al Dataset: dbf	xls	Data diction	nary (PDF)
County	NAAQS	Area Name	Nonattainment in Year	Redesignation to Maintenance	Classification	Whole or/ Part County	Population (2010)	State/ County FIPS Codes
PUERTO RI	CO							
Arecibo Municipio	/	Arecibo, PR	11 12 13 14 15 16 17 18 192021222324	//		Part	32,185	72/013
Bayamon Municipio	Sulfur Dioxide (2010)	San Juan, PR	18192021222324	//		Part	22,921	72/021
Catano Municipio	Sulfur Dioxide (2010)	San Juan, PR	18192021222324	//		Whole	28,140	72/033
Guaynabo Municipio	PM-10 (1987)	Mun. of Guaynabo, PR	929394959697989900010203040506070809	02/11/2010	Moderate	Part	90,470	72/061
Guaynabo Municipio	Sulfur Dioxide (2010)		18192021222324	//		Part	23,802	72/061
Salinas Municipio	Sulfur Dioxide (2010)	Salinas PR	18192021222324	//		Part	23,401	72/123
San Juan Municipio	Sulfur Dioxide (2010)	San Juan, PR	18192021222324	//		Part	147,963	72/127
Toa Baja Municipio	Sulfur Dioxide (2010)	San Juan, PR	18192021222324	//		Part	52,441	72/137

Important Notes

Discover. Connect. Ask.

Follow.

2024-01-31

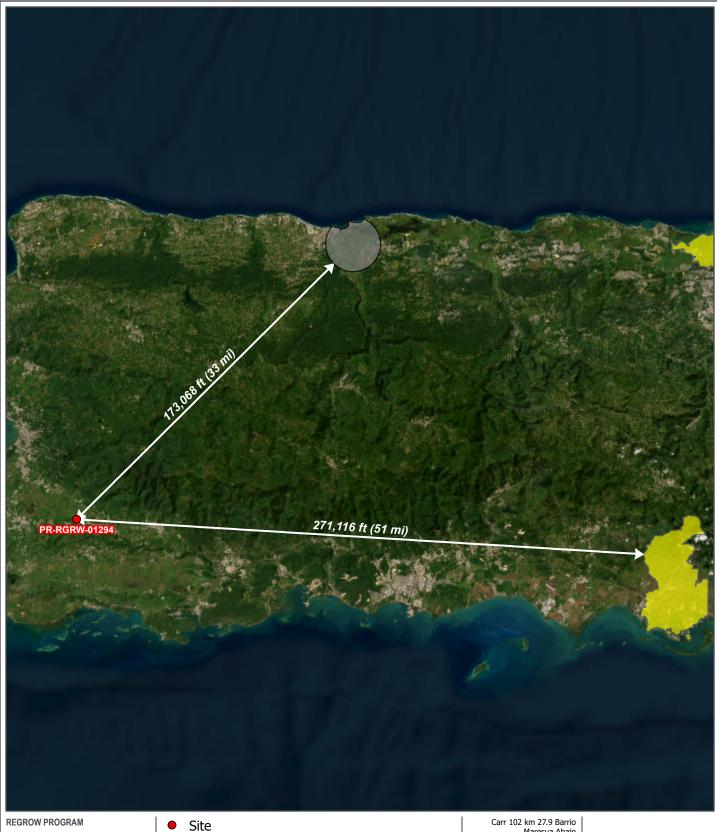


Figure B 4-1: Clean Air Map

Applicant ID: PR-RGRW-01294

8-Hour Ozone (2015 Standard)*

Lead (2008 Standard)

PM-2.5 (2012 Standard)*

Sulfur Dioxide (2010 Standard)

*No Data in Puerto Rico

Maresua Abajo San German, Puerto Rico 00683 Parcel ID: 333-009-247-09

Parcel Center: 66.684419°W 18.235539°N

Data Source: https://geopub.epa.gov/ arcgis/rest/services/NEPAssist/ NEPAVELayersPublic. fgdb/MapServer Base Map: ESRI ArcGlS Online, accessed September 2023 Updated: 9/29/2023 Layout: Clean Air Aprx: 72428_ReGrowTier2Maps





Puerto Rico

Meters 14,000

Attachment 5 Coastal Zone Management Partner Worksheet and Coastal Zone Map



U.S. DEPARTMENT OF HOUSING AND URBAN DEVELOPMENT

WASHINGTON, DC 20410-1000

This Worksheet was designed to be used by those "Partners" (including Public Housing Authorities, consultants, contractors, and nonprofits) who assist Responsible Entities and HUD in preparing environmental reviews, but legally cannot take full responsibilities for these reviews themselves. Responsible Entities and HUD should use the RE/HUD version of the Worksheet.

Coastal Zone Management Act (CEST and EA) – PARTNER

https://www.onecpd.info/environmental-review/coastal-zone-management

Projects located in the following states must complete this form.

Alabama	Florida	Louisiana	Mississippi	Ohio	Texas
Alaska	Georgia	Maine	New Hampshire	Oregon	Virgin Islands
American	Guam	Maryland	New Jersey	Pennsylvania	Virginia
Samona					
California	Hawaii	Massachusetts	New York	Puerto Rico	Washington
Connecticut	Illinois	Michigan	North Carolina	Rhode Island	Wisconsin
Delaware	Indiana	Minnesota	Northern	South Carolina	
			Mariana Islands		

- 1. Is the project located in, or does it affect, a Coastal Zone as defined in your state Coastal Management Plan?
 - \square Yes \rightarrow Continue to Question 2.

 \square Yes \rightarrow

- \boxtimes No \rightarrow If the RE/HUD agrees with this recommendation, the review is in compliance with this section. Continue to the Worksheet Summary below. Provide a map showing that the site is not within a Coastal Zone.
- 2. Does this project include activities that are subject to state review?
 - Continue to Question 3. \square No \rightarrow If the RE/HUD agrees with this recommendation, the review is in compliance with this section. Continue to the Worksheet Summary below. Provide documentation used to make your determination.
- 3. Has this project been determined to be consistent with the State Coastal Management Program? □Yes, with mitigation. → The RE/HUD must work with the State Coastal Management

Program to develop mitigation measures to mitigate the impact or effect of the project.

\square Yes, without mitigation. \rightarrow If the RE/HUD agrees with this recommendation, the review is
in compliance with this section. Continue to the Worksheet Summary below. Provide documentation
used to make your determination.

 \square No \rightarrow Project cannot proceed at this location.

Worksheet Summary

Provide a full description of your determination and a synopsis of the information that it was based on, such as:

- Map panel numbers and dates
- Names of all consulted parties and relevant consultation dates
- Names of plans or reports and relevant page numbers
- Any additional requirements specific to your program or region

Include all documentation supporting your findings in your submission to HUD.

The project site is not located within the Puerto Rico Coastal Management Zone. The closest coastal zone area is located 26,877 ft (5 mi) from the project site. No further evaluation is required. The project is in compliance with the Coastal Zone Management Act.

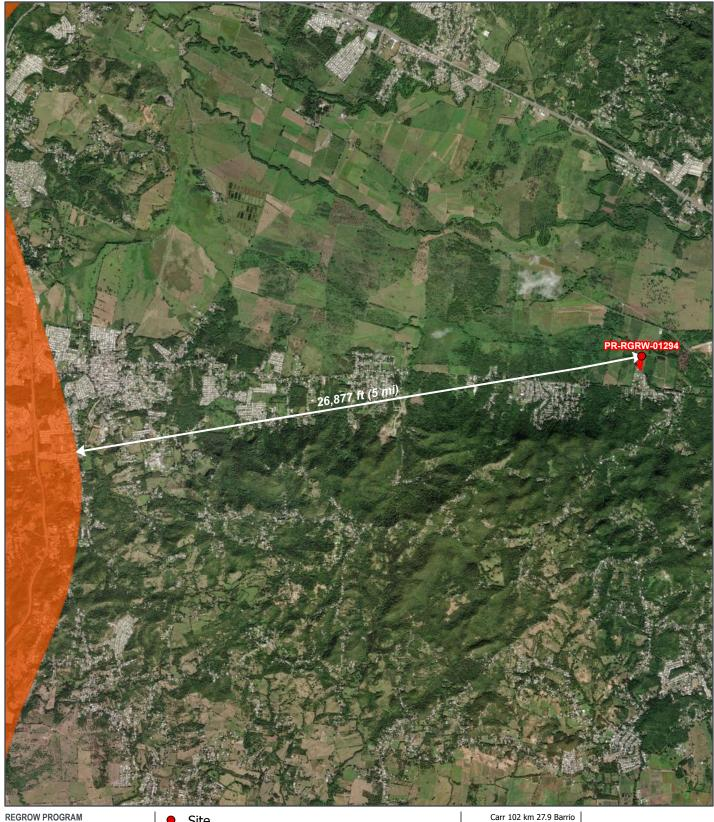


Figure B 5-1: Coastal Zone Management

Applicant ID: PR-RGRW-01294




Site

Coastal Management Zone

Carr 102 km 27.9 Barrio Maresua Abajo San German, Puerto Rico 00683 Parcel ID: 333-009-247-09 Parcel Center: 67.111933°W 18.083418°N

Data Source: https://coast.noaa.gov/ arcgis/rest/services/Hosted/ Coastal/ZoneManagementAct/ Base Map: ESRI ArcGIS Online, accessed September 2023 Updated: 9/29/2023 Layout: Coastal Zone Management Aprx: 72428_ReGrowTier



Attachment 6

Contamination and Toxics Substances Partner Worksheet, Site Inspection Report, and Toxics and Contamination Map



U.S. DEPARTMENT OF HOUSING AND URBAN DEVELOPMENT

WASHINGTON, DC 20410-1000

This Worksheet was designed to be used by those "Partners" (including Public Housing Authorities, consultants, contractors, and nonprofits) who assist Responsible Entities and HUD in preparing environmental reviews, but legally cannot take full responsibilities for these reviews themselves. Responsible Entities and HUD should use the RE/HUD version of the Worksheet.

Contamination and Toxic Substances (Multifamily and Non-Residential Properties) – PARTNER

https://www.hudexchange.info/programs/environmental-review/site-contamination

1.	How was site contamination evaluated? 1 Select all that apply.
	☐ ASTM Phase I ESA
	☐ ASTM Phase II ESA
	☐ Remediation or clean-up plan
	☐ ASTM Vapor Encroachment Screening
	☑ None of the above
	→ Provide documentation and reports and include an explanation of how site contamination was evaluated in the Worksheet Summary.
	Continue to Question 2.
2.	Were any on-site or nearby toxic, hazardous, or radioactive substances found that could affect
	the health and safety of project occupants or conflict with the intended use of the property?
	(Were any recognized environmental conditions or RECs identified in a Phase I ESA and
	confirmed in a Phase II ESA?)
	\bowtie No \rightarrow Explain below.
	The project site was evaluated for potential contamination by conducting a field site inspection on August 8, 2023 to identify any onsite hazards including, but not limited to, soil staining, above ground storage tanks, signs of underground storage tanks, odors, hazardous debris etc. The site inspection did not identify any onsite hazards. → If the RE/HUD agrees with this recommendation, the review is in compliance with
	this section. Continue to the Worksheet Summary below.
	\square Yes $ o$ Describe the findings, including any recognized environmental conditions
	(RECs), in Worksheet Summary below. Continue to Question 3.

¹ HUD regulations at 24 CFR § 58.5(i)(2)(ii) require that the environmental review for multifamily housing with five or more dwelling units or non-residential property include the evaluation of previous uses of the site or other evidence of contamination on or near the site. For acquisition and new construction of multifamily and nonresidential properties HUD strongly advises the review include an ASTM Phase I Environmental Site Assessment (ESA) to meet real estate transaction standards of due diligence and to help ensure compliance with HUD's toxic policy at 24 CFR §58.5(i) and 24 CFR §50.3(i). Also note that some HUD programs require an ASTM Phase I ESA.

J .	can adverse environmental impacts be intigated:			
	☐ Adverse environmental impacts cannot feasibly be mitigated → <u>HUD assistance may not be</u> used for the project at this site. Project cannot proceed at this location.			
	 Yes, adverse environmental impacts can be eliminated through mitigation. → Provide all mitigation requirements² and documents. Continue to Question 4. 			
4.	Describe how compliance was achieved. Include any of the following that apply: State Voluntary Clean-up Program, a No Further Action letter, use of engineering controls ³ , or use of institutional controls ⁴ .			
	Click here to enter text. If a remediation plan or clean-up program was necessary, which standard does it follow?			
	☐ Complete removal			
	☐ Risk-based corrective action (RBCA)			
	→ Continue to the Worksheet Summary.			

Worksheet Summary

Provide a full description of your determination and a synopsis of the information that it was based on, such as:

- Map panel numbers and dates
- Names of all consulted parties and relevant consultation dates
- Names of plans or reports and relevant page numbers

3 Can adverse environmental impacts he mitigated?

• Any additional requirements specific to your program or region

The project site was evaluated for potential contamination by conducting a field site inspection on August 22, 2023 to identify any onsite hazards including, but not limited to, soil staining, above ground storage tanks, signs of underground storage tanks, odors, hazardous debris etc.

The site inspection did not identify any onsite hazards, stained soil or vegetation and the project is in compliance with contamination and toxic substances requirements.

HUD issued a notice effective April 11, 2024 for compliance in the consideration of radon for all projects receiving HUD funding. This applies to any structure associated with a HUD funded project where the intention is for the structure to be occupied for four or more hours a day. This project includes the purchase of land and the purchase and installation of a chicken coop whose primary purpose is to

² Mitigation requirements include all clean-up actions required by applicable federal, state, tribal, or local law. Additionally, provide, as applicable, the long-term operations and maintenance plan, Remedial Action Work Plan, and other equivalent documents.

³ Engineering controls are any physical mechanism used to contain or stabilize contamination or ensure the effectiveness of a remedial action. Engineering controls may include, without limitation, caps, covers, dikes, trenches, leachate collection systems, signs, fences, physical access controls, ground water monitoring systems and ground water containment systems including, without limitation, slurry walls and ground water pumping systems.

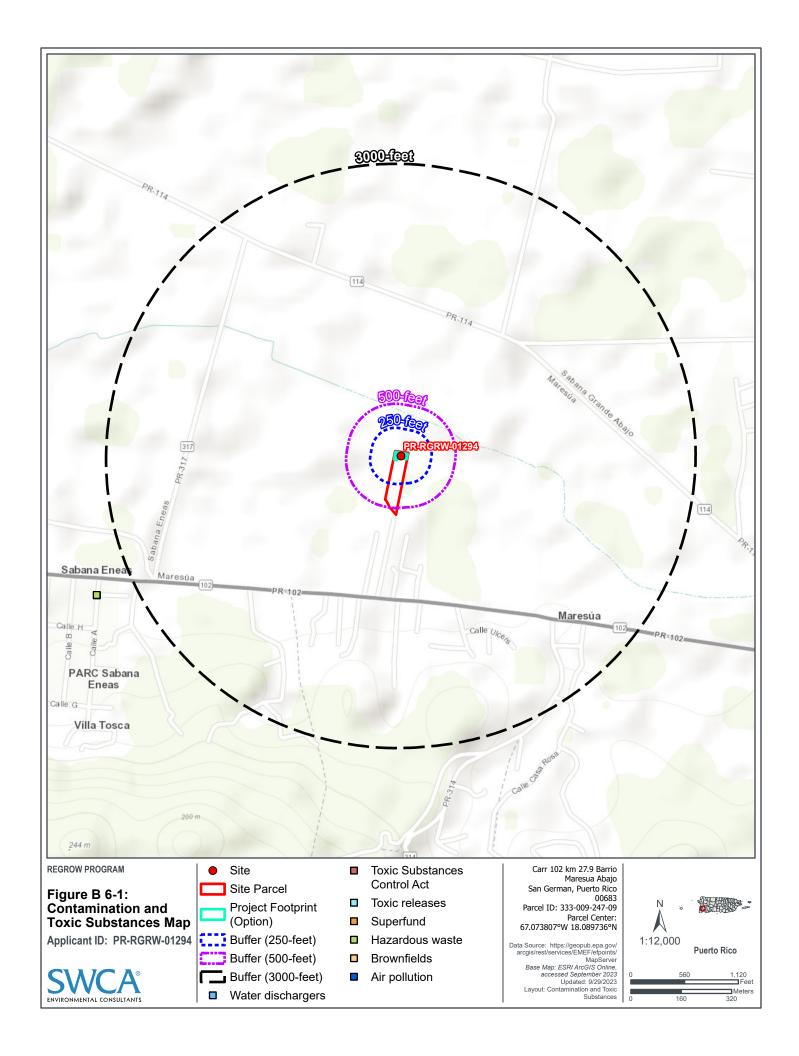
⁴ Institutional controls are mechanisms used to limit human activities at or near a contaminated site, or to ensure the effectiveness of the remedial action over time, when contaminants remain at a site at levels above the applicable remediation standard which would allow for unrestricted use of the property. Institutional controls may include structure, land, and natural resource use restrictions, well restriction areas, classification exception areas, deed notices, and declarations of environmental restrictions.

provide space for agricultural use; therefore, it falls under the exemptions listed in "Considering radon in the environmental review" of the CPD memo.

In addition, a desktop review of USEPA databases, NEPAssist, and other sources was conducted to determine if the project site was located near dump sites, junk yards, landfills, hazardous waste sites, or industrial sites, including USEPA National Priorities List Sites (Superfund sites), CERCLA or state-equivalent sites, RCRA Corrective Action sites with release(s) or suspected release(s) requiring clean-up action and/or further investigation. The parcel has been used for agricultural purposes and there has been no change in land use in the last 20 years. The project is located in a rural area of San Germán Municipio and will continue to be used for agricultural purpose.

The desktop review did not find any of the above-listed toxic, hazardous or radioactive substances in or within 3,000 feet of the project area. The project is in compliance with contamination and toxic substances requirements.

The project includes the purchase of land and the purchase and installation of a chicken coop. Waste generated by the chicken coop will be treated on-site and turned into manure that will be donated to other farmers and associated off-site farming activities. The applicant will cover the ground with agricultural lime to neutralize the acidity of the soil and any odors. Agricultural lime will also support the development of plants by adding nutrients and reducing the toxicity of the soils. The applicant will then cover the agricultural lime with sawdust or wood chips to create composted chicken manure for donation to off-site agricultural activities. These activities will be covered under a permit for disposal of chicken waste.



Attachment 7

Endangered Species Act Partner
Worksheet, Threatened and Endangered
Species Technical Memorandum,
USFWS IPaC Species List, and Critical
Habitat Map



U.S. DEPARTMENT OF HOUSING AND URBAN DEVELOPMENT

WASHINGTON, DC 20410-1000

This Worksheet was designed to be used by those "Partners" (including Public Housing Authorities, consultants, contractors, and nonprofits) who assist Responsible Entities and HUD in preparing environmental reviews, but legally cannot take full responsibilities for these reviews themselves. Responsible Entities and HUD should use the RE/HUD version of the Worksheet.

Endangered Species Act (CEST and EA) – PARTNER

https://www.hudexchange.info/environmental-review/endangered-species

1. Do	es the proj	ect involve any	activities that have the	potential to affect s	pecies or habitats?
-------	-------------	-----------------	--------------------------	-----------------------	---------------------

- □No, the project will have No Effect due to the nature of the activities involved in the project.
 - → If the RE/HUD agrees with this recommendation, the review is in compliance with this section.

 Continue to the Worksheet Summary below. Provide any documents used to make your determination.
- □No, the project will have No Effect based on a letter of understanding, memorandum of agreement, programmatic agreement, or checklist provided by local HUD office.

Explain your determination:

Click here to enter text.

- → If the RE/HUD agrees with this recommendation, the review is in compliance with this section.

 Continue to the Worksheet Summary below. Provide any documents used to make your determination.
- \boxtimes Yes, the activities involved in the project have the potential to affect species and/or habitats. \Rightarrow Continue to Question 2.

2. Are federally listed species or designated critical habitats present in the action area? Obtain a list of protected species from the Services. This information is available on the FWS Website.

□No, the project will have No Effect due to the absence of federally listed species and designated critical habitat.

- → If the RE/HUD agrees with this recommendation, the review is in compliance with this section.

 Continue to the Worksheet Summary below. Provide any documents used to make your determination. Documentation may include letters from the Services, species lists from the Services' websites, surveys or other documents and analysis showing that there are no species in the action area.

- 3. Recommend one of the following effects that the project will have on federally listed species or designated critical habitat:
 - □ No Effect: Based on the specifics of both the project and any federally listed species in the action area, you have determined that the project will have absolutely no effect on listed species or critical habitat.
 - → If the RE/HUD agrees with this recommendation, the review is in compliance with this section.

 Continue to the Worksheet Summary below. Provide any documents used to make your determination. Documentation should include a species list and explanation of your conclusion, and may require maps, photographs, and surveys as appropriate.
 - May Affect, Not Likely to Adversely Affect: Any effects that the project may have on federally listed species or critical habitats would be beneficial, discountable, or insignificant.
 - → Partner entities should not contact the Services directly. If the RE/HUD agrees with this recommendation, they will have to complete Informal Consultation. Provide the RE/HUD with a biological evaluation or equivalent document. They may request additional information, including surveys and professional analysis, to complete their consultation.
 - □Likely to Adversely Affect: The project may have negative effects on one or more listed species or critical habitat.
 - → Partner entities should not contact the Services directly. If the RE/HUD agrees with this recommendation, they will have to complete Formal Consultation. Provide the RE/HUD with a biological evaluation or equivalent document. They may request additional information, including surveys and professional analysis, to complete their consultation.

Worksheet Summary

Provide a full description of your determination and a synopsis of the information that it was based on, such as:

- Map panel numbers and dates
- Names of all consulted parties and relevant consultation dates
- Names of plans or reports and relevant page numbers
- Any additional requirements specific to your program or region

Include all documentation supporting your findings in your submission to HUD.

The project includes the purchase of land and the purchase and installation of a chicken coop. The project involves activities that have the potential to affect protected species or habitats including but not limited to activities such as ground disturbance.

Threatened, endangered, and migratory bird species were identified by reviewing data from the United States Fish and Wildlife Service (USFWS) Information and Planning Consultation (IPaC) Tool and the Puerto Rico Department of Natural and Environmental Resources (DNER) Species Ranges database. In addition, critical species habitat was reviewed through the USFWS IPaC, Critical Habitat Portal, and the DNER Puerto Rico State Wildlife Action Plan, a Ten-Year Review database.

The review identified one federally listed species (Puerto Rican boa [Chilobothrus inornatus]) with the potential to occur within the project area. There is no designated or proposed critical habitat within the project area; the closest final designated critical habitat is located 2 miles (9,081 ft) away.

The project activities will result in ground disturbing activities for the installation of corner posts for the structure. A qualified biologist reviewed the proposed activity location(s) and determined that there is no suitable habitat present for any federal or state listed species at the proposed project location. Therefore, as currently designed, the proposed project activities are Not Likely to Adversely Affect any federally listed species.

If a Puerto Rican Boa is found in the project action site, work shall cease until the Boa moves off on its own. If the Boa does not move off, the CM shall contact the Puerto Rico Department of Natural and Environmental Resources and ask for them to relocate the Boa.

From: <u>Caribbean ES, FW4</u>
To: <u>environmentcdbg</u>

Subject: Re: [EXTERNAL] USFWS Endangered Species Concurrence Consultation_CDBG-DR_PR-RGRW-01294

Date: Monday, September 9, 2024 1:15:54 PM

Attachments: <u>image003.png</u>

Good Afternoon

The Service acknowledge receipt the Dkey NLAA Consitency letter (Project code:2024-0130103) for the project named RGRW-01294 Pio Pio Farm, San Germán. No further consultation is required. Keep this email for your records.

Thanks

Caribbean Ecological Services Field Office (786) 244-0081 caribbean_es@fws.gov

For project evaluations, please visit our **Consultation Guidelines** website.

From: environmentcdbg <environmentcdbg@vivienda.pr.gov>

Sent: Wednesday, August 28, 2024 10:33 AM

To: Caribbean ES, FW4 <Caribbean_ES@fws.gov>; Mena, Lourdes <Lourdes_Mena@fws.gov> **Subject:** [EXTERNAL] USFWS Endangered Species Concurrence Consultation_CDBG-DR_PR-RGRW-01294

This email has been received from outside of DOI - Use caution before clicking on links, opening attachments, or responding.

To whom it may concern:

In order to complete the environmental review process regarding the case **PR-RGRW-01294** for the CDBG-DR Re-Grow PR Urban-Rural Agriculture Program, we are requesting USFWS concurrence with the determinations included in the attached letter.

We look forward for your response in order to move forward our environmental review process.

Sincerely,

Permits and Environmental Compliance Division

Disaster Recovery Office

environmentcdba@vivienda.pr.aov | 787.274.2527

Visit us: recuperacion.pr.gov

Contact us: infocdbg@vivienda.pr.gov



NOTA DE CONFIDENCIALIDAD: Esta transmisión electrónica contiene información perteneciente al Departamento de Vivienda de Puerto Rico, la cual es confidencial y / o privilegiada legalmente. Si usted no es el destinatario previsto, informe inmediatamente al remitente por correo electrónico de respuesta o por teléfono que este mensaje se le ha transmitido inadvertidamente y elimine este correo electrónico de su sistema. Si ha recibido esta transmisión por error, por la presente se le notifica que cualquier divulgación, copia, distribución o cualquier acción basada en el contenido de la información está estrictamente prohibida. El uso, difusión, distribución o reproducción no autorizados de este mensaje por personas que no sean el destinatario previsto está estrictamente prohibido y puede ser ilegal.

CONFIDENTIALITY NOTE: This electronic transmission contains information belonging to the Puerto Rico Housing Deparment, which is confidential and/or legally privileged. If you are not the intended recipient, please immediately advise the sender by reply e-mail or telephone that this message has been inadvertently transmitted to you and delete this e-mail from your system. If you have received this transmission in error, you are hereby notified that any disclosure, copying, distribution or the taking of any action in reliance on the contents of the information is strictly prohibited. Unauthorized use, dissemination, distribution or reproduction of this message by other than the intended recipient is strictly prohibited and may be unlawful. 2

This email has been scanned by the Symantec Email Security.cloud service. For more information please visit http://www.symanteccloud.com



10245 West Little York Road, Suite 600 Houston, Texas 77040 Tel 281.617.3217 Fax 281.617.3227 www.swca.com

August 22, 2024

Lourdes Mena Field Supervisor Caribbean Ecological Services Field Office U.S. Fish and Wildlife Service Office Park I, Suite 303 State Road #2 Km 156.5 Mayagüez, Puerto Rico 00680

Email: Caribbean es@fws.gov; Lourdes Mena@fws.gov

Re: Federally Listed Threatened and Endangered Species Evaluation for the Puerto Rico Department of Housing ReGrow PR-RGRW-01294 Project/ SWCA Project No. 72428

Dear Ms. Mena:

SWCA Environmental Consultants (SWCA), on behalf of the Puerto Rico Department of Housing, is requesting informal consultation under Section 7(a)(2) of the Endangered Species Act (Act) (87 Stat. 884, as amended; 16 United States Code 1531 *et seq.*), and in accordance with the Fish and Wildlife Coordination Act (47 Stat. 401, as amended; 16 U.S.C. 661 *et seq.*) for the proposed ReGrow PR-RGRW-01294 Project (project). The Project is located on 1.9 acres at Carretera 102 KM 28.2 Barrio Maresua Abajo, San Germán, Puerto Rico 00683 (18.089487, -67.073866).

The proposed Project involves acquisition of land and the installation of three modular greenhouse structures adapted for the use as a chicken coop on that land. Construction of the chicken coop will require some vegetation removal, but no tree clearing is proposed.

Using the U.S. Fish and Wildlife Service (USFWS) Information for Planning and Consultation (IPaC) system, we have determined that the proposed project lies within the range of the following federally listed species:

Species	Listing Status
Puerto Rican Boa (Chilabothrus inornatus)	Endangered

No designated or proposed critical habitat for any listed species was identified within the project area. Based on the nature of the project, scope of work, information available, and a careful analysis of the existing habitat, we have made the following effects determinations:

Species	Effect Determination	Conservation Measures to be Implemented	
Puerto Rican Boa (Chilabothrus inornatus)	Not likely to adversely affect (NLAA)	Puerto Rican Boa General Project Design Guidelines	

2/20

In accordance with the 2024 Puerto Rican Boa General Project Design Guidelines, if a Puerto Rican Boa (PR Boa) is found in the project action site, work shall cease until the individual moves off on its own. If the PR Boa does not move off, the construction manager shall contact the Puerto Rico Department of Natural and Environmental Resources and ask for them to relocate the PR Boa.

In order to complete the informal consultation process, we are requesting your concurrence for the NLAA determinations included in this letter. Attached to this letter, we are including the documents used to reach our effect determinations for the listed species. If you have any questions or require any additional information, please contact me at (346) 388-1157 or susan.fischer@swca.com.

Sincerely,

Susan Fischer Wildlife Ecologist

Su Fish

SWCA Environmental Consultants

Attachments: Threatened and Endangered Species Technical Memorandum



10245 West Little York Road, Suite 600 Houston, Texas 77040 Tel 281.617.3217 Fax 713.896.3189

TECHNICAL MEMORANDUM

To: Caribbean Ecological Services Field Office

U.S. Fish and Wildlife Service

P.O. Box 491

Boquerón, Puerto Rico 00622

From: Susan Fischer, Project Biologist on behalf of the Puerto Rico Department of Housing

Date: August 22, 2024

Re: Threatened and Endangered Species Evaluation for the Puerto Rico Department of

Housing ReGrow PR-RGRW-01294 Project/ SWCA Project No. 72428

Project Description

Pío Pío Farm's Corp, the applicant, is proposing to acquire land and install three modular greenhouse structures to be used as a chicken coop on the acquired 1.9-acre property in the Municipio of San Germán, Puerto Rico (project) (Appendix A, Figure 1). The project is located at Carretera 102 KM 28.2 Barrio Maresua Abajo, San Germán, Puerto Rico 00683, in a rural area. The greenhouses to be used as a chicken coop will total 6,400 square feet (sq ft) in area and 10 feet in height. They will be connected into one structure, constructed in an inverse "U" shape with the largest (Greenhouse / Coop 2) being 4096 sq ft (Appendix A, Figure 2).

Existing conditions

The existing habitat conditions at the proposed chicken coop location consist of dense grasses interspersed with shrubs. There are no wetlands or waterbodies mapped within or adjacent to the project area (Appendix A, Figure 3). Installation of the chicken coop would require some vegetation removal, but no tree clearing is proposed. Representative photographs of the proposed locations are provided in Appendix B.

Federally Protected Species

SWCA obtained a federal threatened and endangered species list from the USFWS (2024) Information for Planning and Consultation ("IPaC") website for a 100-foot buffer around the chicken coop (review area) (Appendix C). The IPaC automatically generates a list of species and other resources of concern, such as critical habitat, that are known or expected to be in the specified area and could potentially be directly or indirectly affected. According to the IPaC query for the project, one federally listed endangered species has the potential to occur in the review area; the Puerto Rican boa (*Chilabothrus inornatus*). SWCA also evaluated the review area for potential habitat for bald eagles (*Haliaeetus leucocephalus*) and golden eagles (*Aquila chrysaetos*) as they are protected by the Bald and Golden Eagle Protection Act of 1940 ("BGEPA").

The bald and golden eagle's range do not extend into Puerto Rico (Cornell Lab of Ornithology 2024); therefore, these species were eliminated from further analysis for this project. Table 1 identifies the species carried forward for further evaluation and summarizes each species' habitat requirements, potential for occurrence in the project area, and determination of effects.

Table 1. Federally Listed Species Range and/or Habitat Requirements

Common Name (Scientific Name)	Status*	Range or Habitat Requirements	Potential for Occurrence in Project Area	Determination of Effects/Impacts
Reptiles				
Puerto Rican Boa (Chilabothrus inornatus)	FE	Considered to be a habitat generalist, the Puerto Rican boa tolerates a wide variety of terrestrial and arboreal habitats, including rocky areas, haystack hill, trees and branches, rotting stumps, caves, plantations, various types of forested areas such as karst and mangrove forests, forested urban and rural areas, and along streams and road edges (USFWS 2011).	May occur. Dense vegetation is present within the project area.	May affect, but not likely to adversely affect. See discussion below.

^{*}Status Definitions:

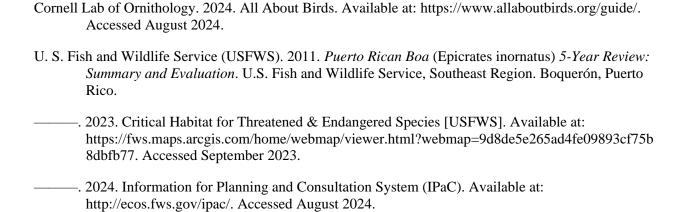
FE = Federally listed endangered

Due to the generalist nature of the Puerto Rican boa, forested habitat surrounding the project areas, and dense ground cover present throughout the review area, the Puerto Rican boa may occur within the project area. The applicant will employ the conservation measures outlined in the 2024 USFWS General Project Design Guidelines for the Puerto Rican boa (Appendix D), including but not limited to issuing a stop work if a Puerto Rican boa were to occur within the project area, and contacting the Puerto Rico Department of Natural and Environmental Resources for safe capture and relocation of the individual if such action is required. Consequently, it is anticipated that the project *may affect, but is not likely to adversely affect* the Puerto Rican boa. The USFWS Consistency Letter obtained through IPaC is included in Appendix E.

Critical Habitat and National Wildlife Refuges

Potential effects to habitat(s) within the project area critical to endangered species must be analyzed along with the endangered species themselves, while any activity proposed on National Wildlife Refuge lands must undergo a compatibility determination conducted by the Refuge. No designated critical habitats are present within 100-feet of any of the proposed project location options (Appendix A, Figure 4) (USFWS 2023).

LITERATURE CITED



APPENDIX A Maps

Figure 1 USGS Topographic Map

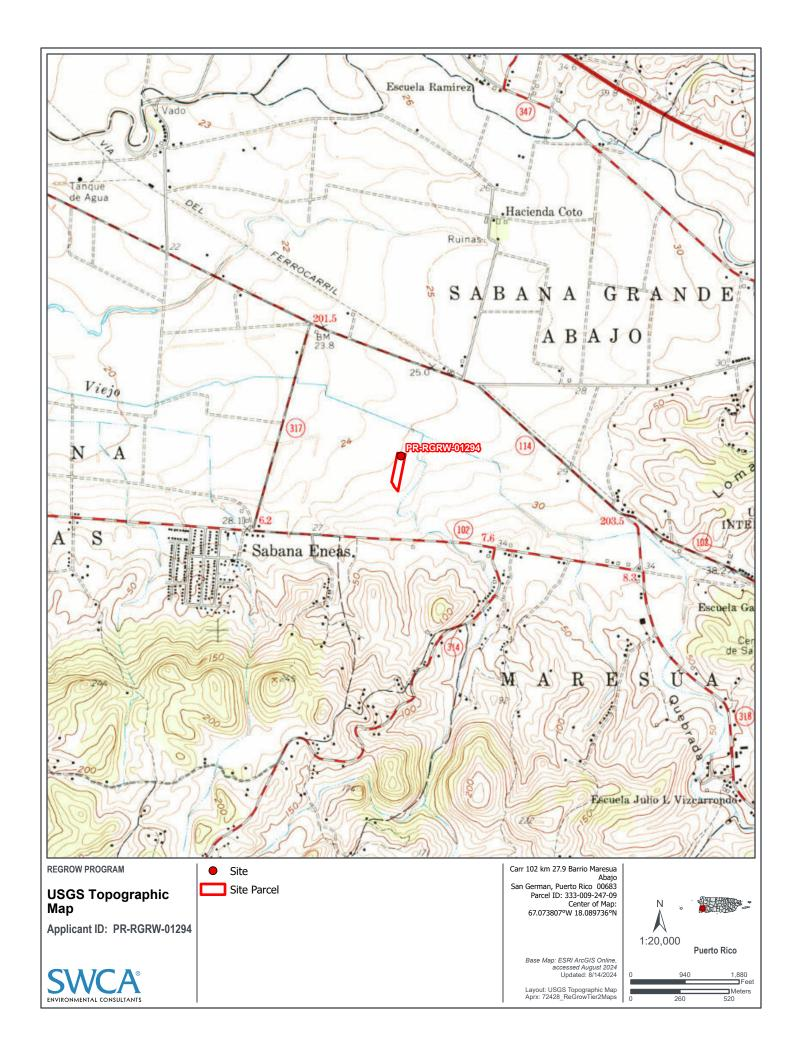


Figure 2 Site Vicinity Map

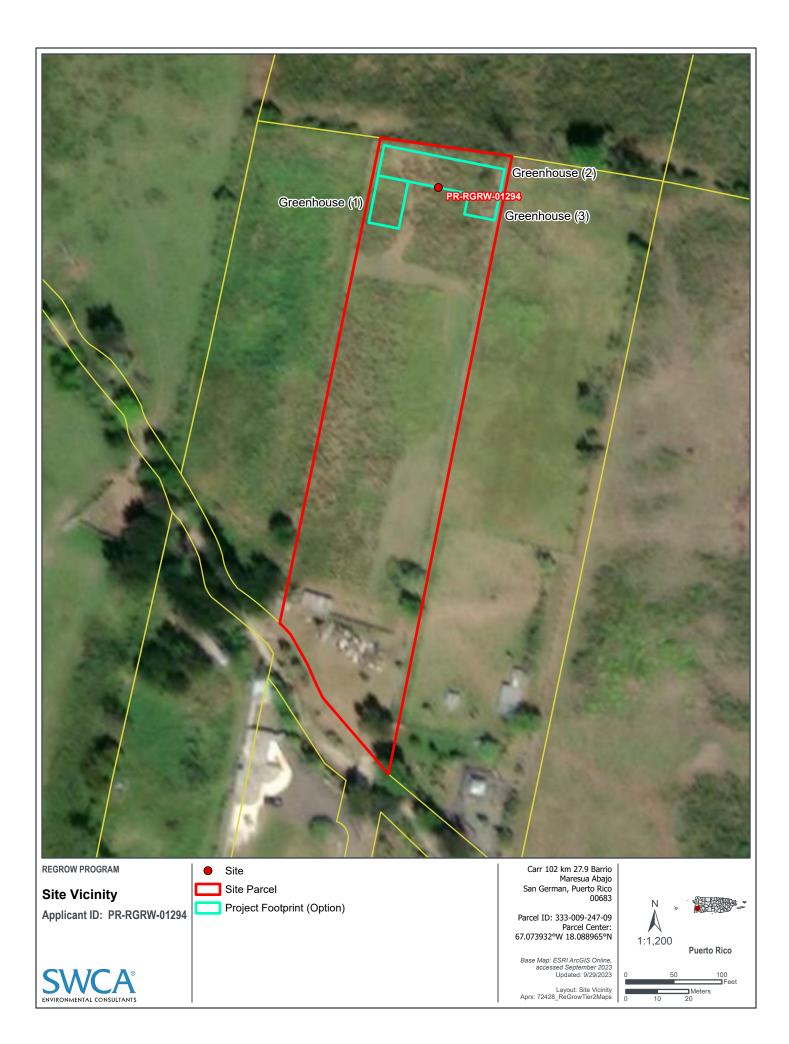
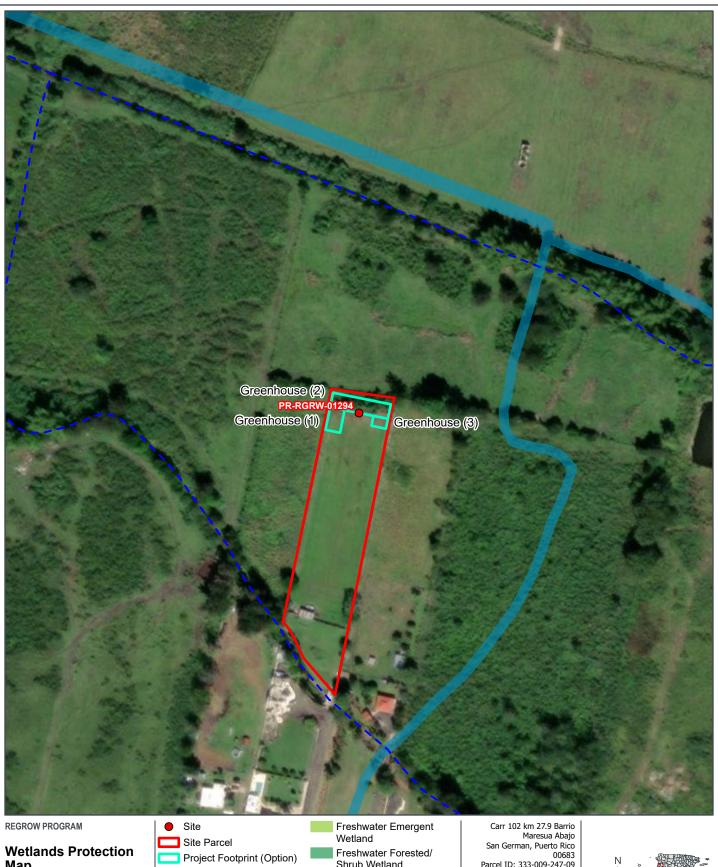


Figure 3
Wetlands Map



Мар

Applicant ID: PR-RGRW-01294



- NHD Stream Estuarine and Marine Deepwater

Estuarine and Marine Wetland

Freshwater Forested/ Shrub Wetland

Freshwater Pond Lake

Riverine

Parcel ID: 333-009-247-09 Parcel Center: 67.073807°W 18.089736°N

Data Source: https:// apps.nationalmap.gov/downloader/#/ https://www.fws.gov/program/national-wetlands-inventory/data-download Base Map: ESRI ArcGIS Online, accessed September 2023 Updated: 9/29/2023 Layout: Wetlands Protection


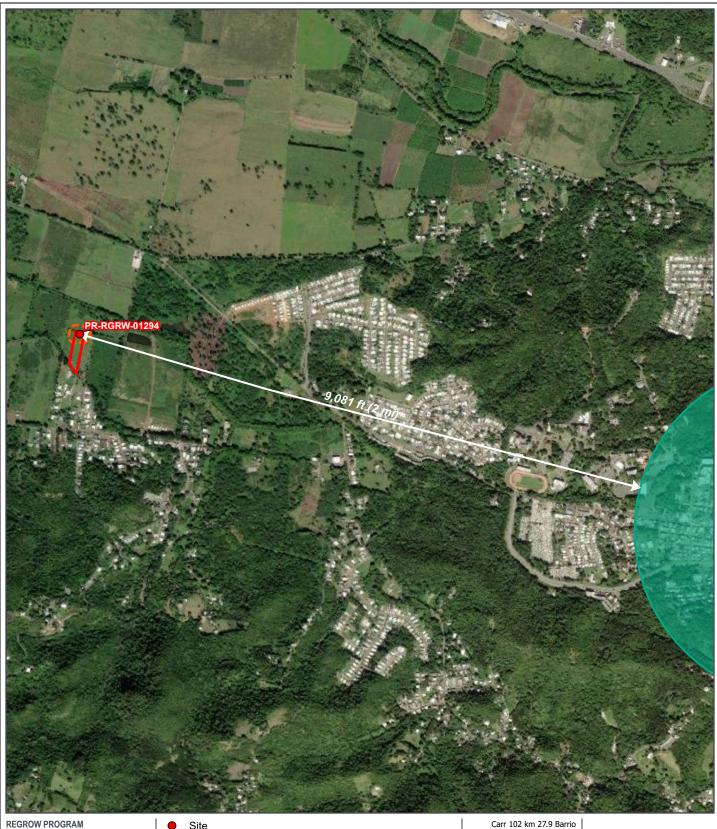


Figure 4 Critical Habitat Map




Critical Habitat Map

Applicant ID: PR-RGRW-01294

Site
Site Parcel
Buffer (100-ft)
Critical Habitat - Final
National Wildlife Refuges

Carr 102 km 27.9 Barrio Maresua Abajo San German, Puerto Rico 00683 Parcel ID: 333-009-247-09 Parcel Center: 67.061187°W 18.086469°N

Data Source: https://services.arcgis. com/QVENGdaPbd4LUkLV/arcgis/ rest/services/USFWS Critical Habitat/ Base Map: ESRI ArcGIS Online, accessed September 2023 Updated: 9/29/2023 Layout: Critical Habitat Aprx: 72428_ReGrowTier2Maps





APPENDIX B Photographic Log

Project #: PR-RGRW-01294	Photographer: Delise Torres-Ortiz
Location Address: Carretera 102 KM 28.2 Barrio Maresua	Coordinates: 18.089487, -67.073866
Abajo, San German, PR 00683	

Photo #: 01	Date: 08/22/ 2023
Photo Direction: North	

Description:

This picture is an overview of the site location for a greenhouse shaped as a upside-down "U": the northern section will be 128x32x10ft, the eastern section will be 22x32x10ft, and the western section will be 50x32x10ft. The applicant mentioned the inside of the greenhouse will be divided into 20 units of 10x20x20ft. There is going to be a space in between the sections where the chickens can run at free range. The picture was taken from the area designated as the parking space.



Project #: PR-RGRW-01294 Photographer: Delise Torres-Ortiz
Location Address: Carretera 102 KM 28.2 Barrio Maresua
Abajo, San German, PR 00683
Coordinates: 18.089487, -67.073866

Photo #: Date: 08/22/ 02 2023

Photo Direction:

North

Description:

This picture is an overview taken from the entrance to the site location for a greenhouse shaped as an "U": the northern section will be 128x32x10ft, the eastern section will be 22x32x10ft, and the western section will be 50x32x10ft. The picture shows the area's vegetation with a horse the applicant has and leaves on the property to naturally maintain the area pruned.



Photo #: 03

Date: 08/22/ 2023

Photo Direction:North

Description:

This picture is an overview taken from the center of the site location for a greenhouse shaped as a "U": the northern section will be 128x32x10ft, the eastern section will be 22x32x10ft, and the western section will be 50x32x10ft, it shows the area's vegetation.



Project #: PR-RGRW-01294 Photographer: Delise Torres-Ortiz
Location Address: Carretera 102 KM 28.2 Barrio Maresua Coordinates: 18.089487, -67.073866

Abajo, San German, PR 00683

Photo #: 04

Date: 08/22/ 2023

Photo Direction: East

Description:

This picture is an overview taken from the center of the site location for a greenhouse shaped as a "U": the northern section will be 128x32x10ft, the eastern section will be 22x32x10ft, and the western section will be 50x32x10ft, it shows the area's vegetation.



Photo #: 05

Date: 08/22/ 2023

Photo Direction: South

Description:

This picture is an overview taken from the center of the site location for a greenhouse shaped as a "U": the northern section will be 128x32x10ft, the eastern section will be 22x32x10ft, and the western section will be 50x32x10ft, it shows the area's vegetation.



Project #: PR-RGRW-01294 Photographer: Delise Torres-Ortiz
Location Address: Carretera 102 KM 28.2 Barrio Maresua
Abajo, San German, PR 00683
Coordinates: 18.089487, -67.073866

Photo #: 06

Date: 08/22/ 2023

Photo Direction: West

Description:

This picture is an overview taken from the center of the site location for a greenhouse shaped as a "U": the northern section will be 128x32x10ft, the eastern section will be 22x32x10ft, and the western section will be 50x32x10ft, it shows the area's vegetation.



Photo #: 07

Date: 08/22/ 2023

Photo Direction:Southwest

Description:

This picture was taken from the northeast corner of the project location for a greenhouse shaped as a "U": the northern section will be 128x32x10ft, the eastern section will be 22x32x10ft, and the western section will be 50x32x10ft, and it shows the area's vegetation.



Project #: PR-RGRW-01294 Photographer: Delise Torres-Ortiz

Location Address: Carretera 102 KM 28.2 Barrio Maresua Coordinates: 18.089487, -67.073866

Abajo, San German, PR 00683

Photo #: Date: 08/22/ 08 2023
Photo Direction: Northwest

Description:

The picture was taken from the northeast corner looking in the opposite direction where the project location for a greenhouse shaped as a "U" (the northern section will be 128x32x10ft, the eastern section will be 22x32x10ft, and the western section will be 50x32x10ft), would be located. It also presents the area's vegetation that the applicant plans to prune or clear; the applicant recommended I not enter the area due to a possible encounter with snakes.



Photo #: 08/22/ 09 2023

Photo Direction:

Northwest

Description:

This picture was taken from the southeast corner of the project location for a greenhouse shaped as a "U": the northern section will be 128x32x10ft, the eastern section will be 22x32x10ft, and the western section will be 50x32x10ft, and it shows the area's vegetation closer to the entrance.



Project #: PR-RGRW-01294 Photographer: Delise Torres-Ortiz
Location Address: Carretera 102 KM 28.2 Barrio Maresua
Abajo, San German, PR 00683
Photographer: Delise Torres-Ortiz
Coordinates: 18.089487, -67.073866

Photo #: 10

Date: 08/22/ 2023

Photo Direction:Northeast

Description:

This picture was taken from the southwest corner of the project location for a greenhouse shaped as a "U": the northern section will be 128x32x10ft, the eastern section will be 22x32x10ft, and the western section will be 50x32x10ft, and it shows the area's vegetation.



Photo #: 11 **Date:** 08/22/ 2023

Photo Direction:Southeast

Description:

This picture was taken from the northwest corner of the project location for a greenhouse shaped as a "U": the northern section will be 128x32x10ft, the eastern section will be 22x32x10ft, and the western section will be 50x32x10ft, and it shows the area's vegetation.



Project #: PR-RGRW-01294	Photographer: Delise Torres-Ortiz
Location Address: Carretera 102 KM 28.2 Barrio Maresua	Coordinates: 18.089487, -67.073866
Abajo, San German, PR 00683	

Photo #: 12	Date : 08/22/2023
Photo Direction: Northeast	

Description:

The picture was taken from the northeast corner looking in the opposite direction where the project location for a greenhouse shaped as a "U" (the northern section will be 128x32x10ft, the eastern section will be 22x32x10ft, and the western section will be 50x32x10ft), would be located. It also presents the area's vegetation that the applicant plans to prune or clear. This is the location where the screeching sound came from; the birds were inside the medium-tall grass and close to the young tree in the middle; the applicant recommended I not enter the area due to a possible encounter with snakes.



Project #: PR-RGRW-01294

Location Address: Carretera 102 KM 28.2 Barrio Maresua

Abajo, San German, PR 00683

Photographer: Delise Torres-Ortiz Coordinates: 18.089487, -67.073866

Photo #: 13

Date: 08/22/ 2023

Photo Direction: East

Description:

This picture presents the dry canal south of the property; when it rains profusely, the water is directed to this canal to manage the possible overflow of water in the area.



Photo #: 14

Date: 08/22/ 2023

Photo Direction:North

Description:

At the entrance of the property, as is shown in the picture, the applicant will install a solar energy post, no more than 1x1x8ft ft and 2ft deep, and it will be acquired with his funds.



Project #: PR-RGRW-01294 Photographer: Delise Torres-Ortiz

Location Address: Carretera 102 KM 28.2 Barrio Maresua Coordinates: 18.089487, -67.073866

Abajo, San German, PR 00683

Photo #: Date: 08/22/2023

Photo Direction:

Northeast

Description:

The water source of the property is already installed close to the entrance south. The picture shows the exact location where the water is located; the applicant will bring potable water to the greenhouse using 1.5-inch diameter pipes using the fence as support for it. All the connections will be above ground.



Photo #: Date: 08/22/ 2023

Photo Direction:Southeast

Description:

The water source of the property is already installed close to the entrance south. The picture shows the exact location where the water is located; the applicant will bring potable water to the greenhouse using 1.5-inch diameter pipes using the fence as support for it. All the connections will be above ground.



Project #: PR-RGRW-01294 Photographer: Delise Torres-Ortiz
Location Address: Carretera 102 KM 28.2 Barrio Maresua
Abajo, San German, PR 00683
Coordinates: 18.089487, -67.073866

Photo #: 17

Date: 08/22/ 2023

Photo Direction:

West

Description:

The applicant leased the property with the horse corral shown in the picture, but the applicant plans to remove it because it is unstable and risky for the chickens that are going to be placed on the property.



APPENDIX C USFWS Information for Planning and Consultation Species List



United States Department of the Interior



FISH AND WILDLIFE SERVICE

Caribbean Ecological Services Field Office Post Office Box 491 Boqueron, PR 00622-0491 Phone: (939) 320-3135 Fax: (787) 851-7440

Email Address: <u>CARIBBEAN ES@FWS.GOV</u>

In Reply Refer To: 08/14/2024 03:23:18 UTC

Project Code: 2024-0130103 Project Name: PR-RGRW-01294

Subject: List of threatened and endangered species that may occur in your proposed project

location or may be affected by your proposed project

To Whom It May Concern:

THE FOLLOWING SPECIES LIST IS NOT A SECTION 7 CONSULTATION. PLEASE CONTACT OUR OFFICE TO COMPLETE THE CONSULTATION PROCESS

The purpose of the Endangered Species Act (Act) is to provide a means whereby threatened, and endangered species and the ecosystems upon which they depend may be conserved. Under sections 7(a)(1) and 7(a)(2) of the Act and its implementing regulations (50 CFR 402 et seq.), Federal agencies are required to utilize their authorities to carry out programs for the conservation of threatened and endangered species and to determine whether projects may affect those species and/or their designated critical habitat.

Federal agencies are required to "request of the Secretary of Interior information whether any species which is listed or proposed to be listed may be present in the area of a proposed action". The enclosed species list provides information to assist with the U.S. Fish and Wildlife Service (Service) consultation process under section 7 of the Act. However, **the enclosed species list does not complete the required consultation process.** The species list identifies threatened, endangered, proposed and candidate species, as well as proposed and designated critical habitats, that may occur within the boundary of your proposed project and/or may be affected by your proposed project. A discussion between the Federal agency and the Service should include what types of listed species may occur in the proposed action area and what effect the proposed action may have on those species. This process initiates informal consultation.

Once a species list is obtained for the proposed project, an effect determination for endangered and threatened species should be made. The applicant could make an effect determination by using available keys on IPaC for specific species. For species with no determination keys, the applicant should request concurrence from the Service by sending a project package

to <u>caribbean es@fws.gov</u>. To obtain guidance for completing this process and the minimum requirements for project packages, please visit:

 $\frac{https://www.fws.gov/sites/default/files/documents/consultation-under-section-7-of-the-endangered-species-act-with-the-caribbean-ecological\%20Services-field-office-template-letter.pdf$

When a federal agency, after discussions with the Service, determines that the proposed action is not likely to adversely affect any listed species, or adversely modify any designated critical habitat, and the Service concurs, the informal consultation is complete, and the proposed project moves ahead. If the proposed action is suspected to affect a listed species or modify designated critical habitat, the Federal agency may then prepare a Biological Assessment (B.A.) to assist in its determination of the project's effects on species and their habitat. However, a B.A. is required for construction projects (or other undertakings having similar physical impacts) that are major Federal actions significantly affecting the quality of the human environment as defined in the National Environmental Policy Act (42 U.S.C. 4332(2) (c)). For projects other than major construction activities, the Service suggests that a biological evaluation similar to a B.A. where the agency provides the Service with an evaluation on the likely effects of the action to determine whether the project may affect listed or proposed species and/or designated or proposed critical habitat. Recommended contents of a B.A. are described at 50 CFR 402.12.

If a federal agency determines, based on its B.A. or biological evaluation, that listed species and/ or designated critical habitat may be affected by the proposed project, the agency is required to further consult with the Service pursuant to 50 CFR 402. In addition, the Service recommends that candidate species, proposed species, and proposed critical habitat be addressed within the consultation process. More information on the regulations and procedures for section 7 consultation, including the role of permit or license applicants, can be found in the "Endangered Species Consultation Handbook" at:

https://www.fws.gov/sites/default/files/documents/endangered-species-consultation-handbook.pdf

New information based on updated surveys, changes in the abundance and distribution of species, changed habitat conditions, or other factors could change this list. Please feel free to contact us if you need more current information or assistance regarding the potential impacts to federally proposed, listed, and candidate species.

This list is provided pursuant to Section 7 of the Endangered Species Act and fulfills the requirement for Federal agencies to "request of the Secretary of the Interior information whether any species which is listed or proposed to be listed may be present in the area of a proposed action". Please use this list to determine whether your project requires consultation and to make your effects determination. For more guidance, use the Guideline for Consultation under Section 7 of the Endangered Species Act with the Caribbean Ecological Services Field Office by clicking here.

This species list is provided by:

Project code: 2024-0130103

Caribbean Ecological Services Field Office caribbean es@fws.gov
Post Office Box 491
Boqueron, PR 00622-0491
(786) 244-0081

Attachment(s):

- Official Species List
- USFWS National Wildlife Refuges and Fish Hatcheries
- Bald & Golden Eagles
- Migratory Birds
- Wetlands

OFFICIAL SPECIES LIST

This list is provided pursuant to Section 7 of the Endangered Species Act, and fulfills the requirement for Federal agencies to "request of the Secretary of the Interior information whether any species which is listed or proposed to be listed may be present in the area of a proposed action".

This species list is provided by:

Caribbean Ecological Services Field Office Post Office Box 491 Boqueron, PR 00622-0491 (939) 320-3135

PROJECT SUMMARY


Project Code: 2024-0130103
Project Name: PR-RGRW-01294
Project Type: Disaster-related Grants

Project Description: Installation of three modular greenhouse structures adapted for the use as

a chicken coop.

Project Location:

The approximate location of the project can be viewed in Google Maps: https://www.google.com/maps/@18.08980325,-67.07371866945374,14z



Counties: San Germán County, Puerto Rico

ENDANGERED SPECIES ACT SPECIES

Project code: 2024-0130103

There is a total of 1 threatened, endangered, or candidate species on this species list.

Species on this list should be considered in an effects analysis for your project and could include species that exist in another geographic area. For example, certain fish may appear on the species list because a project could affect downstream species.

IPaC does not display listed species or critical habitats under the sole jurisdiction of NOAA Fisheries¹, as USFWS does not have the authority to speak on behalf of NOAA and the Department of Commerce.

See the "Critical habitats" section below for those critical habitats that lie wholly or partially within your project area under this office's jurisdiction. Please contact the designated FWS office if you have questions.

1. <u>NOAA Fisheries</u>, also known as the National Marine Fisheries Service (NMFS), is an office of the National Oceanic and Atmospheric Administration within the Department of Commerce.

Project code: 2024-0130103 08/14/2024 03:23:18 UTC

REPTILES

NAME STATUS

Puerto Rican Boa *Chilabothrus inornatus*

Endangered

No critical habitat has been designated for this species. Species profile: https://ecos.fws.gov/ecp/species/6628

General project design guidelines:

https://ipac.ecosphere.fws.gov/project/Y67EVQTM7VD2LCMSJXLMA3EAAU/documents/generated/7159.pdf

CRITICAL HABITATS

THERE ARE NO CRITICAL HABITATS WITHIN YOUR PROJECT AREA UNDER THIS OFFICE'S JURISDICTION.

YOU ARE STILL REQUIRED TO DETERMINE IF YOUR PROJECT(S) MAY HAVE EFFECTS ON ALL ABOVE LISTED SPECIES.

USFWS NATIONAL WILDLIFE REFUGE LANDS AND FISH HATCHERIES

Any activity proposed on lands managed by the <u>National Wildlife Refuge</u> system must undergo a 'Compatibility Determination' conducted by the Refuge. Please contact the individual Refuges to discuss any questions or concerns.

THERE ARE NO REFUGE LANDS OR FISH HATCHERIES WITHIN YOUR PROJECT AREA.

BALD & GOLDEN EAGLES

Bald and golden eagles are protected under the Bald and Golden Eagle Protection Act¹ and the Migratory Bird Treaty Act².

Any person or organization who plans or conducts activities that may result in impacts to bald or golden eagles, or their habitats³, should follow appropriate regulations and consider implementing appropriate conservation measures, as described in the links below. Specifically, please review the "Supplemental Information on Migratory Birds and Eagles".

- 1. The Bald and Golden Eagle Protection Act of 1940.
- 2. The Migratory Birds Treaty Act of 1918.
- 3. 50 C.F.R. Sec. 10.12 and 16 U.S.C. Sec. 668(a)

THERE ARE NO BALD AND GOLDEN EAGLES WITHIN THE VICINITY OF YOUR PROJECT AREA.

MIGRATORY BIRDS

Certain birds are protected under the Migratory Bird Treaty Act¹ and the Bald and Golden Eagle Protection Act².

Any person or organization who plans or conducts activities that may result in impacts to migratory birds, eagles, and their habitats³ should follow appropriate regulations and consider implementing appropriate conservation measures, as described in the links below. Specifically, please review the "Supplemental Information on Migratory Birds and Eagles".

- 1. The Migratory Birds Treaty Act of 1918.
- 2. The Bald and Golden Eagle Protection Act of 1940.
- 3. 50 C.F.R. Sec. 10.12 and 16 U.S.C. Sec. 668(a)

THERE ARE NO FWS MIGRATORY BIRDS OF CONCERN WITHIN THE VICINITY OF YOUR PROJECT AREA.

WETLANDS

Impacts to <u>NWI wetlands</u> and other aquatic habitats may be subject to regulation under Section 404 of the Clean Water Act, or other State/Federal statutes.

For more information please contact the Regulatory Program of the local <u>U.S. Army Corps of</u> Engineers District.

Please note that the NWI data being shown may be out of date. We are currently working to update our NWI data set. We recommend you verify these results with a site visit to determine the actual extent of wetlands on site.

RIVERINE

R4SBC

Project code: 2024-0130103 08/14/2024 03:23:18 UTC

IPAC USER CONTACT INFORMATION

Agency: SWCA Environmental Consultants

Name: Susan Fischer

Address: 10245 West Little York Road

Address Line 2: Suite 600
City: Houston
State: TX
Zip: 77040


Email susan.fischer@swca.com

Phone: 3463881157

APPENDIX D Project Design Guidelines

General Project Design Guidelines (1 Species)

Generated August 14, 2024 03:31 AM UTC, IPaC v6.113.1-rc4



IPaC - Information for Planning and Consultation (https://ipac.ecosphere.fws.gov/): A project planning tool to help streamline the U.S. Fish and Wildlife Service environmental review process.

Table of Contents

Species Document Availability	
Puerto Rican Boa - Caribbean Ecological Services Field Office	1

Species Document Availability

Species with general design guidelines

Puerto Rican Boa Chilabothrus inornatus




U.S. FISH AND WILDLIFE SERVICE CARIBBEAN ECOLOGICAL SERVICES FIELD OFFICE

Conservation Measures for the Puerto Rican boa (Chilabothrus inornatus)

Section 7 (a)(1) of the Endangered Species Act (ESA) charges Federal agencies to aid in the conservation of listed species, and section 7 (a)(2) requires the agencies, through consultation with the U.S. Fish and Wildlife Service (Service), to ensure their activities are not likely to jeopardize the continued existence of listed species or adversely modify designated critical habitats. Section 7 applies to the management of Federal lands as well as Federal actions that may affect federally listed species, such as Federal approval of private activities through the issuance of Federal funding, permits, licenses, or other actions. Any person that injures, captures, or kills a Puerto Rico boa is subject to penalties under the ESA. If Federal funds or permits are needed, the funding or permitting agency should initiate Section 7 consultation with the Service. To initiate a consultation under the Section 7 of the ESA, you must submit a project package with the established minimum requirements. These conservation measures should be incorporated into the project plans to minimize possible impacts to the species.

The endangered Puerto Rican (PR) boa (*Chilabothrus inornatus*, formerly *Epicrates inornatus*) is the largest endemic snake species that inhabits Puerto Rico. The PR boa is non-venomous and does not pose any life threatening danger to humans, but some individuals may try to bite if disturbed or during capture or handling. Its body color ranges from tan to dark brown with irregular diffuse marking on the dorsum, but some individuals lack marking and are uniformly dark. Juveniles may have a reddish color with more pronounced markings. In general, as they mature, their body color tends to darken.



The PR boa was federally listed in 1970. Currently, the species has an island-wide distribution and occurs in a wide variety of habitat types, ranging from wet montane to subtropical dry forest and can be found from mature forest to areas with different degrees of human disturbance such as roadsides or houses, especially if near their habitat in rural areas. The PR boa is considered mostly nocturnal, remaining less active, concealed or basking under the sun during the day.

The Service has developed the following conservation measures with the purpose of assisting others to avoid or minimize adverse effects to the PR boa and its habitat. These recommendations may be incorporated into new project plans and under certain circumstances into existing projects. Depending on the project, additional conservation measures can be implemented besides the ones presented in this document.

Conservation Measures:

- 1. Inform all project personnel about the potential presence of the PR boa in areas where the proposed work will be conducted. A pre-construction meeting should be conducted to inform all project personnel about the need to avoid harming the species as well as penalties for harassing or harming PR boas. An educational poster or sign with photo or illustration of the species should be displayed at the project site.
- 2. Prior to any construction activity, including removal of vegetation and earth movements, the boundaries of the project and areas to be excluded and protected should be clearly marked in the project plan and in the field in order to avoid further habitat degradation into forested and conservation areas.
- 3. Once areas are clearly marked, and prior to the use of heavy machinery and any construction activity (including removal of vegetation and earth movement), a biologist or project personnel with experience on this species should survey the areas to be cleared to verify the presence of any PR boa within the work area.
- 4. If a PR boa is found within any of the working or construction areas, activities should stop at that area and information recorded (see #5). **Do not capture the boa.** If boas need to be moved out of harm's way, designated personnel shall immediately contact the Puerto Rico Department of Natural and Environmental Resources (PRDNER) Rangers for safe capture and relocation of the animal (PRDNER phone #s: (787) 724-5700, (787) 230-5550, (787) 771-1124). **If immediate relocation is not an option, project-related activities at that area must stop until the boa moves out of harm's way on its own**. Activities at other work sites, where no boas have been found after surveying the area, may continue.
- 5. For all boa sightings (dead or alive), record the time and date of the sighting and the specific location where it was found. PR boa data should also include a photo of the animal (dead or alive), site GPS coordinates, the time and date, and comments on how the animal was detected and its behavior.

- 6. If a PR boa is captured by PRDNER personnel, record the name of that person and information on where the PR boa will be taken. This information should be reported to the Service.
- 7. Measures should be taken to avoid and minimize PR boa casualties by heavy machinery or motor vehicles being used on site. Any heavy machinery left on site (staging) or near potential PR boa habitat (within 50 meters of potential boa habitat), needs to be thoroughly inspected each morning before work starts to ensure that no boas have sheltered within engine compartments or other areas of the equipment. If PR boas are found within vehicles or equipment, do not capture the animal, and let it move on its own or call PRDNER Rangers for safe capture and relocation of the animal (see #4). If not possible, the animal should be left alone until it leaves the vehicle on its own.
- 8. PR boas may seek shelter in debris piles. Measures should be taken to avoid and minimize boa casualties associated with sheltering in debris piles as a result of project activities. Debris piles should be placed far away from forested areas. Prior to moving, disposing or shredding, debris piles should be carefully inspected for the presence of boas. If debris piles will be left on site, we recommend they be placed in areas that will not be disturbed in the future.
- 9. If a dead PR boa is found, immediately cease all work in that area and record the information accordingly (see #5). If the PR boa was accidentally killed as part of the project actions, please include information on what conservation measures had been implemented and what actions will be taken to avoid further killings. A dead boa report should be sent by email (see contacts below) to the Service within 48 hours of the event.
- 10. Projects must comply with all state laws and regulations. Please contact the PRDNER for further guidance.

If you have any questions regarding the above conservation measures, please contact the Service:

- José Cruz-Burgos, Endangered Species Program Coordinator
 - o Email: jose_cruz-burgos@fws.gov
 - o Office phone (305) 304-1386
- Jan Zegarra, Fish and Wildlife Biologist
 - o Email: jan_zegarra@fws.gov
 - o Office phone (786) 933-1451

APPENDIX E USFWS Consistency Letter



United States Department of the Interior



FISH AND WILDLIFE SERVICE

Caribbean Ecological Services Field Office Post Office Box 491 Boqueron, PR 00622-0491

Phone: (939) 320-3135 Fax: (787) 851-7440 Email Address: <u>CARIBBEAN ES@FWS.GOV</u>

In Reply Refer To: 08/14/2024 03:24:42 UTC

Project code: 2024-0130103 Project Name: PR-RGRW-01294

Subject: Consistency letter for the project named 'PR-RGRW-01294' for specified threatened


and endangered species, that may occur in your proposed project location, pursuant to

the IPaC determination key titled Caribbean Determination Key (DKey).

Dear Applicant:

Thank you for using the assisted evaluation keys in IPaC. This letter is provided pursuant to the Service's authority under the Endangered Species Act of 1973, as amended (ESA) (87 Stat. 884; 16 U.S.C. 1531et seq.). On August 14, 2024, Susan Fischer used the Caribbean DKey; dated April 03, 2024, in the U.S. Fish and Wildlife Service's online IPaC application to evaluate potential impacts to federally listed species, from a project named 'PR-RGRW-01294'. The project is located in San Germán County, Puerto Rico (shown below).

The approximate location of the project can be viewed in Google Maps: https://www.google.com/maps/@18.08980325,-67.07371866945374,14z



The following description was provided for the project 'PR-RGRW-01294':

Installation of three modular greenhouse structures adapted for the use as a chicken coop.

Based on your answers and the assistance of the Service's Caribbean DKey, you made the following effect determination(s) for the proposed Action:

SpeciesListing StatusDeterminationPuerto Rican Boa (Chilabothrus inornatus)EndangeredNLAA

<u>Consultation with the Service is not complete.</u> The above effect determination(s) becomes applicable when the lead federal action agency or designated non-federal representative submits them as a request to the Service to rely on the Caribbean DKey in order to satisfy the agency's consultation requirements for this project.

Please provide this consistency letter to the lead federal action agency or its designated non-federal representative with a request for its review, and as the agency deems appropriate, to submit for concurrence verification through the IPaC system. The lead federal action agency or designated non-federal representative should log into IPaC using their agency email account and click "Search by record locator." They will need to enter the record locator **005-147911504**

Note: Projects located within the range of the Puerto Rican boa or the Virgin Islands tree boa might encounter these species during project activities. **This letter does not provide take to handle or move these species.** If relocation of the species is needed, please contact either the Puerto Rico Department of Natural Resources (DNER) at 787-724-5700, 787-230-5550, or 787-771-1124 for projects in Puerto Rico, or the Virgin Islands Department of Planning and Natural Resources, Division of Fish and Wildlife (DFW) at 340-775-6762 for projects in the Virgin Islands. Otherwise, contact the Caribbean Ecological Services Field Office (caribbean_es@fws.gov) to determine whether the consultation needs to be reinitiated.

If the proposed project is located within species range where a DKey has not been developed for those species, please follow the established guidance for initiating section 7 consultation Caribbean Ecological Services Field Office.

We appreciate your interest in protecting endangered species and their habitats. It is the Service's mission to work with others to conserve, protect, and enhance fish, wildlife, and plants and their habitats for the continuing benefit of our people. If you have any questions or require additional information, please contact our office at Caribbean_es@fws.gov.

Action Description

Project code: 2024-0130103

You provided to IPaC the following name and description for the subject Action.

1. Name

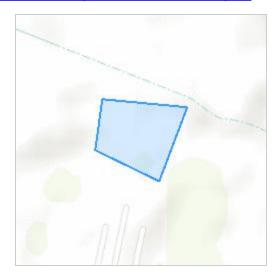
PR-RGRW-01294

2. Description

The following description was provided for the project 'PR-RGRW-01294':

Installation of three modular greenhouse structures adapted for the use as a chicken coop.

The approximate location of the project can be viewed in Google Maps: https://www.google.com/maps/@18.08980325,-67.07371866945374,14z



QUALIFICATION INTERVIEW

1. Is the proposed project an EPA Multi-Sector General Permit (MSGP) renewal for an existing project? (MSGP Fact Sheet)

No

2. Is the proposed project within an urban developed area? (i.e., cities, downtowns, shopping malls etc.)

Note: Urban and developed areas has one or more of the following characteristics: Presence of existing buildings, residential areas, and commercial establishments. Well-established infrastructure including roads, utilities, and urban facilities. High population density. Established neighborhoods and urban amenities ("urbanizaciones"). Developed landscape with paved surfaces, parking lots, and industrial areas. Signs of human activity and urbanization, such as shopping centers and recreational facilities. Location within the boundaries of a city or town ("casco urbano"). High concentration of built-up structures and limited open spaces. Aerial imagery might be requested to the applicant.

No

3. Does the proposed project consist of rehabilitation or demolition of existing single-family homes and buildings?

No

4. Does the proposed project consist of improvements to existing facilities?

Note: Examples of facilities are occupied single family homes, and buildings; existing recreational facilities, including the installation of roofs to existing basketball courts, etc.

No

5. Does the proposed project consist of repavement or repair of existing roads and installing transit signage or guardrails?

No

6. Does the proposed project consist of the construction of gutters and/or sidewalks along existing roads, and developments?

No

7. Does the proposed project consist of replacement or repair of existing bridges which include cutting vegetation or earth movement?

No

8. Does the proposed project consist of activities within existing Right of Ways (ROWs) along roads which include cutting vegetation or earth movement?

No

9. Is the proposed project located within a rural area covered by grassland (pasture lands "pastos")?

No

10. Is the proposed project adjacent or within a forested area?

Note: Examples of immediately adjacent to forested areas are rock walls and haystack hills ("mogotes"), wet montane forest, lowland wet forest, remnant coastal, mangrove forest, damp and dry limestone karst forests, pastureland with patches of exotic trees.

No

11. Is the proposed project an existing facility or the expansion of an existing facility within the footprint of the already developed area?

No

12. Is the proposed project a new facility which would require earth moving, vegetation clearing, or debris removal using heavy machinery, the use of staging areas, construction of temporary access roads?

Yes

13. [Hidden Semantic] Does the proposed project intersect the Puerto Rican boa area of influence?

Automatically answered

Yes

14. Will the proposed project implement the U.S. Fish and Wildlife <u>Puerto Rican boa Conservation Measures?</u>

Yes

15. Are you the Federal agency or designated non-federal representative for the proposed action?

No

IPAC USER CONTACT INFORMATION

Agency: **SWCA** Environmental Consultants

Name: Susan Fischer

Address: 10245 West Little York Road

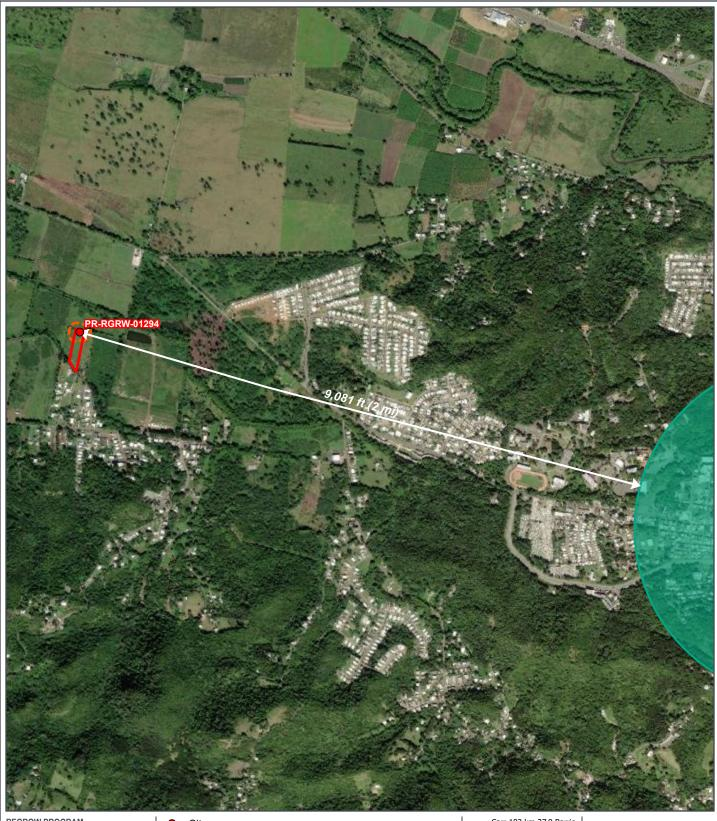
Address Line 2: Suite 600 City: Houston State: TX77040 Zip:

Email susan.fischer@swca.com

Phone: 3463881157

LEAD AGENCY CONTACT INFORMATION

Lead Agency: Department of Housing and Urban Development




REGROW PROGRAM

Figure B 7-1: Critical Habitat Map

Applicant ID: PR-RGRW-01294

Site Site Parcel Buffer (100-ft) Critical Habitat - Final National Wildlife Refuges Carr 102 km 27.9 Barrio Maresua Abajo San German, Puerto Rico 00683 Parcel ID: 333-009-247-09 Parcel Center: 67.061187°W 18.086469°N

Data Source: https://services.arcgis. com/QVENGdaPbd4LUkLV/arcgis/ est/services/USFWS_Critical_Habitat/ Base Map: ESRI ArcgiS Online, accessed September 2023 Updated: 9/29/2023 Layout. Critical Habitat Aprx: 72428_ReGrowTier2Maps



Attachment 8 Explosive and Flammable Hazards Partner Worksheet



U.S. DEPARTMENT OF HOUSING AND URBAN DEVELOPMENT

WASHINGTON, DC 20410-1000

This Worksheet was designed to be used by those "Partners" (including Public Housing Authorities, consultants, contractors, and nonprofits) who assist Responsible Entities and HUD in preparing environmental reviews, but legally cannot take full responsibilities for these reviews themselves. Responsible Entities and HUD should use the RE/HUD version of the Worksheet.

Explosive and Flammable Hazards (CEST and EA) - PARTNER

https://www.hudexchange.info/environmental-review/explosive-and-flammable-facilities

ccp	3.77 www.madexenange.imo/environmental review/explosive and naminable lacinales			
1.	Does the proposed HUD-assisted project include a hazardous facility (a facility that mainly stores, handles or processes flammable or combustible chemicals such as bulk fuel storage facilities and			
	refineries)?			
	⊠ No			
	→ Continue to Question 2.			
	□ Yes			
	Explain:			
	Click here to enter text.			
	→ Continue to Question 5.			
2.	Does this project include any of the following activities: development, construction, rehabilitation that will increase residential densities, or conversion?			
	oxtimes No $ o$ If the RE/HUD agrees with this recommendation, the review is in compliance with this section. Continue to the Worksheet Summary below.			
	\square Yes \rightarrow Continue to Question 3.			
3.	Within 1 mile of the project site, are there any current <i>or planned</i> stationary aboveground storage containers:			
	 Of more than 100-gallon capacity, containing common liquid industrial fuels OR Of any capacity, containing hazardous liquids or gases that are not common liquid industrial fuels? 			
	\square No \Rightarrow If the RE/HUD agrees with this recommendation, the review is in compliance with this section. Continue to the Worksheet Summary below. Provide all documents used to make your determination.			
	\square Yes \rightarrow Continue to Question 4.			
•	4. Is the Separation Distance from the project acceptable based on standards in the Regulation? Please visit HUD's website for information on calculating Acceptable Separation Distance. □ Yes			
	→ If the RE/HUD agrees with this recommendation, the review is in compliance with this section. Continue to the Worksheet Summary below.			

Provide map(s) showing the location of the project site relative to any tanks and your separation distance calculations. If the map identifies more than one tank, please identify the tank you have chosen as the "assessed tank."

□ No

→ Continue to Question 6.

Provide map(s) showing the location of the project site relative to any tanks and your separation distance calculations. If the map identifies more than one tank, please identify the tank you have chosen as the "assessed tank."

5. Is the hazardous facility located at an acceptable separation distance from residences and any other facility or area where people may congregate or be present?

Please visit HUD's website for information on calculating Acceptable Separation Distance.

☐ Yes

 \rightarrow If the RE/HUD agrees with this recommendation, the review is in compliance with this section. Continue to the Worksheet Summary below.

Provide map(s) showing the location of the project site relative to residences and any other facility or area where people congregate or are present and your separation distance calculations.

□ No

→ Continue to Question 6.

Provide map(s) showing the location of the project site relative to residences and any other facility or area where people congregate or are present and your separation distance calculations.

6. For the project to be brought into compliance with this section, all adverse impacts must be mitigated. Explain in detail the exact measures that must be implemented to make the Separation Distance acceptable, including the timeline for implementation. If negative effects cannot be mitigated, cancel the project at this location.

Note that only licensed professional engineers should design and implement blast barriers. If a barrier will be used or the project will be modified to compensate for an unacceptable separation distance, provide approval from a licensed professional engineer.

Click here to enter text.

Worksheet Summary

Provide a full description of your determination and a synopsis of the information that it was based on, such as:

- Map panel numbers and dates
- Names of all consulted parties and relevant consultation dates
- Names of plans or reports and relevant page numbers
- Any additional requirements specific to your program or region

Include all documentation supporting your findings in your submission to HUD.

The project includes the purchase and installation of a greenhouse for use as a chicken coop and the purchase of associated agricultural equipment, including portable machines, pumps, and sprayers. The project itself is not the development of a hazardous facility nor will the project increase residential

densities. No further evaluation is required. The project is in compliance with explosive and flammable hazard requirements.						

Attachment 9 Farmlands Protection Partner Worksheet and Prime Farmland Map



U.S. DEPARTMENT OF HOUSING AND URBAN DEVELOPMENT

WASHINGTON, DC 20410-1000

This Worksheet was designed to be used by those "Partners" (including Public Housing Authorities, consultants, contractors, and nonprofits) who assist Responsible Entities and HUD in preparing environmental reviews, but legally cannot take full responsibilities for these reviews themselves. Responsible Entities and HUD should use the RE/HUD version of the Worksheet.

Farmlands Protection (CEST and EA) - PARTNER

https://www.hudexchange.info/environmental-review/farmlands-protection

1.	Does your project include any activities, including new construction, acquisition of undeveloped land or conversion, that could convert agricultural land to a non-agricultural use?				
	∀es → Continue to Question 2.				
	□ No				
	ightarrow If the RE/HUD agrees with this recommendation, the review is in compliance with this section.				
	Continue to the Worksheet Summary below.				
2.	Does "important farmland," including prime farmland, unique farmland, or farmland of statewide				
	or local importance regulated under the Farmland Protection Policy Act, occur on the project site?				
	You may use the links below to determine important farmland occurs on the project site:				
	 Utilize USDA Natural Resources Conservation Service's (NRCS) Web Soil Survey 				
	http://websoilsurvey.nrcs.usda.gov/app/HomePage.htm				
	 Check with your city or county's planning department and ask them to document if the project 				
	is on land regulated by the FPPA (zoning important farmland as non-agricultural does not				
	exempt it from FPPA requirements)				
	 Contact NRCS at the local USDA service center 				
	http://offices.sc.egov.usda.gov/locator/app?agency=nrcs or your NRCS state soil scientist				
	http://soils.usda.gov/contact/state_offices/ for assistance				
	$oxed{oxed}$ No $oldsymbol{ o}$ If the RE/HUD agrees with this recommendation, the review is in compliance with this				
	section. Continue to the Worksheet Summary below. Provide any documents used to				
	make your determination.				
	☐ Yes → Continue to Question 3.				
3.	Consider alternatives to completing the project on important farmland and means of avoiding				

- Consider alternatives to completing the project on important farmland and means of avoiding impacts to important farmland.
 - Complete form <u>AD-1006</u>, "Farmland Conversion Impact Rating" and contact the state soil scientist before sending it to the local NRCS District Conservationist.
 - Work with NRCS to minimize the impact of the project on the protected farmland. When you have finished with your analysis, return a copy of form AD-1006 to the USDA-NRCS State Soil Scientist or his/her designee informing them of your determination.

Work with the RE/HUD to determine how the project will proceed. Document the conclusion:

□ Project will proceed with mitigation.

Explain in detail the proposed measures that must be implemented to mitigate for the impact or effect, including the timeline for implementation.

Click here to enter text.

→ If the RE/HUD agrees with this recommendation, the review is in compliance with this section. Continue to the Worksheet Summary below. Provide form AD-1006 and all other documents used to make your determination.

□ Project will proceed without mitigation.

Explain why mitigation will not be made here:

Click here to enter text.

→ If the RE/HUD agrees with this recommendation, the review is in compliance with this section. Continue to the Worksheet Summary below. Provide form AD-1006 and all other documents used to make your determination.

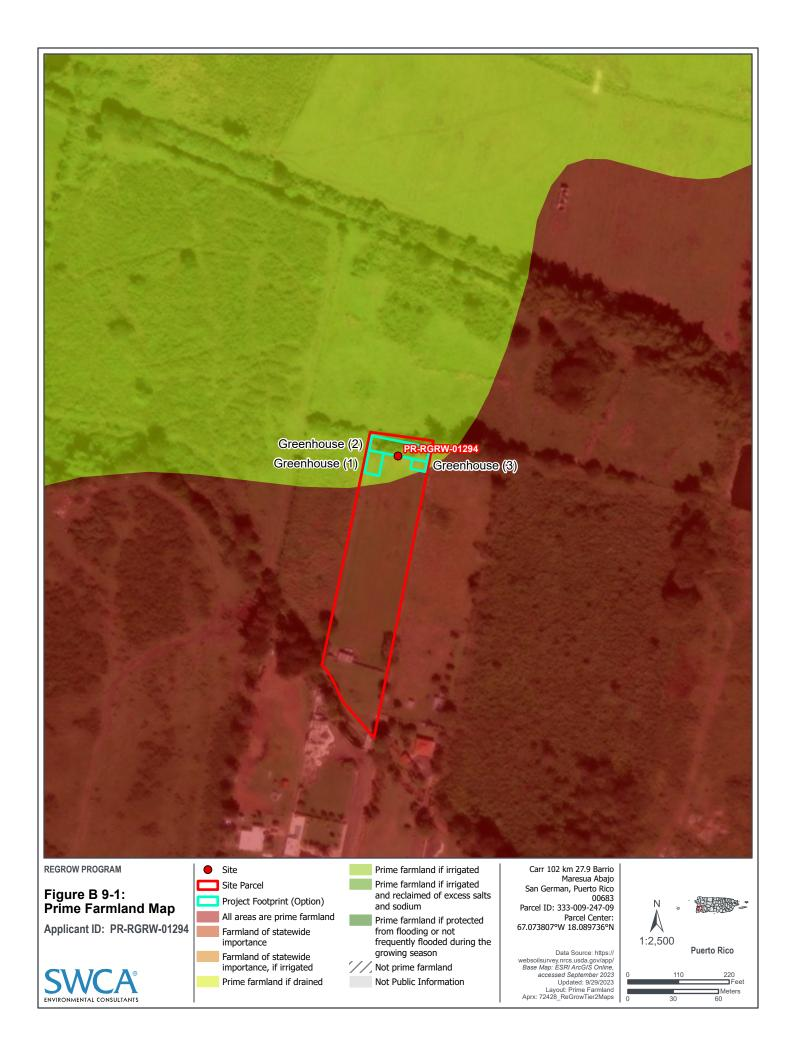
Worksheet Summary

Provide a full description of your determination and a synopsis of the information that it was based on, such as:

- Map panel numbers and dates
- Names of all consulted parties and relevant consultation dates
- Names of plans or reports and relevant page numbers
- Any additional requirements specific to your program or region

Include all documentation supporting your findings in your submission to HUD.

Per the USGS/NRCS Web Soil Survey, the project area crosses one mapped soil series: CoA (Coloso clay, 0 to 2 percent slopes, occasionally flooded). Prime farmlands or farmlands of statewide importance are within the project area. This project does not include any activities that could potentially convert agricultural land to non-agricultural use. Although the project includes new construction, the project is exempt from review under the Farmland Protection Policy Act (FFPA) as the project is limited to construction of on-farm structures needed for farm operations. No further review is required. The project is in compliance with the Farmland Protection Policy Act.



Attachment 10

Floodplain Management Partner Worksheet, 8-Step Process, and Advisory Base Flood Elevation Map



U.S. DEPARTMENT OF HOUSING AND URBAN DEVELOPMENT WASHINGTON, DC 20410-1000

This Worksheet was designed to be used by those "Partners" (including Public Housing Authorities, consultants, contractors, and nonprofits) who assist Responsible Entities and HUD in preparing environmental reviews, but legally cannot take full responsibilities for these reviews themselves. Responsible Entities and HUD should use the RE/HUD version of the Worksheet.

Floodplain Management (CEST and EA)

The supram management (e.g., and e.g.,			
General Requirements	Legislation	Regulation	
Executive Order 11988,	Executive Order 11988	24 CFR 55	
Floodplain Management,	Executive Order 13690		
requires Federal activities to	42 USC <u>4001-4128</u>		
avoid impacts to floodplains and	42 USC 5154a		
to avoid direct and indirect			
support of floodplain			
development to the extent			
practicable.			
Reference			
https://www.hudexchange.info/environmental-review/floodplain-management			

1.	Does this project meet an exemption at 24 CFR 55.12 from compliance with HUD's floodplain management regulations in Part 55 or utilize the delayed compliance date for certain Office of Housing programs?				
	☐ Yes Select the app	olicable d	citation at 24 CFR 55.12 and provide supporting documentation for the		
	determination if applicable.				
	a) 🗆 HUD-as	sisted ac	ctivities described in 24 CFR 58.34 and 58.35(b)		
	b) \square HUD-assisted activities described in 24 CFR 50.19, except as otherwise indicated in § 50.19				
	c) The approval of financial assistance for restoring and preserving the natural and				
	beneficial functions and values of floodplains and wetlands, including through acquisition of				
	such floodplain and wetland property, where a permanent covenant or comparable				
		-	on the property's continued use for flood control, wetland projection, k land, but only if:		
	•		operty is cleared of all existing buildings and walled structures; and		
		-	operty is cleared of related improvements except those which:		
	, ,	(i)	Are directly related to flood control, wetland protection, open space, or park land (including playgrounds and recreation areas);		
		(ii)	Do not modify existing wetland areas or involve fill, paving, or other ground disturbance beyond minimal trails or paths; and		
		(iii)	Are designed to be compatible with the beneficial floodplain or wetland function of the property.		

d)	☐ An action involving a repossession, receivership, foreclosure, or similar acquisition of property to protect or enforce HUD's financial interests under previously approved loans, grants, mortgage insurance, or other HUD assistance
۱۵	☐ Policy-level actions described at 24 CFR 50.16 that do not involve site-based decisions
-	☐ A minor amendment to a previously approved action with no additional adverse impact
'',	on or from a floodplain or wetland;
g)	☐ HUD's or the responsible entity's approval of a project site, an incidental portion of which is situated in the FFRMS floodplain (not including the floodway, LiMWA, or coastal high hazard area) but only if: (1) The proposed project site does not include any existing or proposed buildings or
	improvements that modify or occupy the FFRMS floodplain except de minimis improvements such as recreation areas and trails; and
	(2) the proposed project will not result in any new construction in or modifications of a wetland
	☐ Issuance or use of Housing Vouchers or other forms of rental subsidy where HUD, the awarding community, or the public housing agency that administers the contract awards rental subsidies that are not project-based (i.e., do not involve site-specific subsidies) ☐ Special projects directed to the removal of material and architectural barriers that
	restrict the mobility of and accessibility to elderly and persons with disabilities.
	ons do not apply due to the project activities being The project includes the purchase nd the purchase and installation of a chicken coop.
Based on tl Summary b	he response, the review is in compliance with this section. Continue to the Worksheet pelow.
mu	Yes. Office of Housing programs utilizing the January 1, 2025 compliance date. These reviews ast comply with the 2013 version of the Part 55 regulations. Continue to Worksheet Summary 2013 version to upload supporting documentation.
\boxtimes	No. Continue to Question 2.
2. Do	es the project include a Critical Action?
hos	Yes. Describe the Critical Action. Examples of Critical Actions include projects involving spitals, fire and police stations, nursing homes, hazardous chemical storage, storage of valuable cords, and utility plants. Continue to Question 4.
No, the p	project is not a Critical Action as defined in 24 CFR 55.2(b)(3)
\boxtimes	No. Continue to Question 3.

3. Determine the extent of the FFRMS floodplain and provide mapping documentation in support of that determination.

The extent of the FFRMS floodplain can be determined using a Climate Informed Science Approach (CISA), 0.2 percent flood approach (0.2 PFA), or freeboard value approach (FVA). For projects in areas without available CISA data or without FEMA Flood Insurance Rate Maps (FIRMs), Flood Insurance Studies (FISs) or Advisory Base Flood Elevations (ABFEs), use the best available information to determine flood elevation. Include documentation and an explanation of why this is the best available information for the site. Note that newly constructed and substantially improved structures must be elevated to the FFRMS floodplain regardless of the approach chosen to determine the floodplain.

Select one of the following three options:

a.

b.

☐ CISA for non-critical actions. If using a local tool, data, or resources, ensure that the FFRMS elevation is higher than would have been determined using the 0.2 PFA or the FVA.
\boxtimes 0.2-PFA. Where FEMA has defined the 0.2-percent-annual-chance floodplain, the FFRMS floodplain is the area that FEMA has designated as within the 0.2-percent-annual-chance floodplain.
□ FVA. If neither CISA nor 0.2-PFA is available, for non-critical actions, the FFRMS floodplain is the area that results from adding two feet to the base flood elevation as established by the effective FIRM or FIS or—if available —a FEMA-provided preliminary or pending FIRM or FIS or advisory base flood elevations, whether regulatory or informational in nature. However, an interim or preliminary FEMA map cannot be used if it is lower than the current FIRM or FIS.
Does your project occur in the FFRMS floodplain?
Is your project located in any of the floodplain categories below? Select all that apply. If none apply, continue to question 7.
☐ Floodway: Continue to Question 5. Floodways.
☐ Coastal High Hazard Area (V Zone) or Limit of Moderate Wave Action (LiMWA): Continue to Question 6. Coastal High Hazard Areas and LiMWAs.

4. Determine the extent of the FFRMS floodplain and provide mapping documentation in support of that determination.

The extent of the FFRMS floodplain can be determined using a Climate Informed Science Approach (CISA), or the higher of the 0.2 percent flood approach (0.2 PFA), or freeboard value approach (FVA). For projects in areas without available CISA data or without FEMA Flood Insurance Rate Maps (FIRMs), Flood Insurance Studies (FISs) or Advisory Base Flood Elevations (ABFEs), use the best available information to determine flood elevation. Note that newly constructed and substantially improved structures must be elevated to the FFRMS floodplain regardless of the approach chosen to determine the floodplain.

	Utilize CISA to determine the FFRMS floodplain for critical actions
	☐ CISA for Critical Actions. If using a local tool, ensure that the FFRMS elevation provided is higher than the 0.2 PFA or 3' above the base flood elevation.
	OR;
	Choose the higher of 0.2 PFA or FVA elevations
	☑ 0.2-PFA. Where FEMA has defined the 0.2-percent-annual-chance floodplain, the FFRMS floodplain is the area that FEMA has designated as within the 0.2-percent-annual-chance floodplain.
	□ FVA. For critical actions, the FFRMS floodplain is the area that results from adding three feet to the base flood elevation as established by the effective FEMA FIRM or FIS or—if available —a FEMA-provided preliminary or pending FIRM or FIS or advisory base flood elevations, whether regulatory or informational in nature. However, an interim or preliminary FEMA map cannot be used if it is lower than the current FIRM or FIS.
a. [Does your project occur in the FFRMS floodplain? ☐Yes, continue to part b.
	☐No. Review for floodplain management is complete.
b.	Is your project located in any of the floodplain categories below? Select all that apply. If none apply, continue to question 7.
	☐ Floodway: Continue to Question 5. Floodways.
	☐ Coastal High Hazard Area (V Zone) or LiMWA: Continue to Question 6. Coastal High Hazard Areas and LiMWAs.
5.	Floodways Do the floodway exemptions at 55.8 or 55.21 apply? ☐ Yes The 8-Step Process is required. Document mitigation measures necessary to meet the requirements in 55.8 or 55.21. Provide a completed 8-Step Process, including the early public notice and the final notice. Continue to Question 7. 8-Step Process.
	□ No Federal assistance may not be used at this location. You must either choose an alternate site or cancel the project at this location.

6. Coastal High Hazard Area (V Zone) and LiMWAs Do the exemptions at <u>55.8</u> or <u>55.21</u> apply?

☐ Yes The 8-Step Process is required. Document mitigation measures necessary to mee the requirements in 55.8 or 55.21. Provide a completed 8-Step Process, including the early public notice and the final notice. Continue to Question 7. 8-Step Process.
□ No
Federal assistance may not be used at this location. You must either choose an alternate site
or cancel the project at this location.
8-Step Process.
Does the 8-Step Process apply? Select one of the following options:
⊠ 8-Step Process is inapplicable per 55.13.
Select the applicable citation:
(a) HUD's mortgage insurance actions and other financial assistance for the purchasing mortgaging, or refinancing of existing one- to four-family properties in communities tha are in the Regular Program of the NFIP and in good standing (i.e., not suspended fron program eligibility or placed on probation under 44 CFR 59.24), where the action is no a critical action and the property is not located in a floodway, coastal high hazard area or LiMWA;
 (b) Financial assistance for minor repairs or improvements on one- to four-family properties that do not meet the thresholds for "substantial improvement" unde § 55.2(b)(12);
 □ (c) HUD or a recipient's actions involving the disposition of individual HUD or recipien held, one- to four-family properties;
☐ (d) HUD guarantees under the Loan Guarantee Recovery Fund Program (24 CFR part 573) where any new construction or rehabilitation financed by the existing loan or mortgage has been completed prior to the filing of an application under the program, and the refinancing will not allow further construction or rehabilitation, nor result in any physical impacts or changes except for routine maintenance;
 (e) The approval of financial assistance to lease units within an existing structure located within the floodplain, but only if;
(1) The structure is located outside the floodway or coastal high hazard area, and is in a community that is in the Regular Program of the NFIP and in good standing (i.e., not suspended from program eligibility or placed on probation under 44 CFR 59.24); and
(2) The project is not a critical action; and
(3) The entire structure is or will be fully insured or insured to the maximum
extent available under the NFIP for at least the term of the lease.
☑(f) Special projects for the purpose of improving efficiency of utilities or installing renewable energy that involve the repair, rehabilitation, modernization,
weatherization, or improvement of existing structures or infrastructure, do not meet
the thresholds for "substantial improvement" under § 55.2(b)(12), and do not include the installation of equipment below the FFRMS floodplain elevation.

7.

Based on the response, the review is in compliance with this section. Continue to the Worksheet Summary below.

☐ 5-Step Process is applicable per 55.14. Provide documentation of 5-Step Process. Select the applicable citation:
□ (a) HUD actions involving the disposition of HUD-acquired multifamily housing projects or "bulk sales" of HUD-acquired one- to four-family properties in communities that are in the Regular Program of the National Flood Insurance Program (NFIP) and in good standing (i.e., not suspended from program eligibility or placed on probation under 44 CFR 59.24).
□ (b)HUD's actions under the National Housing Act (12 U.S.C. 1701) for the purchase or refinancing of existing multifamily housing projects, hospitals, nursing homes, assisted living facilities, board and care facilities, and intermediate care facilities, in communities that are in good standing under the NFIP.
□ (c) HUD's or the recipient's actions under any HUD program involving the repair, rehabilitation, modernization, weatherization, or improvement of existing multifamily housing projects, hospitals, nursing homes, assisted living facilities, board and care facilities, intermediate care facilities, and one- to four-family properties, in communities that are in the Regular Program of the National Flood Insurance Program (NFIP) and are in good standing, provided that the number of units is not increased more than 20 percent, the action does not involve a conversion from nonresidential to residential land use, the action does not meet the thresholds for "substantial improvement" under § 55.2(b)(10), and the footprint of the structure and paved areas is not increased by more than 20 percent.
□ (d) HUD's (or the recipient's) actions under any HUD program involving the repair, rehabilitation, modernization, weatherization, or improvement of existing nonresidential buildings and structures, in communities that are in the Regular Program of the NFIP and are in good standing, provided that the action does not meet the thresholds for "substantial improvement" under § 55.2(b)(10) and that the footprint of the structure and paved areas is not increased by more than 20 percent
□ (e) HUD's or the recipient's actions under any HUD program involving the repair, rehabilitation, or replacement of existing nonstructural improvements including streets, curbs and gutters, where any increase of the total impervious surface area of the facility is de minimis. This provision does not include critical actions, levee systems, chemical storage facilities (including any tanks), wastewater facilities, or sewer lagoons.

Continue to Question 8. Mitigation.

 \boxtimes 8-Step Process applies.

Provide a completed 8-Step Process, including the early public notice and the final notice.

Continue to Question 8. Mitigation.

8. Mitigation

For the project to comply with this section, all adverse impacts must be mitigated. Explain in detail the measures that must be implemented to mitigate the impact or effect, including the timeline for implementation. Note: newly constructed and substantially improved structures within the FFRMS floodplain must be elevated to the FFRMS floodplain elevation or floodproofed, if applicable.

The project will further minimize potential impacts by requiring applicant contractors to implement appropriate best management practices ([BMPs] including proper site management, implementation and maintenance of erosion and sedimentation control measures, and soil stabilization) during construction activities. The project is in compliance with Executive Order 11988.

Which of the following if any mitigation/minimization measures have been identified for this project in the 8-Step or 5-Step Process? Select all that apply.

	Buyout and demolition or other supported clearance of floodplain structures
	Insurance purchased in excess of statutory requirement under the Flood Disaster
Pro	otection Act of 1973
	Permeable surfaces
	Natural landscape enhancements that maintain or restore natural hydrology
	Planting or restoring native plant species
	Bioswales
	Stormwater capture and reuse
	Green or vegetative roofs with drainage provisions
	Natural Resources Conservation Service conservation easements or similar easements
\boxtimes	Floodproofing of structures as allowable (e.g. non-residential floors)
	Elevating structures (including freeboard above the required base flood elevations)
	Levee or structural protection from flooding
	Channelizing or redefining the floodway or floodplain through a Letter of Map Revision (LOMR)

Based on the response, the review is in compliance with this section. Continue to the Worksheet Summary below.

Worksheet Summary

Compliance Determination

Provide a clear description of your determination and a synopsis of the information that it was based on, such as:

- FIRM panel numbers
- CISA data or maps
- Information on other data or tools used or accessed
- Names of all consulted parties and relevant consultation dates
- Names of plans or reports and relevant page numbers
- Any additional requirements specific to your region

Include all documentation supporting your findings in your submission to HUD

See below.		

Worksheet Summary for 2013 Version

Compliance Determination

Attach 'Floodplain Management Partner Worksheet' (OMB No. 2506-0177), FIRM map indicating project location, and summary of 8-step or 5-step decision making process if applicable.

Provide a clear description of your determination and a synopsis of the information that it was based on, such as:

- Map panel numbers and dates
- Names of all consulted parties and relevant consultation dates
- Names of plans or reports and relevant page numbers
- Any additional requirements specific to your region

An Advisory Base Flood Elevation (ABFE) map was developed by FEMA for this FIRM, which shows that the northwestern portion of the 1.9- acre project site is in the 100-year floodplain (Flood Zone AE); therefore an 8-Step Process is required.

Floodplain impacts associated with the project are limited to the installation of a purchase of land and the purchase and installation of a greenhouse for use as a chicken coop within .1469238 acres of the floodplain. The Puerto Rico Department of Housing (PRDOH)completed an eight-step process in order to comply with EO 11988. An Early notice published on 03/09/2024 and subsequent final notice published on 06/22/2024; no comments were received. The project will further minimize potential impacts by requiring applicant contractors to implement appropriate best management practices ([BMPs] including proper site management, implementation and maintenance of erosion and sedimentation control measures, and soil stabilization) during construction activities. The project is in compliance with Executive Order 11988.

PFIRMs in Puerto Rico were only developed for certain sections of the municipalities of Carolina, Canovanas, Loiza, San Juan and Trujillo Alto. The proposed project is located in the municipality of San Germán; However, the proposed project is not within an area where a PFIRM was developed. Therefore, PFIRM was not considered in the review.

HUD implemented new floodplain regulations under 89 FR 30850 effective June 24, 2024 which created the Federal Flood Risk Management Standard (FFRMS). The current project comprises non-critical actions that are within the FFRMS floodplain using the .2 Percent Flood Approach, therefore the project will be floodproofed in alignment with FEMA certification requirements post-construction and the 8-step process was completed.

Include all documentation supporting your findings in your submission to HUD

Click here to enter text.

→ If the RE/HUD agrees with this recommendation, the review is in compliance with this section. Continue to the Worksheet Summary below.

Worksheet Summary

Provide a full description of your determination and a synopsis of the information that it was based on, such as:

- Map panel numbers and dates
- Names of all consulted parties and relevant consultation dates
- Names of plans or reports and relevant page numbers
- Any additional requirements specific to your program or region

Include all documentation supporting your findings in your submission to HUD.

A review of the FEMA Flood Insurance Rate Map (FIRM), Community Panel 72000C1555J (effective date 11/18/2009), shows that the northwestern portion of the 1.9- acre project site is in the 100-year floodplain (Flood Zone AE).

An 8 or 5 Step Process is required.

Regarding EO 11988, based on the FEMA FIRM 72000C1555J (effective date 11/18/2009), the entire project site is located within the 100-year floodplain. Potential direct and indirect impacts resulting from the proposed action on the floodplain are anticipated to be the loss of 6,400 sq.ft. (0.1469238 acre) of the floodplain, the potential to indirectly disturb or alter water quality as a result of project inundation, and the potential to expose project occupants to risk associated with flooding. The project would result in minimal impacts and does not propose direct alteration of any drainages or surface water features in a manner that could alter flood flows within the project area. The project will further minimize potential impacts by requiring applicant contractors to implement appropriate best management practices (BMPs) (including proper site management, implementation and maintenance of erosion and sedimentation control measures, and soil stabilization) during construction activities. Further, the project does not include the construction of new structures for human occupancy and would not risk exposure of project occupants to risks associated with flooding.

No public comments were received during the 15-day public comment period applicable to the Early Floodplain Notice or the 8-day public comment period applicable to the Final Floodplain Notice. Based on the implementation of BMPs to reduce impacts to the floodplain, this section is in compliance with Executive Order 11988.

PUERTO RICO DEPARTMENT OF HOUSING PARQUE DEL QUINTO CENTENARIO, OLD SAN JUAN SAN JUAN, PUERTO RICO

<u>Procedure for Making Determination on Floodplain Management and Wetlands</u> <u>Eight Step Process</u>

The Puerto Rico Department of Housing (PRDOH) intends to use U.S. Department of Housing and Urban Development (HUD) - Community Development Block Grant (CDBG) funding to engage in improvements to install three modular greenhouse structures adapted for the purpose of housing chickens. The PR-RGRW-01294 project is proposed to take place at Carretera 102 KM 28.2 Barrio Maresua Abajo, San Germán, Puerto Rico 00683, 18.088430, -67.074102.

The proposed project includes the purchase of an approximate 1.9-acre parcel (Parcel Number 333-009-247-09) and the purchase and installation of a three modular greenhouse structures adapted for the purpose of housing chickens.

The greenhouses to be used as a chicken coop will total 6,400 square feet (sq ft) (0.1469238 acre) in size area (200 ft by 32 ft) and 10 feet in height. They will be connected into one structure, constructed in an inverse "U" shape with the largest greenhouse (Greenhouse / Coop 2) being 4096 sq. ft. (0.094032 acre), situated inside the northern parcel boundary. Greenhouse / Coop 1 will be a 1600 sq ft (0.036731 acre) addition attached to the western end and Greenhouse / Coop 3 will be a 704 sq. ft. (0.016162 acre) addition on its eastern end. The structures will be manufactured off-site and assembled on site, constructed erected on bare ground. The frames will be secured using poles that will be placed approximately 2 ft into the ground. Poles used to create the frame of the greenhouse will be spaced approximately 4 ft apart and poles used to create the door of the greenhouse will be spaced about 8 feet apart. The structure will have a gable roof and walls of the structure will be composed of wire or fence to allow water to flow freely through the structure while also keeping the birds in place. The greenhouse structures will be modified to house chickens and used to collect eggs from laying hens. The 6,400 sq. ft. greenhouse structure will be entirely within Zone AE, a Special Flood Hazard Area (SFHA).

Pursuant to Executive Orders (EOs) 11988 and 11990, the PRDOH has determined portions of this project be in the one-hundred-year floodplain. The EOs were enacted to "avoid to the extent possible the long- and short-term adverse impacts associated with the occupancy and modification of floodplains and to avoid direct or indirect support of floodplain development wherever there is a practicable alternative". Based on the FEMA FIRM 72000C1555J (effective date 11/18/2009), the project activities are within the 100-year floodplain.

Detailed below is a summary of the eight-step process and how the PRDOH has or will comply with EO 11988 and EO 11990, as the project site occurs within the 100-year floodplain.

Step 1- Determination of whether the proposed action is located within a 100-year

floodplain

Regarding EO 11988, based on the FEMA FIRM 72000C1555J (effective date 11/18/2009), the entire project site is located within the 100-year floodplain. Floodplain impacts are expected to be minimal as a result of this action as the project is limited to 0.1469238 acre and minimal ground disturbance will be required for installation of poles to secure the frame. The prefabricated frame will be installed on bare ground; therefore, water movement will not be completely restricted through the area. The walls of the structure will be composed of wire or fence to allow water to flow freely through the structure while also keeping the birds in place. Regarding EO 11990, the project area was determined to not include wetland areas.

Step 2- Early Notification and Involvement of the Public in the Decision-Making Process

The Re-grow PR Urban-Rural Agriculture Program, under the Puerto Rico Community Development Block Grant Program for Disaster Recovery (CDBG-DR) allocated funds to help shape and implement the future vision in communities that were affected by Hurricanes Irma and María.

Based on the program goals, it was determined for San Germán that this project, which includes the purchase of an approximate 1.9-acre parcel (Parcel Number 333-009-247-09), the purchase and installation of a three modular greenhouse structures adapted for the purpose of housing chickens would be beneficial to the surrounding community. For the improvements, the Municipality of San Germán and PRDOH notified the public of the proposed actions located within the 100-year floodplain through an Early Floodplain Notice in the local newspaper, *El Nueva Día*, on 09 March 2024 for purposes of eliciting public comments for consideration during this review.

Copies of the Early Floodplain Notice were sent to potentially interested parties, such as the Environmental Protection Agency, State Environmental Natural Resources Department, Puerto Rico Planning Board, Puerto Rico Department of Economic Development Commerce, Federal Emergency Management Agency, the National Oceanic and Atmospheric Administration, U.S. Department of Housing and Urban Development, Fish and Wildlife Service, the United States Department of Agriculture Natural Resource Conservation Service, the State Department of Transportation and Public Works. A copy of the Early Floodplain Notice has been included within the Environmental Review Record for this action. No comments were received during the 15-day public comment period applicable to the Early Floodplain Notice.

Step 3- Identification and Evaluation of Practicable Alternatives.

This project includes the purchase of an approximate 1.9-acre parcel (Parcel Number 333-009-247-09) and the purchase and installation of a three modular greenhouse structures adapted for the purpose of housing chickens. The project aims to establish a chicken farm and increase local agricultural production. In accordance with the Department of Housing and Urban Development guidelines, practical alternatives to locating the proposed action in a floodplain were identified and evaluated. These included the following alternatives:

- 1) Locating the actions outside of the floodplain; and
- 2) Impact of taking no action.

For each of these alternatives, various factors were considered including cost, feasibility, technology, hazard reduction, and environmental impacts. The evaluation of each alternative is summarized below.

Alternative 1

Locating the actions outside of the 100-year floodplain – The applicant would relocate the proposed 6,400 sq. ft. greenhouse structure from the northern portion of the parcel to the southern portion of the parcel, which is located outside of the 100- and 500-year floodplain. The benefit of this alternative would be no impacts to the floodplain. However, this alternative prevents the applicant from having full use of property for agricultural purposes and limits the total area of the greenhouse structure. In addition, this alternative would place the proposed greenhouse structure adapted for housing chickens close to existing residential development, which may cause nuisance to surrounding properties.

Alternative 2

No Action – Under the No Action Alternative, no floodplains would be impacted. The applicant would not receive federal funding to purchase an approximate 1.9-acre parcel (Parcel Number 333-009-247-09) and purchase and install three modular greenhouse structures adapted for the purpose of housing chickens. Consequently, the applicant may not be able to recover and continue agricultural production. Given the degree of need for greater agricultural capacity in Puerto Rico following Hurricanes Irma and María, the costs of foregoing the project would exceed the benefits.

Step 4- Potential Direct and Indirect Impact of the Proposed Action on the Floodplain and Wetlands

Potential direct and indirect impacts resulting from the proposed action on the floodplain are anticipated to be the loss of 6,400 sq ft (0.1469238 acre) of the floodplain, the potential to indirectly disturb or alter water quality as a result of project inundation, and the potential to expose project occupants (chickens) to risk associated with flooding. Wetlands are not located at the project site or in the project vicinity and are not anticipated to be impacted under this action.

The project would result in minimal impacts and does not propose direct alteration of any drainages or surface water features in a manner that could alter flood flows within the project area. The project will further minimize potential impacts by requiring applicant contractors to implement appropriate best management practices (BMPs) (including proper site management, implementation and maintenance of erosion and sedimentation control measures, and soil stabilization) during construction activities. Further, the project does not include the construction of new structures for human occupancy and would not risk exposure of project occupants to risks associated with flooding.

<u>Step 5- Minimization of Potential Adverse Impacts via Design or Modifications to the Proposed Actions</u>

The frame will be installed on bare ground and will not completely restrict water flow through the area. Ground disturbance will be limited to installation of poles to secure the frame. The walls of the structure will be constructed with cyclone fencing, or something similar, to allow water to flow freely through the structure. BMPs, such as proper site management, implementation and maintenance of erosion and sedimentation control measures, and soil stabilization will be followed to minimize potential impacts of runoff.

Step 6- Reevaluation of the Proposed Action

Although potential adverse impacts to the 100-year floodplain may be reduced by prohibiting any future construction or renovation within it, this option is not practical due to existing severe need within Puerto Rico for developing agricultural capacity and the costs and logistics prohibiting the re-establishment of entire agricultural businesses outside of the floodplain. With respect to wetlands and waters of the United States, the property does not include wetlands identified by the National Wetlands Inventory (NWI).

Based on a review of the practical alternatives and their implementation wherever possible, the proposed action of the PR-RGRW-01294 project is deemed to be the most appropriate and is selected as the final action. This determination is made on the basis of feasibility, cost, enhancement of quality of life, features for the community, land availability, and lack of impacts to wetlands.


Step 7- Publication of the Final Notice

In our reevaluation we have determined that there is no other practical alternative to the proposed actions. Therefore, a Final Floodplain Explanation Notice for the PR-RGRW-01294 project was published in the local newspapers in San Germán, Puerto Rico. This notice cites the reasons why the proposed actions must be located within the floodplain, a list of the alternatives considered, and the design modifications taken to minimize adverse impacts.

Step 8- Implementation of the Proposed Action

The proposed action is anticipated to begin in calendar year 2024.





aviso público

Aviso Preliminar y Revisión Pública de una Actividad Propues en un valle inundable de 100 años y un valle inundable de 500 años

> Pío Pío Farm's Corp PR-RGRW-01294

Para: Todas las partes interesadas, grupos e individuos

Este aviso notifica que el Departamento de la Vivienda de Puerto Rico (Vivienda, en adelante) ha determinado que la siguiente acción propuesta bajo el Programa Renacer Agrícola de Puerto Rico - Agricultura Urbana y Rural, Subvención en Bloque para el Desarrollo Comunitario - Recuperación ante Desastres (CDBG-DR), número de subvención B-17-DM-72-0001 y B-18-DP-72-0001, se encuentra en un valle inundable de 100 años y un valle inundable de 500 años Vivienda estará evaluando e identificando alternativas prácticas para realizar la acción propuesta y el impacto potencial en el valle inundable debido a la acción propuesta, según establecido por la Orden Ejecutiva 11988, de acuerdo con las regulaciones de HUD en 24 CFR 55.20 Subparte C - Procedimientos para tomar terminaciones sobre el manejo de llanuras aluviales y la protección de humedales. El provecto propuesto, PR-RGRW-01294, se encuentra dentro de un municipio que sufrió daños debido a los huracanes Irma y María, y está localizado en la carretera PR-102 km 28.2, barrio Maresúa Abajo, San Germán, PR 00683. El proyecto incluye la compra de una parcela de aproximadamente 1.9 acres y la compra e instalación de tres estructuras modulares de invernadero adaptadas para albergar pollos. Los invernaderos que se utilizarán como gallinero serán de 200 pies por 32 pies y 10 pies de altura para un área total de 6,400 pies cuadrados Los invernaderos se modificarán para albergar pollos y se utilizará para recoger los huevos de las gallinas ponedoras. La actividad propuesta está situada en un tipo de zona de inundación diversa, 0.14 acres están ubicados en un valle inundable de 100 años, zona de inundación AE y 0.01 acres están ubicados en un valle inundable de 500 años, zona de inundación X sombreada. El área del proyecto se puede encontrar en el mapa FIRM [panel 72000C1555], efectivo 18/11/2009], cómo se indica en el Centro de Servicios de Mapas de Inundaciones de FEMA en https://msc.fema.gov/portal/home.

Este aviso tiene tres propósitos principales. En primer lugar, las personas que puedan verse afectadas por las actividades en los valles inundables y aquellos que tengan interés en la protección del ambiente natural deben tener la oportunidad de expresar sus inquietudes y proveer información sobre estas áreas. Se exhorta a la comunidad a ofrecer ubicaciones alternas fuera de los valles inundables, métodos alternos para cumplir el mismo propósito del proyecto y métodos para minimizar y mitigar los impactos. Segundo, un programa adecuado de avisos públicos puede ser una herramienta importante para la educación pública. La divulgación de información sobre los valles inundables puede facilitar y mejorar los esfuerzos federales por reducir los riesgos e impactos asociados con la ocupación y alteración de estas zonas especiales. Tercero, como materia de justicia, cuando el gobierno federal determine participar en acciones ubicadas en los valles inundables, debe informárselo a quienes puedan ser expuestos a un riesgo mayor o similar al presente.

Vivienda considerará todos los comentarios recibidos en o antes de 24 de marzo de 2024. Pueden enviar los comentarios de forma impresa a la siguiente dirección: Departamento de la Vivienda de Puerto Rico, edificio Juan C. Cordero Dávila, 606 avenida Barbosa, Río Piedras, PR 00918-8461, Atención: Pedro de León-Rodríguez, Especialista en Permisos y Cumplimiento Ambiental, Una descripción completa del proyecto está disponible al público para revisión de 8:30 a.m. a 4:00 p.m. en el Departamento de la Vivienda de Puerto Rico, edificio Juan C. Cordero Dávila, 606 avenida Barbosa, Río Piedras, PR 00918. El número para obtener información es (787)274-2527 ext. 4320. Como alternativa, también pueden enviar los comentarios a Vivienda por medio electrónico a environmentcdbg@vivienda.pr.gov.

Fecha: 9 de marzo de 2024

cdo. William O. Rodríguez Rodríguez Secretario del Departamento de la Vivienda

public notice

Early Notice and Public Review of a Proposed Activity in a 100-Year Floodplain and 500-Year Floodplain

> Pío Pío Farm's Corp PR-RGRW-01294

To: All Interested Parties, Groups & Individuals

This is to give notice that the Puerto Rico Department of Housing (PRDOH) has determined that the following proposed action under the Community Development Block Grant – Disaster Recovery (CDBG-DR), Re-Grow Puerto Rico Urban-Rural Agriculture Program, Grant number 8-17-DM-72-0001 and B-18-DP-72-0001, is located in a 100-year floodplain and 500-year floodplain. PRDOH will be identifying and evaluating practicable alternatives to locating the action in the floodplain and the potential impacts on the floodplain from the proposed action, as required by Executive Order 11988, in accordance with HUD regulations at 24 CFR 55.20 Subpart C - Procedures for Making Determinations on Floodplain Management and Protection of Wetlands. The proposed project, PR-RGRW-01294, is within a municipality with structures damaged by Hurricanes Irma and María and it's located at PR-102 Road Km 28.2. Maresúa Abajo Ward, San Germán, PR 00683. The project includes the purchase of an approximate 1.9-acre parcel, and the purchase and installation of a three modular greenhouse structures adapted for the purpose of housing chickens. The greenhouses to be used as a chicken coop will be 200-feet by 32-feet and 10-feet in height for a total size area of 6,400 square feet. The greenhouse structures will be modified to house chickens and used to collect eggs from laying hens. The proposed activity is situated in a diverse flood zone type, 0.14 acres are located in a 100-year floodplain, flood zone AE and 0.01 acres are located in a 500-year floodplain, flood zone X shaded. The floodplains in the project area can be found at the FIRM Map [Panel 72000C1555], effective 11/18/2009], as indicated on the FEMA Flood Map Service Center at https://msc.fema.gov/portal/home.

There are three primary purposes for this notice. First, people who may be affected by activities in the floodplains and those who have an interest in the protection of the natural environment should be given an opportunity to express their concerns and provide information about these areas. Commenters are encouraged to offer alternative sites outside of the floodplains, alternative methods to serve the same project purpose, and methods to minimize and mitigate impacts. Second, an adequate public notice program can be an important public educational tool. The dissemination of information and request for public comment about the floodplains can facilitate and enhance Federal efforts to reduce the risks and impacts associated with the occupancy and modification of these special areas. Third, as a matter of fairness, when the Federal government determines it will participate in actions taking place in the floodplains, it must inform those who may be put at greater or continued risk.

PRDOH will consider all comments received on or before March 24, 2024. Written comments can be sent to the following address: Puerto Rico Department of Housing, 606 Barbosa Avenue, Juan C. Cordero Dávila Building, Río Piedras, PR 00918-8461. Attention: Pedro de León-Rodríguez, Permits and Environmental Compliance Specialist. A complete description of the project is available to the public for review from 8:30 am to 4:00 pm at the Puerto Rico Department of Housing, 606 Barbosa Avenue, Juan C. Cordero Dávila Building, Río Piedras, PR 00918. The number to get information is (787)274-2527 ext. 4320. In the alternative, comments may also be sent to PRDOH by email at environmentcdbg@vivienda.pr.gov.


Date: March 9, 2024

William O. Rodríguez Rodríguez, Esq. Secretary of the Department of Housing

Autorizado por la Oficina del Contralor Electoral OCE-SA-2023-00076

Authorized by the Office of the Flectoral Comptroller OCE-SA-2023-00076







Desde 1990 Make-A-Wish@ Puerto Rico realiza el deseo favorito de nuestros niños puertorriqueños, entre las edades de 2 1/2 años hasta 17, pacientes de alguna condición de salud que amenaza su vida, con el propósito de llevarles lo que la enfermedad les quita; Esperanza, Fortaleza y Alegría.

Oficina

T: 787-281-9474 F: 787-765-1945

Como referir a un niño(a)

T: 787-281-9474 ext. 223 fdelgado@pr.wish.org

Programa

T: 787-281-9474 ext. 223 de Voluntarios | fdelgado@pr.wish.org

Para hacer realidad un deseo envía tu donativo a nombre de:

Make-A-Wish Puerto Rico

PO BOX 193348 • SAN JUAN PR 00919-3348 www.puertorico.wish.org

Búscanos Make A Wish Puerto Rico





aviso público

Aviso Final y Explicación Pública de una Actividad Propuesta en un valle inundable de 100 años

> Plo Plo Farm's Corp PR-DCRW401294

Para: Todas las partes interesadas, grupos e individuos

Este aviso notifica que el Departamento de la Vivienda de Puerto Rico (Vivienda, en adelante) completó una evaluación según establece la Orden Ejecutiva 11988, de acuerdo con los reglamentos de HUD en 24 CFR 5520 Subparte C - Procedimientos para hacer con los regismentos de Proto en 24 de Producido Supprise o Protecumentos para la determinación es sobre el manejo del valle inundable y la protección de humerolales. La actividad está subvencionada con fondos del Programa Renacer Agricola de Puerto Rico - Agricultura Urbana y Rural, Subvención en Bloque para el Desarrollo Comunitario -Recuperación ante Desastres (CDBC-DR), número de subvención B-17-DM-72-0001 y B-I8-DP-72-0001. El proyecto propuesto, PR-RGRW-01294, está localizado en la carretera PR-102 Km 28.2, Bbarrio Maresúa Abajo, San Germán, Puerto Rico 00683. El proyecto propuesto consiste en la compra de una parcella de aproximadamente 19 acres y la compra e instalación de tres estructuras modulares de invernadero adaptadas con el propósito de albergar podos. Los invernaderos que se utilizarán como gallinero tendrán un área total de 6,400 pies cuadrados (0.1469238 acres). Las estructuras del invernadero se modificarin para albergair pellos y se utilizarin para recoger los huevos de las gallinas ponedoras. La estructura tendrá un techo a dos aguas y las paredes de la estructura estarán compuestas de alambre o cercado para permitir que el agua fluya libremente a través de la estructura y al mismo tiempo mantener a las aves en su lugar. La estructura del invernadero de 6,400 ples cuadrados estará completamente dentro de un valle inundable de 100 años, zona de inundación AE. El área del proyecto se puede encontrar en el mapa FIRM (panel 72000CISSS), efectivo 18/11/2009), como se indica en el Centro de Servicios de Mapas de Inundaciones de FEMA en https://msc.fema.gov/portal/horne.

Vivienda ha considerado las siguientes alternativas y medidas de mitigación a tomar para minimizar los impactos adversos y restaurar y presenar los valores naturales y beneficiosos (I) ubicar las acciones dentro del valle inundable, (Z) ubicar las acciones fuera del valle inundable, y (3) no tomar ninguna acción. Bajo la alternativa 2, no se producirían impactos en el valle inundable; sin embargo, esta alternativa impide que el solicitante tenga pleno uso de la propiedad para fines agrícolas, limita el área total de la estructura del invernadero y coloca la estructura del invernadero propuesta adaptada para albergar polos cerca del desarrollo residencial existente. De no tomar acción, no se producirian mpactos en el valle inundable; sin embargo, el solicitante no recibiría fondos federales para el proyecto y es posible que no pueda recuperar y continuar con la producción agrícola, Dado el grado de necesidad de una mayor capacidad agrícola en Puerto Rico. después de los huracanes irma y María, los costos de renunciar al proyecto excederían los besposse de los microtaries mis y want, als cisals de reminar a proyect de decederal de beneficios. El proyecto generaria impactos mínimos y no propone la alteración directa de ningún drenaje o característica de agua superficial de una manera que pueda alterar los flujos de inundación dentro del área del proyecto. El proyecto minimizará aún más los impactos potenciales al exigir a los contratistas solicitantes que implementen BMP apropiadas, incluída la gestión adecuada del sitio, la implementación y el mantenimiento. de medidas de control de erosión y sedimentación, y la estabilización del suelo, durante las actividades de construcción. Además, el proyecto no induye la construcción de nuevas estructuras para ocupación humana y no expondría a los ocupantes del proyecto a riesgos asociados con inundaciones.

Vivienda reevaluó las alternativas para construir en el valle inundable y determinó que no cuenta con alternativas prácticas. La documentación ambiental que evidencia el cumplimiento de los pasos 3 a 6 de la Orden Ejecutiva 11988, está disponible para inspección, revisión y reproducción de parte del público, de ser solicitado, en el horario y lugar indicado en el último párrafo sobre recibo de comentarios de este aviso.

Este aviso tiene tres propósitos principales. Primero, las personas que pueden verse afectadas por actividades en el valle inundable y aquellos que tengan interés en la protección del ambiente natural deben recibir la oportunidad de expresar sus inquietudes y proveer información sobre estas áreas. Segundo, un programa adecuado de avisos públicos puede ser una importante herramienta de educación pública. La divulgación de información y solicitud de comentarios sobre valles inundables puede facilitar y mejorar los esfuerzos federales para reducir los riesgos e impactos asociados con la ocupación y alteración de estas áreas especiales. Tercero, como materia de justicia, cuando el gobierno federal determine participar en acciones ubicadas en el valle inundable, debe informárselo a quienes puedan ser expuestos a un riesgo mayor o similar

Vivienda considerará todos los comentarios recibidos en o antes del 29 de junio de 2024. Pueden enviar los comentarios de forma impresa a la siguiente dirección: Departamento de la Vivienda de Puerto Rico, edificio Juan C. Cordero Dávila, 606 avenida Barbosa, Río Piedras, PR 00918-8461, Atención: Pedro De León Rodríguez, Especialista en Permisos y Cumplimiento Ambiental. Una descripción completa del proyecto está disponible al público para revisión de 8:30 a.m. a 4:00 p.m. en el Departamento de la Vivienda de Puerto Rico, edificio Juan C. Cordero Dávila, 606 avenida Barbosa, Rio Piedras, PR 00918. El número para obtener información es (787)274-2527 ext. 4320. Como alternativa, también pueden enviar los comentarios a Vivienda por medio electrónico a environmentodog@vivienda.pr.gov.

Fecha: 22 de junio de 2024

Lodo, William O. Rodriguez Rodriguez Secretario del Departamento de la Vivienda

Autorizado por la Oficina del Contralor Electoral OCE-5A-2023-00076

public notice

Final Notice and Public Explanation of a Proposed Activity in a 100-Year Floodolain

> Pio Pio Farm's Corp. PR-DCRW-01294

To: All Interested Parties, Croups & Individuals

This is to give notice that the Puerto Rico Department of Housing (PRDCH) has conducted an evaluation as required by the Executive Order 1988, in accordance with HUD regulations at 24 CFR 55.20 Subpart C - Procedures for Making Determinations on Floodplain Management and Wetlands Protection. The activity is funded under the Re-Grow PR Urban-Rural Agriculture Program, Community Development Block Crant - Disaster Recovery (CDBC-DR), Grant number B-17-DM-72-0001 and B-18-DP-73-0001. The proposed project, PR-RCRW-01294, is located at PR-V02 Road Km 28.2, Maresúa Abaio Ward, San Germán, PR 00683. The proposed project consists in the purchase of an approximate 19-acre parcel and the purchase and installation of a three modular greenhouse structures adapted for the purpose of housing chickens. The greenhouses to be used as a chicken coop will have a total size area of 6,400 square feet (0.1469238 acres). The greenhouse structures will be modified to house chickens and used to collect eggs from laying hens. The structure will have a gable roof and the walls of the structure will be composed of wire or fence to allow water to flow freely through the structure while also keeping the birds in place. The 6,400 square feet greenhouse structure will be entirely within a 100-year floodplain, flood zone AE. The floodplains in the project area can be found at the FIRM Map [Panel 72000CISSS], effective 10/18/2009], as indicated on the FEMA Flood Map Service Center at https://mscfema.gov/portal/home.

PADOH has considered the following alternatives and mitigation measures to be taken to minimize adverse impacts and to restore and preserve natural and beneficial values (I) locate the actions within of the floodplain, [2] locate the actions outside of the floodplain, and (3) take no action. Under alternative 2, no impacts to the floodplain would occur, however, this alternative prevents the applicant from having full use of property for agricultural purposes, limits the total area of the greenhouse structure, and places the proposed greenhouse structure adapted for housing chickens close to existing residential development. If no action is taken, no impacts to the floodglain would occur. however, the applicant would not receive federal funding for the project and may not be able to recover and continue agricultural production. Given the degree of need for greater agricultural capacity in Puerto Rico following Hurricanes Irma and Maria, the costs of foregoing the project would exceed the benefits. The project would result in minimal impacts and does not propose direct alteration of any drainages or surface water features in a manner that could alter flood flows within the project area as the structure will contain wire walls that water can flow freely through. The project will further minimize potential impacts by requiring applicant contractors to implement appropriate BMPs, including proper site management, implementation and maintenance of erosion and sedimentation control measures, and soil stabilization, during construction activities. Further, the project does not include the construction of new structures for human occupancy and would not risk exposure of project occupants to risks associated with

PRDOH has reevaluated the alternatives to building in the floodplain and has determined that it has no practicable alternative. Environmental files that document compliance with steps 3 through 6 of Executive Order 11988 are available for public inspection, review and copying upon request at the times and location delineated in the last paragraph of this notice for receipt of comments.

There are three primary purposes for this notice. First, people who may be affected by activities in the floodplain and those who have an interest in the protection of the natural environment should be given an opportunity to express their concerns and provide information about these areas. Second, an adequate public notice program can be an important public education tool. The dissemination of information and request for public comment about floodplains can facilitate and enhance Federal efforts to reduce the risks and impacts associated with the occupancy and modification of these special areas. Third, as a matter of fairness, when the Federal government determines it will participate in actions taking place in the floodplain, it must inform those who may be put at greater or continued risk

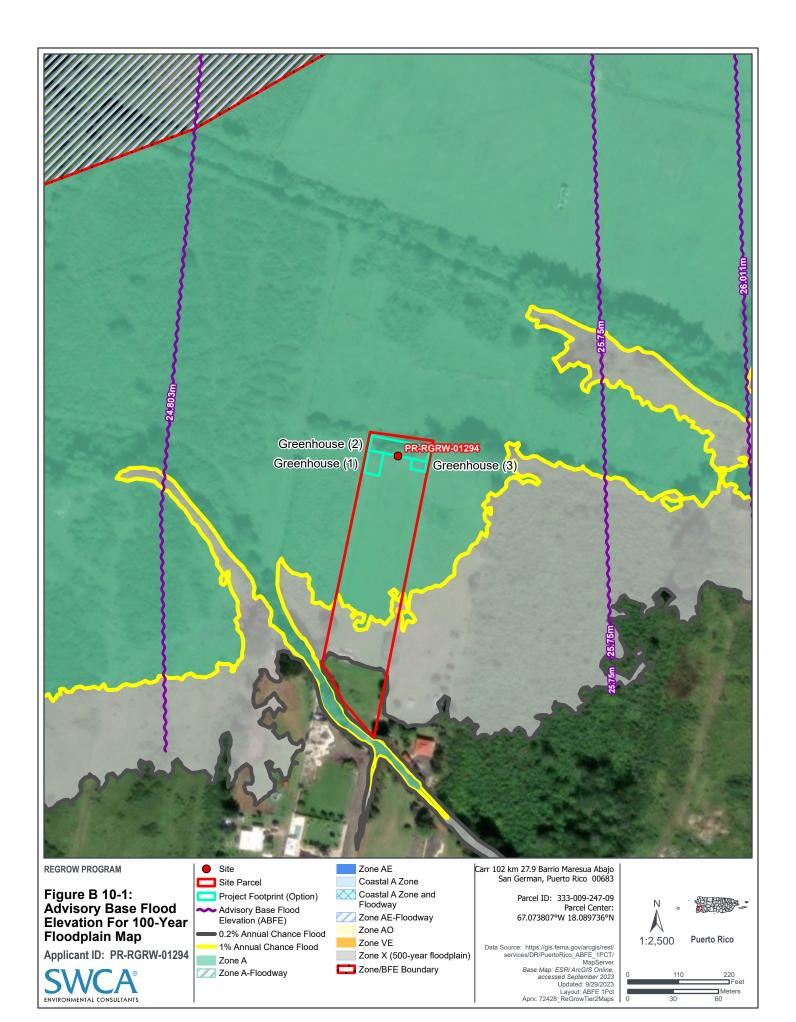
PRDOH will consider all comments received on or before June 29, 2024. Written comments can be sent to the following address: Puerto Rico Department of Housing, 606 Barbosa Avenue, Juan C. Cordero Dévila Building, Rio Piedras, PR 00918-846), Attention: Pedro De León Rodríguez, Permits and Environmental Compliance Specialist. A complete description of the project is available to the public for review from 8:30 am to 4:00 pm at the Puerto Rico Department of Housing, 606 Barbosa Avenue, Juan C. Cordero Dávilla Building, Río Piedras, PR 00918. The number to get information is (187)274-2527 ext. 4320. In the alternative, comments may also be sent to PROOH by email at environmentcdbg@vivienda.pr.gov.

Date: June 22, 2024

William O. Rodríquez Rodríquez, Esq. Secretary of the Department of Housing

> Authorized by the Office of the Bectoral Comptroller OCE-5A-2023-00076





Attachment 11 Historic Preservation Partner Worksheet and SHPO Consultation



U.S. DEPARTMENT OF HOUSING AND URBAN DEVELOPMENT

WASHINGTON, DC 20410-1000

This Worksheet was designed to be used by those "Partners" (including Public Housing Authorities, consultants, contractors, and nonprofits) who assist Responsible Entities and HUD in preparing environmental reviews, but legally cannot take full responsibilities for these reviews themselves. Responsible Entities and HUD should use the RE/HUD version of the Worksheet.

Historic Preservation (CEST and EA) - PARTNER

https://www.hudexchange.info/environmental-review/historic-preservation

Threshold

Is Section 106 review required for your project?

□ No, because a Programmatic Agreement states that all activities included in this project are exempt. (See the <u>PA Database</u> to find applicable PAs.)

Either provide the PA itself or a link to it here. Mark the applicable exemptions or include the text here:

Click here to enter text.

→ Continue to the Worksheet Summary.

□ No, because the project consists solely of activities included in a No Potential to Cause Effects memo or other determination [36 CFR 800.3(a)(1)].

Either provide the memo itself or a link to it here. Explain and justify the other determination here:

Click here to enter text.

→ Continue to the Worksheet Summary.

The Section 106 Process

After determining the need to do a Section 106 review, HUD or the RE will initiate consultation with regulatory and other interested parties, identify and evaluate historic properties, assess effects of the project on properties listed on or eligible for the National Register of Historic Places, and resolve any adverse effects through project design modifications or mitigation.

Step 1: Initiate consultation

Step 2: Identify and evaluate historic properties

Step 3: Assess effects of the project on historic properties

Step 4: Resolve any adverse effects

Only RE or HUD staff may initiate the Section 106 consultation process. Partner entities may gather information, including from SHPO records, identify and evaluate historic properties, and make initial assessments of effects of the project on properties listed in or eligible for the National Register of Historic Place. Partners should then provide their RE or HUD with all of their analysis and documentation so that they may initiate consultation.

Step 1 - Initiate Consultation

The following parties are entitled to participate in Section 106 reviews: Advisory Council on Historic Preservation; State Historic Preservation Officers (SHPOs); federally recognized Indian tribes/Tribal Historic Preservation Officers (THPOs); Native Hawaiian Organizations (NHOs); local governments; and project grantees. The general public and individuals and organizations with a demonstrated interest in a project may participate as consulting parties at the discretion of the RE or HUD official. Participation varies with the nature and scope of a project. Refer to HUD's website for guidance on consultation, including the required timeframes for response. Consultation should begin early to enable full consideration of preservation options.

Use the When To Consult With Tribes checklist within Notice CPD-12-006: Process for Tribal Consultation to determine if the RE or HUD should invite tribes to consult on a particular project. Use the <u>Tribal Directory Assessment Tool (TDAT)</u> to identify tribes that may have an interest in the area where the project is located. Note that only HUD or the RE may initiate consultation with Tribes. Partner entities may prepare a draft letter for the RE or HUD to use to initiate consultation with tribes, but may not send the letter themselves.

List all organizations and individuals that you believe may have an interest in the project here: PRDOH, SHPO, Applicant

 \rightarrow Continue to Step 2.

Step 2 - Identify and Evaluate Historic Properties

Provide a preliminary definition of the Area of Potential Effect (APE), either by entering the address(es) or providing a map depicting the APE. Attach an additional page if necessary.

As defined in 36 CFR §800.16(d), the area of potential effects (APE) is the geographic area or areas within which an undertaking may directly or indirectly cause changes in the character or use of historic properties if any such properties exist. Based on this definition and the nature and scope of the Undertaking, the Program has determined that the direct APE for this project is the location of the greenhouses and their bases plus a 15-meter horizontal buffer to allow for some variation in final placement during construction and the visual APE is the viewshed of the proposed project.

Gather information about known historic properties in the APE. Historic buildings, districts and archeological sites may have been identified in local, state, and national surveys and registers, local historic districts, municipal plans, town and county histories, and local history websites. If not already listed on the National Register of Historic Places, identified properties are then evaluated to see if they are eligible for the National Register. Refer to HUD's website for guidance on identifying and evaluating historic properties.

In the space below, list historic properties identified and evaluated in the APE.

Every historic property that may be affected by the project should be listed. For each historic property or district, include the National Register status, whether the SHPO has concurred with the finding, and whether information on the site is sensitive. Attach an additional page if necessary. See attached consultation for project area.

Provide the documentation (survey forms, Register nominations, concurrence(s) and/or objection(s), notes, and photos) that justify your National Register Status determination.

Was a survey of historic buildings and/or archeological sites done as part of the project?

If the APE contains previously unsurveyed buildings or structures over 50 years old, or there is a likely presence of previously unsurveyed archeological sites, a survey may be necessary. For Archeological surveys, refer to HP Fact Sheet #6, <u>Guidance on Archeological Investigations in HUD Projects</u>.

∀es → Provide survey(s) and report(s) and continue to Step 3.
 Additional notes:

Record reviews and research were conducted at the SHPO and the Instituto de Cultura Puertorriqueña (ICP) to determine if any archaeologically sensitive resources could be present within a 0.5-mile radius. In addition, a site visit was conducted on August 28, 2023.

 \square No \rightarrow Continue to Step 3.

Step 3 - Assess Effects of the Project on Historic Properties

Only properties that are listed on or eligible for the National Register of Historic Places receive further consideration under Section 106. Assess the effect(s) of the project by applying the Criteria of Adverse Effect. (36 CFR 800.5) Consider direct and indirect effects as applicable as per HUD guidance.

Choose one of the findings below to recommend to the RE or HUD.

Please note: this is a recommendation only. It is **not** the official finding, which will be made by the RE or HUD, but only your suggestion as a Partner entity.

Document reason for finding:

- \boxtimes No historic properties present.
- ☐ Historic properties present, but project will have no effect upon them.

☐ No Adverse Effect

Document reason for finding and provide any comments below.

Comments may include recommendations for mitigation, monitoring, a plan for unanticipated discoveries, etc.

Click here to enter text.

☐ Adverse Effect

Document reason for finding:

Copy and paste applicable Criteria into text box with summary and justification.

Criteria of Adverse Effect: 36 CFR 800.5]

Click here to enter text.

Provide any comments below:

Comments may include recommendations for avoidance, minimization, and/or mitigation.

Click here to enter text.

Remember to provide all documentation that justifies your National Register Status determination and recommendations along with this worksheet.



GOVERNMENT OF PUERTO RICO

STATE HISTORIC PRESERVATION OFFICE

Executive Director I Carlos A. Rubio-Cancela I carubio@prshpo.pr.gov

December 6, 2023

Lauren Bair Poche

HORNE 10000 Perkins Rowe, Suite 610, Bldg G Baton Rogue, LA 70810

SHPO: 12-01-23-01 PR-RGRW-01294 PIO PIO FARM'S, CORP. CARR. 102 KM. 28.2, BO. MARESUA ABAJO, SAN GERMAN, PUERTO RICO

Dear Ms. Poche,

Our Office has received and reviewed the above referenced project in accordance with 54 USC 306108 (commonly known as Section 106 of the National Historic Preservation Act, as amended) and 36 CFR Part 800: Protection of Historic Properties from the Advisory Council on Historic Preservation. The State Historic Preservation Officer (SHPO) is to advise and assist federal agencies and other responsible entities when identifying historic properties, assessing effects upon them, and considering alternatives to avoid or reduce the project's effects.

Our records support your finding of no historic properties affected within the project's area of potential effects.

Please note that should the Agency discover other historic properties at any point during project implementation, you should notify the SHPO immediately. If you have any questions concerning our comments, do not hesitate to contact our Office.

Sincerely,

Carlos A. Rubio-Cancela

State Historic Preservation Officer

arly affention

CARC/GMO/OEDJR





December 1, 2023

Carlos A. Rubio Cancela State Historic Preservation Officer Puerto Rico State Historic Preservation Office Cuartel de Ballajá (Tercer Piso) San Juan, PR 00902-3935

Puerto Rico Disaster Recovery, CDBG-DR Re-Grow PR Urban-Rural Agricultural (Re-Grow PR) Program

Section 106 NHPA Effect Determination Submittal: PR-RGRW-01294 – Pío Pío Farm's Corp – Carretera 102 KM 28.2 Barrio Maresua Abajo, San Germán, Puerto Rico – No Historic Properties Affected

Dear Architect Rubio Cancela,

In accordance with Section 106 of the National Historic Preservation Act and its implementing regulations, 36 CFR Part 800, HORNE is providing information for your review and requesting your concurrence regarding the above-referenced projects on behalf of the Puerto Rico Department of Housing (PRDOH). On February 9, 2018, an allocation of Community Development Block Grant - Disaster Recovery (CDBG-DR) funds was approved by the United States Department of Housing and Urban Development (HUD) under the Federal Register Volume 83, No. 28, 83 FR 5844, to assist the Commonwealth of Puerto Rico in meeting unmet needs in the wake of Hurricanes Irma and Maria. On August 14, 2018, an additional \$8.22 billion recovery allocation was allocated to Puerto Rico under the Federal Register Volume 83, No. 157, 83 FR 40314. With these funding allocations, the Puerto Rico Department of Housing (Housing) aims to lead a comprehensive and transparent recovery for the benefit of Puerto Rico residents.

On behalf of PRDOH and the subrecipient, the Puerto Rico Department of Agriculture, HORNE is submitting documentation for activities proposed by Pío Pío Farm's Corp located at Carretera 102 KM 28.2 Barrio Maresua Abajo, in the municipality of San Germán. The undertaking for this project includes the purchase of an approximate 1.9-acre parcel (Parcel Number 333-009-247-09), the purchase and installation of three modular greenhouse structures adapted for the purpose of housing chickens, and the purchase of associated agricultural equipment (i.e., portable machines, pumps, and sprayers). The greenhouse / coop will primarily be constructed off-site and delivered to the project site for minor assembly and installation. The project will have some minor ground disturbance for the installation of the support poles for the new structure. No vegetation clearing, pruning, or tree clearing is required for construction. Utility connections will be made through above-ground connections.



Based on the submitted documentation, the Program requests a concurrence that a finding of no historic properties affected is appropriate for this proposed project.

Please contact me by email at lauren.poche@horne.com or phone at 225-405-7676 with any questions or concerns.

Kindest regards,

James B. Pocke

Lauren Bair Poche, M.A.

Architectural Historian, EHP Senior Manager

Attachments

PUERTO RICO 2017 DISASTER RECOVERY, CDBG-DR PROGRAM REGROW PUERTO RICO PROGRAM Section 106 NHPA Effect Determination	GOVERNMENT OF PUERTO RICO
Applicant: Pío Pío Farm's Corp	,
Case ID: PR-RGRW-01294	City: San Germán

Project Location: Carretera 102 KM 28.2 Barrio M	arosua Abaio San Corman PP 00483	
· ·		
Project Coordinates: (as provided by applicant	during field visit)	
Greenhouse / Chicken Coop 1: 18.089694, -67.0	Greenhouse / Chicken Coop 1: 18.089694, -67.073957	
Greenhouse / Chicken Coop 2: 18.089779, -67.073798		
Greenhouse / Chicken Coop 3: 18.08968, -67.073678		
TPID (Número de Catastro): 333-009-247-09		
Type of Undertaking:		
☐ Substantial Repair/Improvements		
Construction Date (AH est.):	Property Size (acres): 1.9 acres total	
Stable: ca. 2018	Greenhouse 1: 0.036731 acres (1600 sq. ft.)	
	Greenhouse 2: 0.094032 acres (4096 sq. ft.)	
	Greenhouse 3: 0.016162 acres (704 sq. ft.)	

SOI-Qualified Architect/Architectural Historian: Erin Edwards, M.P.S.
Date Reviewed: October 17, 2023
SOI-Qualified Archaeologist: Heath Anderson, Ph.D.
Date Reviewed: October 18, 2023

In compliance with Section 106 of the National Historic Preservation Act (NHPA), the Program is responsible for identifying historic properties listed in the NRHP and any properties not listed that would be considered eligible for listing that are located within the geographic area of potential effects (APE) of the proposed project and assessing the potential effects of its undertakings on these historic properties.

Project Description (Undertaking)

The proposed project includes the potential purchase of an approximate 1.9-acre parcel (Parcel Number 333-009-247-09), the purchase and installation of three modular greenhouse structures adapted for the purpose of housing chickens, and the purchase of associated agricultural equipment (i.e., portable machines, pumps, and sprayers).

The greenhouses to be used as a chicken coop will total 6,400 square feet (ft) in area and 10 feet in height. They will be connected into one structure, constructed in an inverse "U" shape with the largest (Greenhouse / Coop 2) being 4096 sq. ft. (0.094032 acre), situated inside the northern parcel boundary. Greenhouse / Coop 1 will be a 1600 sq. ft. (0.036731 acre) addition attached to the western end and Greenhouse / Coop 3 will be a 704 sq. ft. (0.016162 acre) addition on its eastern end. The structures will be manufactured off-site and assembled on site, erected on bare ground. The frames will be secured using poles that will be placed approximately 2 ft into the ground. Poles used to create its frame will be spaced approximately 4 ft apart and poles used to create its door will be spaced about 8 feet

PUERTO RICO 2017 DISASTER RECOVERY, CDBG-DR PROGRAM	
REGROW PUERTO RICO PROGRAM	GOVERNMENT OF PUERTO RICO DEPARTMENT OF HOUSING
Section 106 NHPA Effect Determination	
Applicant: Pío Pío Farm's Corp	
Case ID: PR-RGRW-01294	City: San Germán

apart. The greenhouse structures will be modified to house chickens and used to collect eggs from laying hens.

Electricity for the project will be provided by solar panels that will be installed on bare ground. The solar panels will be purchased with private funding and are not included in the Applicant's Intended Use of Grant Funds application. Electricity from the solar panels will be provided through an above-ground connection. Water for the project will be provided by Puerto Rico Aqueduct and Sewers Authority (PRASA). Water from PRASA will be provided through an above-ground connection. No underground connections are required for the proposed project.

The greenhouse / coop will primarily be constructed off-site and delivered to the project site for minor assembly and installation. The project will have some minor ground disturbance for the installation of the poles for the new structure. No vegetation clearing, pruning, or tree clearing is required for construction.

Area of Potential Effects

As defined in 36 CFR §800.16(d), the area of potential effects (APE) is the geographic area or areas within which an undertaking may directly or indirectly cause changes in the character or use of historic properties if any such properties exist. Based on this definition and the nature and scope of the Undertaking, the Program has determined that the direct APE for this project is the location of the greenhouses and their bases plus a 15-meter horizontal buffer to allow for some variation in final placement during construction and the visual APE is the viewshed of the proposed project.

Identification of Historic Properties - Archaeology

Existing information on previously identified historic properties has been reviewed to determine if any such properties are located within the APE of this undertaking. The review of this existing information by a Program contracted archaeologist meeting the Secretary of the Interior's Professional Qualification Standards (36 CFR Part 61) who searched the records at the SHPO and the Instituto de Cultura Puertorriqueña which shows that there are no reported archaeological materials or significant cultural properties within a half-mile (mi) radius of the project location. Three archaeological evaluations have been conducted within the 0.5 mi review radius with no cultural resources found. ICP/CAT-SG-05-07-05 was a Phase IA/IB survey carried out 0.13 mi east of the project area in 2005, in support of a residential construction project. No archaeological material was located, and the project was recommended to proceed. ICP/CAT-SG-03-06-01 was a Phase IA/IB survey carried out

PUERTO RICO 2017 DISASTER RECOVERY, CDBG-DR PROGRAM
REGROW PUERTO RICO PROGRAM
Section 106 NHPA Effect Determination

Applicant: Pío Pío Farm's Corp

Case ID: PR-RGRW-01294

City: San Germán

0.30 mi north of the project area in 2003, in support of sewer system and pumping station construction. No archaeological material was located, and the project was recommended to proceed. ICP/CAT-SG-00-03-07 was a Phase IA desktop review carried out 0.33 mi northeast of the project area in 2000, in support of a residential construction project. No previously recorded archaeological sites were found in archival records and the project was recommended to proceed.

The proposed project is located in the southwest portion of the island in a flat, mainly rural area at an elevation of 25 feet (ft; 8.0 meters [m]) above mean sea level. Per the USGS/NRCS Web Soil Survey, the project area crosses one mapped soil series: CoA (Coloso clay, 0 to 2 percent slopes, occasionally flooded). The project area APE is in the southwest portion of Municipio San Germán. The general project area is located on a broad, flat floodplain shared by several large rivers that has been extensively cleared of most forest vegetation to facilitate farming. The closest freshwater source is an unnamed, intermittent drainage located 0.09 mile (mi; 0.14 kilometers [km]) south of the project area that is tributary to the Río Viejo. The west coast is approximately 8.2 mi (13.2 km) from the project area.

Identification of Historic Properties - Architecture

Existing information on previously identified historic properties has been reviewed to determine if any such properties are located within the APE of this undertaking. The review of this existing information, by a Program contracted Historic Preservation Specialist meeting the Secretary of the Interior's Professional Qualification Standards (36 CFR Part 61) shows that the project area is not within the boundaries of a National Register of Historic Places (NRHP)-eligible or listed Traditional Urban Center or Historic District. There have been no Section 106 surveys withing the 0.50-mile review area, but there are three ICP surveys: ICP/CAT-SG-05-07-05, ICP/CAT-SG-00-03-07, and ICP/CAT-SG-03-06-01. Please see the archaeological section for a description of those surveys.

The project area is in a mainly rural area of San German, in the southwest part of Sabana Eneas Barrio, with a cluster of residential homes to the south. The area is surrounded by tropical vegetation and farms and is on relatively flat land. The project area is approximately 1.75-miles to the west of the San German Historic District but is not visible from the Historic District. Historic aerials from NETR Online (https://www.historicaerials.com) have only one aerial from 1975, and that aerial shows no buildings in the project area; and the project area is entirely agricultural fields. The first aerial that the property appears on is

PUERTO RICO 2017 DISASTER RECOVERY, CDBG-DR PROGRAM	
ReGrow Puerto Rico Program	GOVERNMENT OF PUERTO RICO
Section 106 NHPA Effect Determination	
Applicant: Pío Pío Farm's Corp	,
Case ID: PR-RGRW-01294	City: San Germán

Google Earth from 2004. Up until 1993, there were no buildings in the area. The house of the neighbor directly to the south does not appear until 1993, as well. As the project site is in a mainly rural area, surrounded by vegetation and other farms that appear to be a similar age as the applicant's farm, the project site is not visible from any historic neighboring property in the area.

Determination

The following historic properties have been identified within the APE:

- Direct Effect:
 - None
- Indirect Effect:
 - o None

Based on the results of our historic property identification efforts, the Program has determined that project actions will not affect historic properties that compose the Area of Potential Effect. The project area is not within or adjacent to the boundaries of a National Register of Historic Places (NRHP)-eligible or listed historic district or Traditional Urban Center. There are no reported archaeological materials or significant cultural properties within a half-mile radius of the proposed project location. No known archaeological sites or NRHP listed/eligible historic properties are within or adjacent to the property or the parcel in which the Area of Potential Effect of case PR-RGRW-01294 is located. The closest freshwater body is approximately 0.09 mi (0.14 km) of the project area. The total size of the proposed project activities is very small (0.1469238 acres / 6,400 sq. ft.) and construction of private roads / residential structures / agricultural infrastructure has previously impacted the surrounding terrain. Therefore, no historic properties will be affected by the proposed project.

PUERTO RICO 2017 DISASTER RECOVERY, CDBG-DR PROGRAM	
REGROW PUERTO RICO PROGRAM	GOVERNMENT OF PUERTO RICO
Section 106 NHPA Effect Determination	
Applicant: Pío Pío Farm's Corp	,
Case ID: PR-RGRW-01294	City: San Germán

Recommendation (Please keep on same page as SHPO Staff Section)

The Puerto Rico Department of Housing requests that the Puerto Rico SHPO concur that th
following determination is appropriate for the undertaking (Choose One):

☑ No Historic Properties Affected	
□ No Adverse Effect	
Condition (if applicable):	
☐ Adverse Effect	
Proposed Resolution (if appliable)	

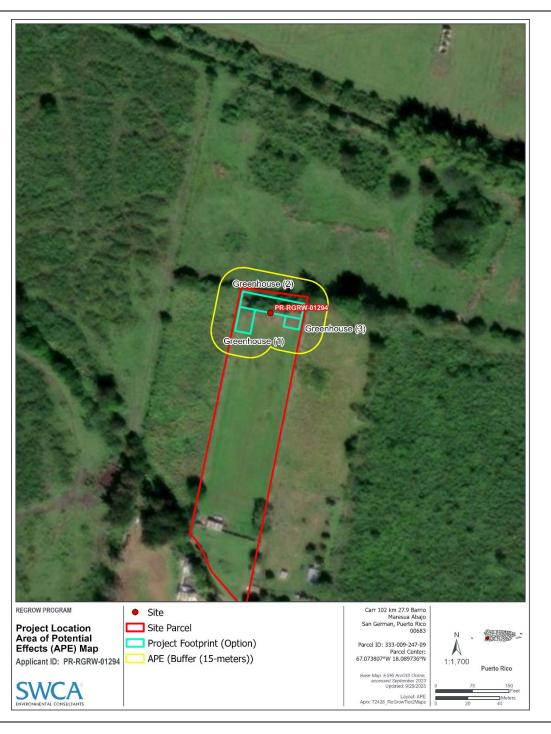
This Section is to be Completed by SHPO Staff Only

initiation is to be completed by oil a citation	. •/
The Puerto Rico State Historic Preservation Office has reviewed and:	d the above information
□ Concurs with the information provided.	
□ Does not concur with the information provided.	
Comments:	
Carlos Rubio-Cancela State Historic Preservation Officer	Date:



Case ID: PR-RGRW-01294 City: San Germán

Project (Parcel) Location – Area of Potential Effect Map (Aerial)





Case ID: PR-RGRW-01294 City: San Germán

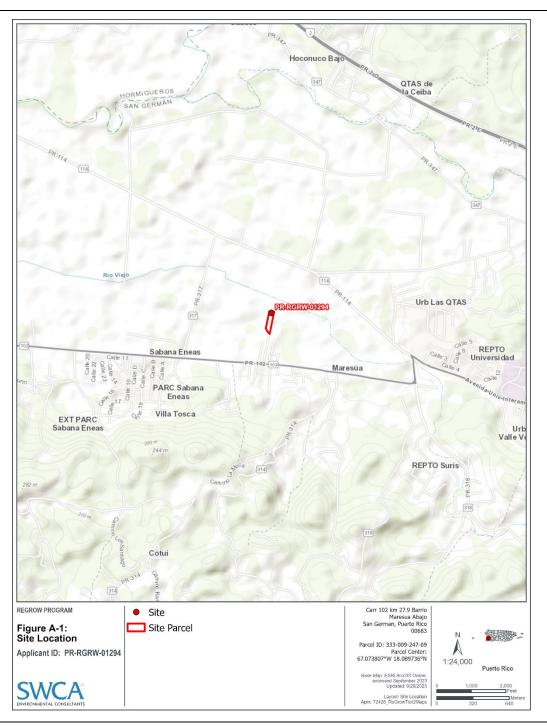
Project (Parcel) Location - Aerial Map





Case ID: PR-RGRW-01294 City: San Germán

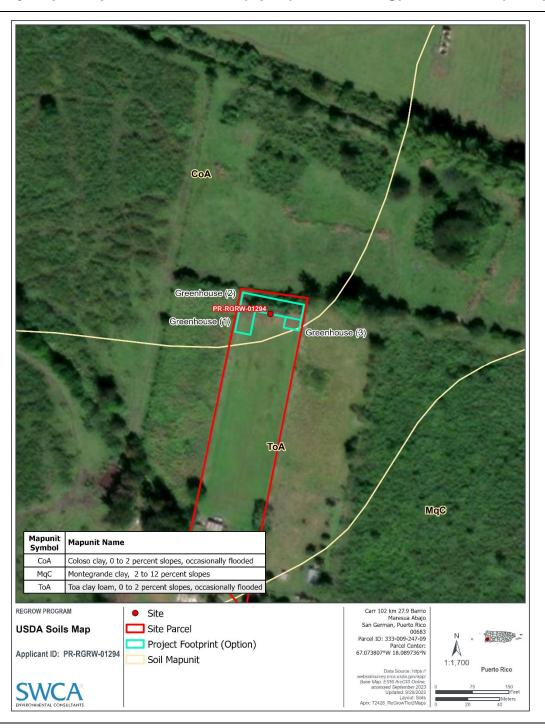
Project (Parcel) Location - USGS Topographic Map





Case ID: PR-RGRW-01294 City: San Germán

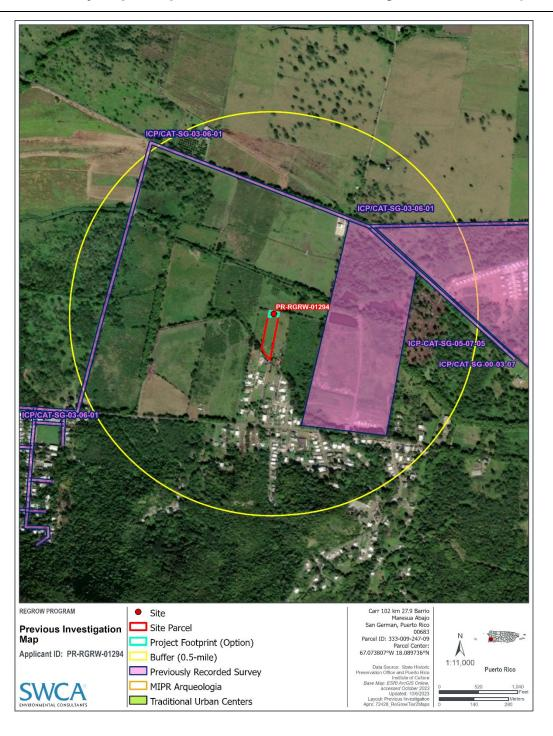
Project (Parcel) Location – Soils Map (Only if Archaeology Review is Required)





Case ID: PR-RGRW-01294 City: San Germán

Project (Parcel) Location with Previous Investigations - Aerial Map



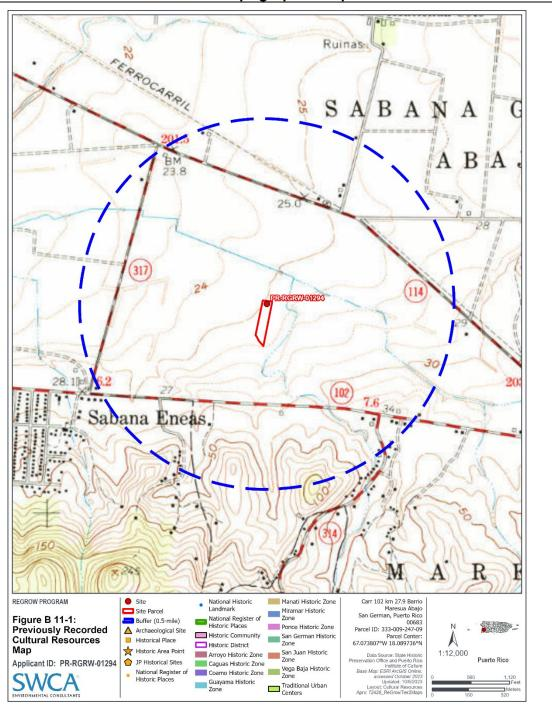
Section 106 NHPA Effect Determination



Applicant: Pío Pío Farm's Corp

Case ID: PR-RGRW-01294 City: San Germán

Project (Parcel) Location with Previously Recorded Cultural Resources USGS Topographic Map





Applicant: Pío Pío Farm's Corp

Case ID: PR-RGRW-01294 City: San Germán





Applicant: Pío Pío Farm's Corp

Case ID: PR-RGRW-01294 City: San Germán

Photo #: Date: 01 08/22/2023

Photo Direction: North

Description:

This picture is an overview taken from the center of the site location for a greenhouse shaped as an "U": the northern section will be 128x32x10 ft, the eastern section will be 22x32x10 ft, and the western section will be 50x32x10 ft. The picture shows the area's vegetation.



Photo #: Date: 02 08/22/ 2023

Photo Direction: East

Description:

This picture is an overview taken from the center of the site location for a greenhouse shaped as a "U": the northern section will be 128x32x10 ft, the eastern section will be 22x32x10 ft, and the western section will be 50x32x10 ft, it shows the area's vegetation.





Applicant: Pío Pío Farm's Corp

Case ID: PR-RGRW-01294 City: San Germán

Photo #: Date: 08/22/ 2023

Photo Direction: South

Description:

This picture is an overview taken from the center of the site location for a greenhouse shaped as a "U": the northern section will be 128x32x10 ft, the eastern section will be 22x32x10 ft, and the western section will be 50x32x10 ft, it shows the area's vegetation and the residential buildings in the far background.



Photo #: Date: 08/22/ 2023

Photo Direction: West

Description:

This picture is an overview taken from the center of the site location for a greenhouse shaped as a "U": the northern section will be 128x32x10 ft, the eastern section will be 22x32x10 ft, and the western section will be 50x32x10 ft, it shows the area's vegetation.





Applicant: Pío Pío Farm's Corp

Case ID: PR-RGRW-01294 City: San Germán

 Photo #:
 Date:

 05
 08/22/2023

Photo Direction: West

Description:

The applicant leased the property with the horse corral shown in the picture, but the applicant plans to remove it because it is unstable and risky for the chickens that are going to be placed on the property.





October 20, 2022

Arch. Carlos A. Rubio Cancela

Executive Director State Historic Preservation Officer Cuartel de Ballajá Bldg. San Juan, Puerto Rico

Re: Authorization to Submit Documents

Dear Arch. Rubio Cancela:

The U.S. Department of Housing (HUD) approved the allocations of Community Development Block Grant (CDBG-DR) funds on February 9, 2018. It also approved the allocation of Community Development Block Grant Mitigation (CDBG-MIT) funds on January 27, 2020. The purpose of these allocations is to address unsatisfied needs as a result of Hurricanes Irma and Maria in September 2017; and to carry out strategic and high-impact activities to mitigate disaster risks and reduce future losses.

To comply with the environmental requirements established by HUD, the Department of Housing of Puerto Rico (PRDOH) contracted Horne Federal LLC to provide environmental registry review services, among others, that will support the objectives of the agenda for both CDBG-DR and CDBG -MIT Programs.

In line to expedite the processes, Horne Federal LLC, is authorized to submit to the State Historic Preservation Officer, documentation of projects related to both the CDBG-DR and CDBG-MIT on behalf of PRDOH.

Cordially,

Juan C Pérez Bofill, P.E. M.Eng Director of Disaster Recovery CDBG DR-MIT

Attachment 12 Sole Source Aquifer Worksheet and Map



U.S. DEPARTMENT OF HOUSING AND URBAN DEVELOPMENT

WASHINGTON, DC 20410-1000

This Worksheet was designed to be used by those "Partners" (including Public Housing Authorities, consultants, contractors, and nonprofits) who assist Responsible Entities and HUD in preparing environmental reviews, but legally cannot take full responsibilities for these reviews themselves. Responsible Entities and HUD should use the RE/HUD version of the Worksheet.

Sole Source Aguifers (CEST and EA) - PARTNER

•	or o
<u>ht</u>	tps://www.hudexchange.info/environmental-review/sole-source-aquifers
1.	Is the project located on a sole source aquifer (SSA)¹? ⊠No → If the RE/HUD agrees with this recommendation, the review is in compliance with this section. Continue to the Worksheet Summary below. Provide documentation used to make your determination, such as a map of your project or jurisdiction in relation to the nearest SSA.
	\Box Yes \rightarrow Continue to Question 2.
2.	Does the project consist solely of acquisition, leasing, or rehabilitation of an existing building(s)? \Box Yes \Rightarrow The review is in compliance with this section. Continue to the Worksheet Summary below.
	\square No \rightarrow Continue to Question 3.
3.	Does your region have a memorandum of understanding (MOU) or other working agreement with EPA for HUD projects impacting a sole source aquifer? Contact your Field or Regional Environmental Officer or visit the HUD webpage at the link above to determine if an MOU or agreement exists in your area. □Yes → Continue to Question 4.
	\square No \rightarrow Continue to Question 5.
4.	Does your MOU or working agreement exclude your project from further review? □Yes → If the RE/HUD agrees with this recommendation, the review is in compliance with this section. Continue to the Worksheet Summary below. Provide documentation used to make your determination and document where your project fits within the MOU or agreement.
	\square No \rightarrow Continue to Question 5.
_	NAVIII the proposed preject conteminate the equifor and erects a significant beyond to public beeith?

^{5.} Will the proposed project contaminate the aquifer and create a significant hazard to public health? Consult with your Regional EPA Office. Your consultation request should include detailed information about your proposed project and its relationship to the aquifer and associated streamflow source area.

¹ A sole source aquifer is defined as an aquifer that supplies at least 50 percent of the drinking water consumed in the area overlying the aquifer. This includes streamflow source areas, which are upstream areas of losing streams that flow into the recharge area.

EPA will also want to know about water, storm water and waste water at the proposed project. Follow your MOU or working agreement or contact your Regional EPA office for specific information you may need to provide. EPA may request additional information if impacts to the aquifer are questionable after this information is submitted for review.

- \square No \Rightarrow If the RE/HUD agrees with this recommendation, the review is in compliance with this section. Continue to the Worksheet Summary below. Provide your correspondence with the EPA and all documents used to make your determination.
- ☐Yes → The RE/HUD will work with EPA to develop mitigation measures. If mitigation measures are approved, attach correspondence with EPA and include the mitigation measures in your environmental review documents and project contracts. If EPA determines that the project continues to pose a significant risk to the aquifer, federal financial assistance must be denied. Continue to Question 6.

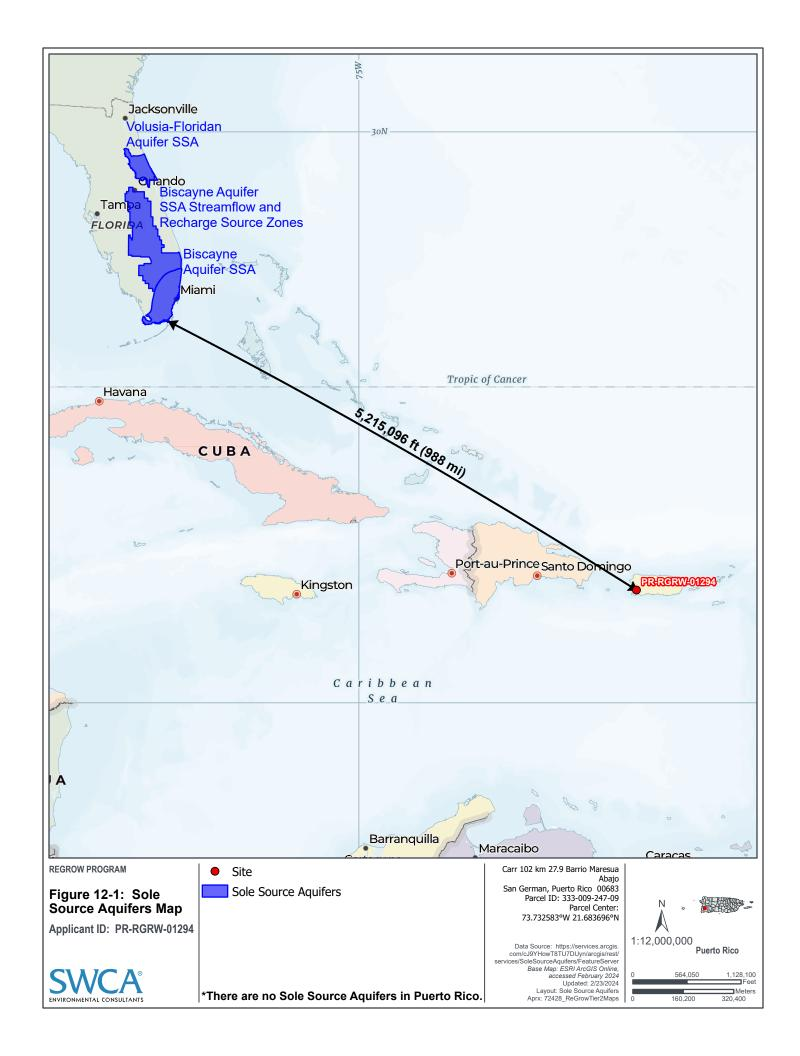
Worksheet Summary

Provide a full description of your determination and a synopsis of the information that it was based on, such as:

- Map panel numbers and dates
- Names of all consulted parties and relevant consultation dates
- Names of plans or reports and relevant page numbers
- Any additional requirements specific to your program or region

Include all documentation supporting your findings in your submission to HUD.

According to the USEPA's Source Water Protection, Sole Source Aquifer Protection Program, there are no sole source aquifers in Puerto Rico.



Attachment 13 Wetlands Protection Partner Worksheet and Map



U.S. DEPARTMENT OF HOUSING AND URBAN DEVELOPMENT

WASHINGTON, DC 20410-1000

This Worksheet was designed to be used by those "Partners" (including Public Housing Authorities, consultants, contractors, and nonprofits) who assist Responsible Entities and HUD in preparing environmental reviews, but legally cannot take full responsibilities for these reviews themselves. Responsible Entities and HUD should use the RE/HUD version of the Worksheet.

Wetlands (CEST and EA) - Partner

https://www.hudexchange.info/environmental-review/wetlands-protection

1.	Does this project involve new construction as defined in Executive Order 11990, expansion of a building's footprint, or ground disturbance?	
	The term "new construction" includes draining, dredging, channelizing, filling, diking, impounding, and related activities and construction of any any structures or facilities.	
	\square No \Rightarrow If the RE/HUD agrees with this recommendation, the review is in compliance with this section. Continue to the Worksheet Summary below.	
2.	Will the new construction or other ground disturbance impact a wetland as defined in E.O. 11990?	
	\boxtimes No \Rightarrow If the RE/HUD agrees with this recommendation, the review is in compliance with this section. Continue to the Worksheet Summary below. Provide a map or any other relevant documentation to explain your determination.	
	\square Yes \rightarrow Work with HUD or the RE to assist with the 8-Step Process. Continue to Question 3.	
3.	. Does Section 55.12 state that the 8-Step Process is not required?	
	☐ No, the 8-Step Process applies. This project will require mitigation and may require elevating structure or structures. See the link to the HUD Exchange above for information on HUD's elevation requirements.	
	→ Work with the RE/HUD to assist with the 8-Step Process. Continue to Worksheet Summary.	
	☐ 5-Step Process is applicable per 55.12(a). Provide the applicable citation at 24 CFR 55.12(a) here. Click here to enter text.	
	ightarrow Work with the RE/HUD to assist with the 5-Step Process. This project may require mitigation or alternations. Continue to Worksheet Summary.	
	□ 8-Step Process is inapplicable per 55.12(b). Provide the applicable citation at 24 CFR 55.12(b) here. Click here to enter text.	

- → If the RE/HUD agrees with this recommendation, the review is in compliance with this section. Continue to Worksheet Summary.
- ☐ 8-Step Process is inapplicable per 55.12(c).

Provide the applicable citation at 24 CFR 55.12(c) here.

Click here to enter text.

→ If the RE/HUD agrees with this recommendation, the review is in compliance with this section. Continue to Worksheet Summary.

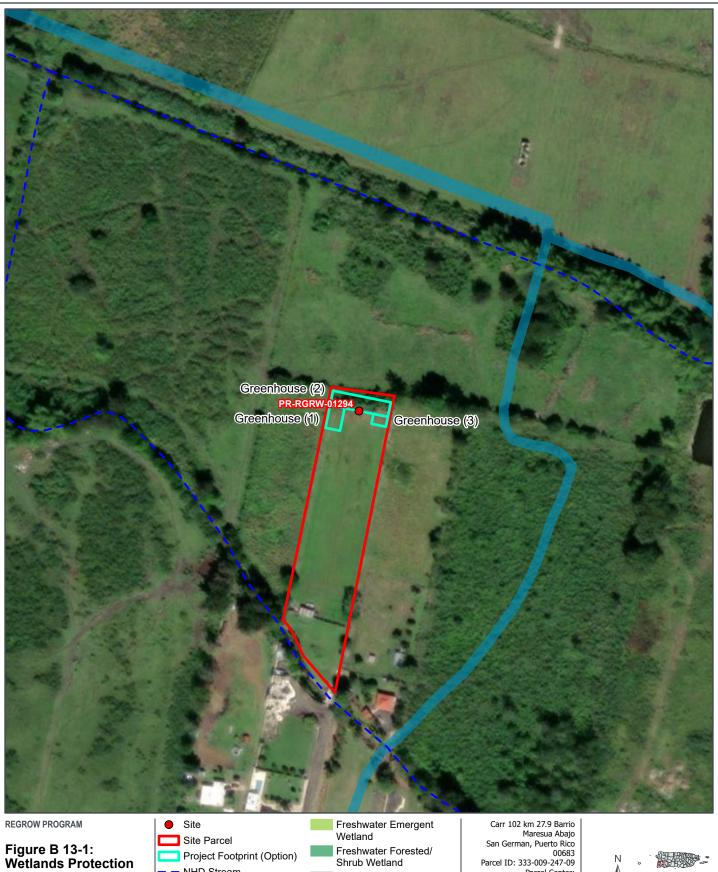
Worksheet Summary

Provide a full description of your determination and a synopsis of the information that it was based on, such as:

- Map panel numbers and dates
- Names of all consulted parties and relevant consultation dates
- Names of plans or reports and relevant page numbers
- Any additional requirements specific to your program or region

Include all documentation supporting your findings in your submission to HUD.

The project site was reviewed for wetlands using the USFWS Wetland Inventory Mapper and a visual confirmation during the field site inspection. No wetlands were determined to be present on site. No further evaluation is required. The project is in compliance with Executive Order 11990.



Applicant ID: PR-RGRW-01294



NHD Stream

Estuarine and Marine Deepwater

Estuarine and Marine Wetland


Freshwater Forested/ Shrub Wetland

Freshwater Pond Lake

Riverine

Parcel ID: 333-009-247-09 Parcel Center: 67.073807°W 18.089736°N

Data Source: https:// apps.nationalmap.gov/downloader/#/ https://www.fws.gov/program/national-wetlands-inventory/data-download Base Map: ESRI ArcGIS Online, accessed September 2023 Updated: 9/29/2023 Layout: Wetlands Protection



Meters 60

Attachment 14 Wild and Scenic Rivers Partner Worksheet and Wild and Scenic Rivers Map

Wild and Scenic Rivers (CEST and EA) – PARTNER

This Worksheet was designed to be used by those "Partners" (including Public Housing Authorities, consultants, contractors, and nonprofits) who assist Responsible Entities and HUD in preparing environmental reviews, but legally cannot take full responsibilities for these reviews themselves. Responsible Entities and HUD should use the RE/HUD version of the Worksheet.

General requirements	Legislation	Regulation		
The Wild and Scenic Rivers Act	The Wild and Scenic Rivers	36 CFR Part 297		
provides federal protection for	Act (16 U.S.C. 1271-1287),			
certain free-flowing, wild, scenic	particularly section 7(b) and			
and recreational rivers	(c) (16 U.S.C. 1278(b) and (c))			
designated as components or				
potential components of the				
National Wild and Scenic Rivers				
System (NWSRS) from the effects				
of construction or development.				
References				
https://www.hudexchange.info/environmental-review/wild-and-scenic-rivers				

. Is your project within proximity of a NWSRS river as defined below?

Wild & Scenic Rivers: These rivers or river segments have been designated by Congress or by states (with the concurrence of the Secretary of the Interior) as wild, scenic, or recreational

<u>Study Rivers:</u> These rivers or river segments are being studied as a potential component of the Wild & Scenic River system.

<u>Nationwide Rivers Inventory (NRI):</u> The National Park Service has compiled and maintains the NRI, a register of river segments that potentially qualify as national wild, scenic, or recreational river areas

\boxtimes No

1.

→ If the RE/HUD agrees with this recommendation, the review is in compliance with this section. Provide documentation used to make your determination, such as a map identifying the project site and its surrounding area or a list of rivers in your region in the Screen Summary at the conclusion of this screen.

	Yes, the	project i	s in	proximity	of a	Nationwide	Rivers	Inventory	(NRI)	River
--	----------	-----------	------	-----------	------	------------	--------	-----------	-------	-------

→ Continue to Question 2.

2. Could the project do any of the following?

- Have a direct and adverse effect within Wild and Scenic River Boundaries,
- Invade the area or unreasonably diminish the river outside Wild and Scenic River Boundaries, or
- Have an adverse effect on the natural, cultural, and/or recreational values of a NRI segment.

Consultation with the appropriate federal/state/local/tribal Managing Agency(s) is required, pursuant to Section 7 of the Act, to determine if the proposed project may have an adverse effect on a Wild & Scenic River or a Study River and, if so, to determine the appropriate avoidance or mitigation measures.

<u>Note</u>: Concurrence may be assumed if the Managing Agency does not respond within 30 days; however, you are still obligated to avoid or mitigate adverse effects on the rivers identified in the NWSRS

No, the Managing Agency has concurred that the proposed project will not alter, directly,
or indirectly, any of the characteristics that qualifies or potentially qualifies the river for
inclusion in the NWSRS.

- → If the RE/HUD agrees with this recommendation, the review is in compliance with this section. Provide documentation of the consultation (including the Managing Agency's concurrence) and any other documentation used to make your determination.
- ☐ Yes, the Managing Agency was consulted and the proposed project may alter, directly, or indirectly, any of the characteristics that qualifies or potentially qualifies the river for inclusion in the NWSRS.
- → The RE/HUD must work with the Managing Agency to identify mitigation measures to mitigate the impact or effect of the project on the river.

Worksheet Summary

Compliance Determination

Provide a clear description of your determination and a synopsis of the information that it was based on, such as:

- Map panel numbers and dates
- Names of all consulted parties and relevant consultation dates
- Names of plans or reports and relevant page numbers
- Any additional requirements specific to your region

A review of the USFWS National Wild and Scenic River mapper identified no Wild and Scenic Rivers or National Rivers Inventory (NRI) rivers present in San Germán Municipio. The closest Wild and Scenic River segment is located 450,528 ft (85 mi) from the project site. No further evaluation is required. The project is in compliance with the Wild and Scenic Rivers Act.

Are formal compliance steps or mitigation required						
☐ Yes						
⊠ No						

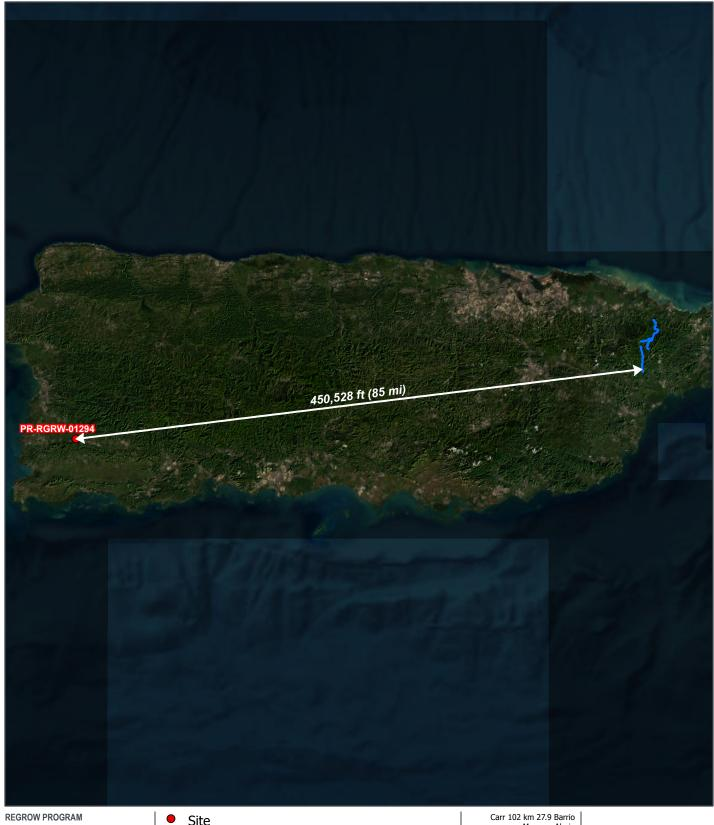


Figure B 14-1: National Wild and Scenic River Map


Applicant ID: PR-RGRW-01294



National Wild and Scenic River

Carr 102 km 27.9 Barrio Maresua Abajo San German, Puerto Rico 00683 Parcel ID: 333-009-247-09 Parcel Center: 66.430017°W 18.166637°N

Data Source: https://apps.fs.usda.gov/ arcx/rest/services/EDW/ EDW_WildScenicRiverSegments_01/ MapServer Base Map: ESRI ArcGIS Online, accessed September 2023 Updated: 9/92/023 Layout: Wild and Scenic Rivers



0	40,000	80,000
		Feet Meters
0	10,000	20,000

Attachment 15 Environmental Justice Partner Worksheet and EJScreen Report



EJScreen Community Report

This report provides environmental and socioeconomic information for user-defined areas, and combines that data into environmental justice and supplemental indexes.

San Germán Municipio, PR

1 mile Ring Centered at 18.085797,-67.073749 Population: 2,662 Area in square miles: 3.14



LANGUAGES SPOKEN AT HOME

LANGUAGE	PERCENT
English	2%
Spanish	98%
Total Non-English	98%

COMMUNITY INFORMATION



BREAKDOWN BY RACE



From Ages 1 to 4	2 %
From Ages 1 to 18	16%
From Ages 18 and up	84%
From Ages 65 and up	21%

LIMITED ENGLISH SPEAKING BREAKDOWN



Notes: Numbers may not sum to totals due to rounding. Hispanic population can be of any race. Source: U.S. Census Bureau, American Community Survey (ACS) 2017-2021. Life expectancy data comes from the Centers for Disease Control.

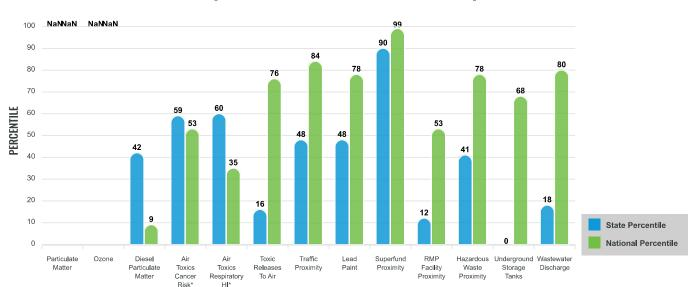
Environmental Justice & Supplemental Indexes

The environmental justice and supplemental indexes are a combination of environmental and socioeconomic information. There are thirteen EJ indexes and supplemental indexes in EJScreen reflecting the 13 environmental indicators. The indexes for a selected area are compared to those for all other locations in the state or nation. For more information and calculation details on the EJ and supplemental indexes, please visit the EJScreen website.

EJ INDEXES

The EJ indexes help users screen for potential EJ concerns. To do this, the EJ index combines data on low income and people of color populations with a single environmental indicator,

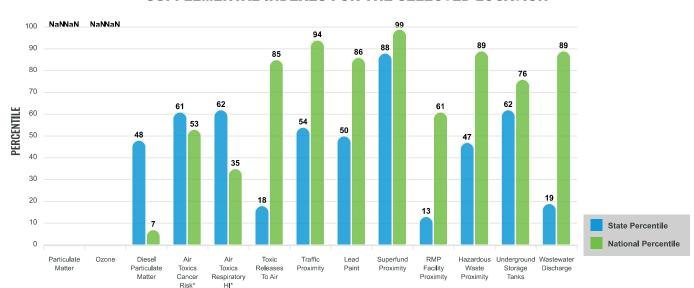
EJ INDEXES FOR THE SELECTED LOCATION



SUPPLEMENTAL INDEXES

The supplemental indexes offer a different perspective on community-level vulnerability. They combine data on percent low-income, percent linguistically isolated, percent less than high school education, percent unemployed, and low life expectancy with a single environmental indicator.

SUPPLEMENTAL INDEXES FOR THE SELECTED LOCATION



These percentiles provide perspective on how the selected block group or buffer area compares to the entire state or nation.

 \equiv

 \equiv

Report for 1 mile Ring Centered at 18.085797,-67.073749

EJScreen Environmental and Socioeconomic Indicators Data

SELECTED VARIABLES	VALUE	STATE AVERAGE	PERCENTILE IN STATE	USA AVERAGE	PERCENTILE IN USA
POLLUTION AND SOURCES					
Particulate Matter (µg/m³)	N/A	N/A	N/A	8.08	N/A
Ozone (ppb)	N/A	N/A	N/A	61.6	N/A
Diesel Particulate Matter (µg/m³)	0.03	0.0667	40	0.261	1
Air Toxics Cancer Risk* (lifetime risk per million)	20	20	15	25	5
Air Toxics Respiratory HI*	0.2	0.19	17	0.31	4
Toxic Releases to Air	170	4,300	15	4,600	29
Traffic Proximity (daily traffic count/distance to road)	89	180	54	210	54
Lead Paint (% Pre-1960 Housing)	0.097	0.16	51	0.3	34
Superfund Proximity (site count/km distance)	0.34	0.15	92	0.13	92
RMP Facility Proximity (facility count/km distance)	0.065	0.47	11	0.43	16
Hazardous Waste Proximity (facility count/km distance)	0.24	0.76	40	1.9	39
Underground Storage Tanks (count/km²)	0.5	1.7	63	3.9	39
Wastewater Discharge (toxicity-weighted concentration/m distance)		2.3	22	22	41
SOCIOECONOMIC INDICATORS					
Demographic Index	88%	83%	52	35%	98
Supplemental Demographic Index	47%	43%	56	14%	99
People of Color	99%	96%	26	39%	96
Low Income	77%	70%	52	31%	96
Unemployment Rate	9%	15%	39	6%	77
Limited English Speaking Households	77%	67%	66	5%	99
Less Than High School Education	28%	21%	68	12%	90
Under Age 5	2%	4%	40	6%	23
Over Age 64	21%	22%	48	17%	71
Low Life Expectancy	N/A	N/A%	N/A	20%	N/A

*Diese Jparticulate matter, air toxics cancer risk, and air toxics respiratory hazard index are from the EPAS Air Toxics Data Update, which is the Agency's ongoing, comprehensive evaluation of air toxics in the United States. This effort aims to prioritize air toxics, emission sources, and locations of interest for further study. It is important to remember that the air toxics data presented here provide broad estimates of health risks over geographic areas of the country, not definitive risks to specific individuals or locations. Cancer risks and hazard indices from the Air Toxics Data Update are reported to one significant figure and any additional significant fligures here are due to rounding. More information on the Air Toxics Data Update can be found at: https://www.epa.gov/haps/sir/cit/cstata-update.

Sites reporting to EPA within defined area:

Superfund	0
Hazardous Waste, Treatment, Storage, and Disposal Facilities	0
Water Dischargers	1
Air Pollution	0
Brownfields	0
Toxic Release Inventory	0

Other community features within defined area:

Schools 0
Hospitals
Places of Worship 0

Other environmental data:

Air Non-attainment	١	No
Impaired Waters	٧	29

Selected location contains American Indian Reservation Lands*	No
Selected location contains a "Justice40 (CEJST)" disadvantaged community	Yes
Selected location contains an EPA IRA disadvantaged community	Yes

EJScreen Environmental and Socioeconomic Indicators Data

HEALTH INDICATORS						
INDICATOR VALUE STATE AVERAGE STATE PERCENTILE US AVERAGE US PERCENTILE						
Low Life Expectancy	N/A	N/A	N/A	20%	N/A	
Heart Disease	N/A	N/A	N/A	6.1	N/A	
Asthma	N/A	N/A	N/A	10	N/A	
Cancer	N/A	N/A	N/A	6.1	N/A	
Persons with Disabilities	11.8%	21.6%	9	13.4%	45	

CLIMATE INDICATORS							
INDICATOR	VALUE	STATE AVERAGE	STATE PERCENTILE	US AVERAGE	US PERCENTILE		
Flood Risk	N/A	N/A	N/A	12%	N/A		
Wildfire Risk	N/A	N/A	N/A	14%	N/A		

CRITICAL SERVICE GAPS						
INDICATOR VALUE STATE AVERAGE STATE PERCENTILE US AVERAGE US PERCENTILE						
Broadband Internet	53%	32%	85	14%	98	
Lack of Health Insurance	2%	7%	8	9%	14	
Housing Burden	No	N/A	N/A	N/A	N/A	
Transportation Access	No	N/A	N/A	N/A	N/A	
Food Desert	No	N/A	N/A	N/A	N/A	

Report for 1 mile Ring Centered at 18.085797,-67.073749

Appendix C Site Inspection Report





Applicant Name: Pío Pío Farm's Corp	Program ID: PR-RGRW-01294
Project Coordinates: 18.0890476, -67.0738982	Parcel ID: 333-000-004-68-000
Parcel Address: Carretera 102 KM 27.9 Barrio Maresua Abajo	Municipio: San German, PR
Zip Code: 00683	

Inspector Name: Delise Torres-Ortiz	Inspection Date: August 22 nd , 2023
-------------------------------------	---

General Site Conditions

Was property accessible by vehicle?	Yes	Comment:
Access issues?	Yes	Comment: Locked gate
Are water wells present?	No	Comment:
Are creeks or ponds present?	No	Comment:
Are any potential wetlands onsite or visible on adjacent parcel?	No	Comment:

Parcel Conditions Note – for Any Yes answers specify type, contents and location

Do any of the proposed project work areas show evidence of site preparation?	No	Comment:
Are commercial or industrial hazardous facilities at parcel or within visual sight?	No	Comment:
Are there signs of underground storage tanks?	No	Comment:
Are above-ground tanks >10 gallons present? If Yes, also state condition.	No	Comment:





Are 55-gallon drums present? If Yes, also state condition.	No	Comment:
Are abandoned vehicles or electrical equipment present?	No	Comment:
Is other potential environmentally hazardous debris on the parcel?	No	Comment:
Is there non-environmentally hazardous debris on the parcel?	No	Comment:
Are any leaks, soil stains, or stressed vegetation present associated with any of the above or separately?	No	Comment:
Are there any pungent, foul or noxious odors?	No	Comment:
Are there any potentially hazardous trees that could fall?	No	Comment:
Are any bird nests visible?	Yes	Comment: I was not able to see it due to the dense vegetation, but when I got close to the northwest area of the project location, the closer I got the louder the screech was.
Are there any animal burrows visible?	No	Comment:
Are there any buildings in direct visual sight of the project locations?	No	Comment:





Additional Needs Analysis

Based on the above findings, does additional information need to be obtained from the applicant to determine whether an environmental hazard is present?	No	Comment:
--	----	----------

☑ I verify that I have physically visited this property and that the findings outlined above are accurate.

Delise Torres Ortiz {Delise Torres-Ortiz} {August 22th, 2023}





Following pages are used for:

Location Map with parcel boundaries and building point (Aerial base with streets labelled) Photos taken during inspection, with Date / Type / Direction associated with the photo

Project #: PR-RGRW-01294	Photographer: Delise Torres-Ortiz
Location Address: Carretera 102 KM 27.9 Barrio	Coordinates: 18.089487, -67.073866
Maresua Abajo, San Germán, Puerto Rico 00683	

Frame #	View	Description
01	N	This picture is an overview of the site location for a greenhouse shaped as a upside-down "U": the northern section will be 128x32x10ft, the eastern section will be 22x32x10ft, and the western section will be 50x32x10ft. The applicant mentioned the inside of the greenhouse will be divided into 20 units of 10x20x20ft. There is going to be a space in between the sections where the chickens can run at free range. The picture was taken from the area designated as the parking space.
02	N	This picture is an overview taken from the entrance to the site location for a greenhouse shaped as an "U": the northern section will be 128x32x10ft, the eastern section will be 22x32x10ft, and the western section will be 50x32x10ft. The picture shows the area's vegetation with a horse the applicant has and leaves on the property to naturally maintain the area pruned.
03	N	This picture is an overview taken from the center of the site location for a greenhouse shaped as a "U": the northern section will be 128x32x10ft, the eastern section will be 22x32x10ft, and the western section will be 50x32x10ft, it shows the area's vegetation.
04	E	This picture is an overview taken from the center of the site location for a greenhouse shaped as a "U": the northern section will be 128x32x10ft, the eastern section will be 22x32x10ft, and the western section will be 50x32x10ft, it shows the area's vegetation.
05	S	This picture is an overview taken from the center of the site location for a greenhouse shaped as a "U": the northern section will be 128x32x10ft, the eastern section will be 22x32x10ft, and the western section will be 50x32x10ft, it shows the area's vegetation.
06	W	This picture is an overview taken from the center of the site location for a greenhouse shaped as a "U": the northern section will be 128x32x10ft, the eastern section will be 22x32x10ft, and the western section will be 50x32x10ft, it shows the area's vegetation.
07	SW	This picture was taken from the northeast corner of the project location for a greenhouse shaped as a "U": the northern section will be 128x32x10ft, the eastern section will be 22x32x10ft, and the western section will be 50x32x10ft, and it shows the area's vegetation.
08	NW	The picture was taken from the northeast corner looking in the opposite direction where the project location for a greenhouse shaped as a "U" (the northern section will be 128x32x10ft, the eastern section will be 22x32x10ft, and the western section will be 50x32x10ft), would be located. It also presents the area's vegetation that the applicant plans to prune or clear; the applicant recommended I not enter the area due to a possible encounter with snakes.
09	NW	This picture was taken from the southeast corner of the project location for a greenhouse shaped as a "U": the northern section will be 128x32x10ft, the eastern

Project #: PR-RGRW-01294	Photographer: Delise Torres-Ortiz
Location Address: Carretera 102 KM 27.9	Coordinates: 18.089487, -67.073866
Barrio Maresua Abajo, San German, PR 00683	

		section will be 22x32x10ft, and the western section will be 50x32x10ft, and it shows
		the area's vegetation closer to the entrance.
10	NE	This picture was taken from the southwest corner of the project location for a
		greenhouse shaped as a "U": the northern section will be 128x32x10ft, the eastern
		section will be 22x32x10ft, and the western section will be 50x32x10ft, and it shows
		the area's vegetation.
11	SE	This picture was taken from the northwest corner of the project location for a
		greenhouse shaped as a "U": the northern section will be 128x32x10ft, the eastern
		section will be 22x32x10ft, and the western section will be 50x32x10ft, and it shows
		the area's vegetation.
12	NE	The picture was taken from the northeast corner looking in the opposite direction
		where the project location for a greenhouse shaped as a "U" (the northern section
		will be 128x32x10ft, the eastern section will be 22x32x10ft, and the western
		section will be 50x32x10ft), would be located. It also presents the area's vegetation
		that the applicant plans to prune or clear. This is the location where the screeching
		sound came from; the birds were inside the medium-tall grass and close to the
		young tree in the middle; the applicant recommended I not enter the area due to a
		possible encounter with snakes.
13	E	This picture presents the dry canal south of the property; when it rains profusely,
		the water is directed to this canal to manage the possible overflow of water in the
		area.
14	N	At the entrance of the property, as is shown in the picture, the applicant will install
		a solar energy post, no more than 1x1x8ft ft and 2ft deep, and it will be acquired
		with his funds.
15	NE	The water source of the property is already installed close to the entrance south.
		The picture shows the exact location where the water is located; the applicant will
		bring potable water to the greenhouse using 1.5-inch diameter pipes using the
		fence as support for it. All the connections will be above ground.
16	SE	The water source of the property is already installed close to the entrance south.
		The picture shows the exact location where the water is located; the applicant will
		bring potable water to the greenhouse using 1.5-inch diameter pipes using the
		fence as support for it. All the connections will be above ground.
17	W	The applicant leased the property with the horse corral shown in the picture, but
		the applicant plans to remove it because it is unstable and risky for the chickens
		that are going to be placed on the property.

Project #: PR-RGRW-01294	Photographer: Delise Torres-Ortiz
Location Address: Carretera 102 KM 27.9 Barrio Maresua	Coordinates: 18.089487, -67.073866
Abajo, San German, PR 00683	

Photo #: 01	Date: 08/22/ 2023
Photo Direction: North	

Description:

This picture is an overview of the site location for a greenhouse shaped as a upside-down "U": the northern section will be 128x32x10ft, the eastern section will be 22x32x10ft, and the western section will be 50x32x10ft. The applicant mentioned the inside of the greenhouse will be divided into 20 units of 10x20x20ft. There is going to be a space in between the sections where the chickens can run at free range. The picture was taken from the area designated as the parking space.



Project #: PR-RGRW-01294 Photographer: Delise Torres-Ortiz Location Address: Carretera 102 KM 27.9 Barrio Maresua Coordinates: 18.089487, -67.073866 Abajo, San German, PR 00683

Photo #: Date: 08/22/ 02 2023

Photo Direction:

North

Description:

This picture is an overview taken from the entrance to the site location for a greenhouse shaped as an "U": the northern section will be 128x32x10ft, the eastern section will be 22x32x10ft, and the western section will be 50x32x10ft. The picture shows the area's vegetation with a horse the applicant has and leaves on the property to naturally maintain the area pruned.



Photo #: 03

Date: 08/22/ 2023

Photo Direction: North

Description:

This picture is an overview taken from the center of the site location for a greenhouse shaped as a "U": the northern section will be 128x32x10ft, the eastern section will be 22x32x10ft, and the western section will be 50x32x10ft, it shows the area's vegetation.



Project #: PR-RGRW-01294 Photographer: Delise Torres-Ortiz
Location Address: Carretera 102 KM 27.9 Barrio Maresua Coordinates: 18.089487, -67.073866

Abajo, San German, PR 00683

Photo #: 04

Date: 08/22/ 2023

Photo Direction: East

Description:

This picture is an overview taken from the center of the site location for a greenhouse shaped as a "U": the northern section will be 128x32x10ft, the eastern section will be 22x32x10ft, and the western section will be 50x32x10ft, it shows the area's vegetation.



Photo #: 05

Date: 08/22/ 2023

Photo Direction: South

Description:

This picture is an overview taken from the center of the site location for a greenhouse shaped as a "U": the northern section will be 128x32x10ft, the eastern section will be 22x32x10ft, and the western section will be 50x32x10ft, it shows the area's vegetation.



Project #: PR-RGRW-01294 Photographer: Delise Torres-Ortiz
Location Address: Carretera 102 KM 27.9 Barrio Maresua
Abajo, San German, PR 00683
Coordinates: 18.089487, -67.073866

Photo #: 06

Date: 08/22/ 2023

Photo Direction: West

Description:

This picture is an overview taken from the center of the site location for a greenhouse shaped as a "U": the northern section will be 128x32x10ft, the eastern section will be 22x32x10ft, and the western section will be 50x32x10ft, it shows the area's vegetation.



Photo #: 07

Date: 08/22/ 2023

Photo Direction:

Southwest

Description:

This picture was taken from the northeast corner of the project location for a greenhouse shaped as a "U": the northern section will be 128x32x10ft, the eastern section will be 22x32x10ft, and the western section will be 50x32x10ft, and it shows the area's vegetation.



Project #: PR-RGRW-01294 Photographer: Delise Torres-Ortiz

Location Address: Carretera 102 KM 27.9 Barrio Maresua Coordinates: 18.089487, -67.073866

Abajo, San German, PR 00683

Photo #: Date: 08/22/ 08 2023
Photo Direction: Northwest

Description:

The picture was taken from the northeast corner looking in the opposite direction where the project location for a greenhouse shaped as a "U" (the northern section will be 128x32x10ft, the eastern section will be 22x32x10ft, and the western section will be 50x32x10ft), would be located. It also presents the area's vegetation that the applicant plans to prune or clear; the applicant recommended I not enter the area due to a possible encounter with snakes.



Photo #: 08/22/ 09 2023

Photo Direction:

Northwest

Description:

This picture was taken from the southeast corner of the project location for a greenhouse shaped as a "U": the northern section will be 128x32x10ft, the eastern section will be 22x32x10ft, and the western section will be 50x32x10ft, and it shows the area's vegetation closer to the entrance.



Project #: PR-RGRW-01294 Photographer: Delise Torres-Ortiz
Location Address: Carretera 102 KM 27.9 Barrio Maresua
Abajo, San German, PR 00683
Coordinates: 18.089487, -67.073866

Photo #: 10 **Date:** 08/22/ 2023

Photo Direction:Northeast

Description:

This picture was taken from the southwest corner of the project location for a greenhouse shaped as a "U": the northern section will be 128x32x10ft, the eastern section will be 22x32x10ft, and the western section will be 50x32x10ft, and it shows the area's vegetation.



Photo #: 11 **Date:** 08/22/ 2023

Photo Direction:Southeast

Description:

This picture was taken from the northwest corner of the project location for a greenhouse shaped as a "U": the northern section will be 128x32x10ft, the eastern section will be 22x32x10ft, and the western section will be 50x32x10ft, and it shows the area's vegetation.



Project #: PR-RGRW-01294	Photographer: Delise Torres-Ortiz
Location Address: Carretera 102 KM 27.9 Barrio Maresua	Coordinates: 18.089487, -67.073866
Abajo, San German, PR 00683	

Photo #: 12	Date: 08/22/2023
Photo Direction: Northeast	

Description:

The picture was taken from the northeast corner looking in the opposite direction where the project location for a greenhouse shaped as a "U" (the northern section will be 128x32x10ft, the eastern section will be 22x32x10ft, and the western section will be 50x32x10ft), would be located. It also presents the area's vegetation that the applicant plans to prune or clear. This is the location where the screeching sound came from; the birds were inside the medium-tall grass and close to the young tree in the middle; the applicant recommended I not enter the area due to a possible encounter with snakes.



Project #: PR-RGRW-01294

Location Address: Carretera 102 KM 27.9 Barrio Maresua

Abajo, San German, PR 00683

Photographer: Delise Torres-Ortiz Coordinates: 18.089487, -67.073866

Abajo, san derman, r k ooo

Photo #: 13

Date: 08/22/ 2023

Photo Direction:

East

Description:

This picture presents the dry canal south of the property; when it rains profusely, the water is directed to this canal to manage the possible overflow of water in the area.



Photo #: 14

Date: 08/22/ 2023

Photo Direction:North

Description:

At the entrance of the property, as is shown in the picture, the applicant will install a solar energy post, no more than 1x1x8ft ft and 2ft deep, and it will be acquired with his funds.



Project #: PR-RGRW-01294 Photographer: Delise Torres-Ortiz

Location Address: Carretera 102 KM 27.9 Barrio Maresua Coordinates: 18.089487, -67.073866

Abajo, San German, PR 00683

Photo #: Date: 15 08/22/2023

Photo Direction:

Northeast

Description:

The water source of the property is already installed close to the entrance south. The picture shows the exact location where the water is located; the applicant will bring potable water to the greenhouse using 1.5-inch diameter pipes using the fence as support for it. All the connections will be above ground.



Photo #: Date: 08/22/ 2023

Photo Direction:Southeast

Description:

The water source of the property is already installed close to the entrance south. The picture shows the exact location where the water is located; the applicant will bring potable water to the greenhouse using 1.5-inch diameter pipes using the fence as support for it. All the connections will be above ground.



Project #: PR-RGRW-01294 Photographer: Delise Torres-Ortiz
Location Address: Carretera 102 KM 27.9 Barrio Maresua
Abajo, San German, PR 00683
Abajo, San German, PR 00683

Photo #: 17

Date: 08/22/ 2023

Photo Direction:

West

Description:

The applicant leased the property with the horse corral shown in the picture, but the applicant plans to remove it because it is unstable and risky for the chickens that are going to be placed on the property.

