

U.S. Department of Housing and Urban Development

451 Seventh Street, SW Washington, DC 20410 www.hud.gov espanol.hud.gov

Environmental Review for Activity/Project that is Categorically Excluded Subject to Section 58.5 Pursuant to 24 CFR 58.35(a)

Project Information

Project Name: PR-SBF-08914

HEROS Number: 900000010370384

State / Local Identifier:

Project Location: , Jayuya, PR 00664

Additional Location Information:

The project is located at latitude 18.218068, longitude -66.593225 at the address given above. Tax ID Number: 216-096-031-04-001

Description of the Proposed Project [24 CFR 50.12 & 58.32; 40 CFR 1508.25]:

This project entails the award of a small business recovery grant to Jaime O. Rivera Sotomayor DBA Bufete Rivera Sotomayor, an Office of Lawyers business, at 98 Calle Guillermo Esteves, Jayuya, PR 00664. The specific scope of work for this project includes the purchase of equipment including ERGONOMIC CHAIR (\$ 421.46), MULTIFUNCIONAL Copier (\$ 3,105.28), MACKBOOK 13 INC (\$ 1,671.39), EXECUTIVE CHAIR (\$ 602.09), LENOVO DESKTOP ALL IN ONE (\$ 1,438.31), 47' MOBILE TECH DESK (\$ 350.10), VERTICAL 4 DRAWER (\$ 956.64), CONFERENCE TABLE (\$ 924.34), Typewriter (\$ 307.73), LORELL BONDE LEATH CHAIR (\$1,766.12), INV. GENERATOR 10,000W (\$ 3,566.89), Two New Affixed A/C Units 12,000 BTU (\$ 1,728.26). No ground disturbance required.

Level of Environment Review Determination:

Categorically Excluded per 24 CFR 58.35(a), and subject to laws and authorities at §58.5: 58.34(a)(12) 58.35(a)(3)(iii)

Funding Information

| Grant | HUD Program | Program Name | |
|-------------|------------------------|---------------------------------------|--------------------|
| Number | | | |
| B-17-DM-72- | Community Planning and | Community Development Block | \$1,507,179,000.00 |
| 0001 | Development (CPD) | Grants (Disaster Recovery Assistance) | |
| B-18-DE-72- | Community Planning and | Community Development Block | \$1,932,347,000.00 |
| 0001 | Development (CPD) | Grants (Disaster Recovery Assistance) | |
| B-18-DP-72- | Community Planning and | Community Development Block | \$8,220,783,000.00 |
| 0001 | Development (CPD) | Grants (Disaster Recovery Assistance) | |

| B-19-DP-78- | Community Planning and | Community Development Block | \$277,853,000.00 |
|-------------|------------------------|---------------------------------------|------------------|
| 0002 | Development (CPD) | Grants (Disaster Recovery Assistance) | |

Estimated Total HUD Funded Amount: \$16,838.61

Estimated Total Project Cost [24 CFR 58.2 (a) (5)]: \$16,838.61

Mitigation Measures and Conditions [CFR 1505.2(c)]:

Summarized below are all mitigation measures adopted by the Responsible Entity to reduce, avoid or eliminate adverse environmental impacts and to avoid non-compliance or non-conformance with the above-listed authorities and factors. These measures/conditions must be incorporated into project contracts, development agreements and other relevant documents. The staff responsible for implementing and monitoring mitigation measures should be clearly identified in the mitigation plan.

| Law, Authority, or Factor | Mitigation Measure or Condition | Comments on Completed Measures | Complete |
|---------------------------------|--|--------------------------------|----------|
| Floodplain | Mitigation/minimization measures not | N/A | |
| Management | required as the project activities are not | | |
| | substantial improvement and the building | | |
| | footprint is not being increased. | | |

Determination:

| | This categorically excluded activity/project converts to EXEMPT per Section 58.34(a)(12), because it does not require any mitigation for compliance with any listed statutes or authorities, nor requires any formal permit or license; Funds may be committed and drawn down after certification of this part for this (now) EXEMPT project; OR | | | | |
|--------|--|--|--|--|--|
| | This categorically excluded activity/project cannot convert to Exempt status because one or more statutes or authorities listed at Section 58.5 requires formal consultation or mitigation. Complete consultation/mitigation protocol requirements, publish NOI/RROF and obtain "Authority to Use Grant Funds" (HUD 7015.16) per Section 58.70 and 58.71 before committing or drawing down any funds; OR | | | | |
| | This project is not categorically excluded OR, if originally categorically excluded, is now subject to a full Environmental Assessment according to Part 58 Subpart E due to extraordinary circumstances (Section 58.35(c)). | | | | |
| Prepar | rer Signature: | | | | |
| Name | Name / Title/ Organization: Ianmario Heredia / / Department of Housing - Puerto Rico | | | | |
| Respoi | Responsible Entity Agency Official Signature: Date: | | | | |

01/18/2024 09:43 Page 2 of 3

Name/ Title: Sally Z. Acevedo Cosme- Permits and Environmental Compliance Specialist

This original, signed document and related supporting material must be retained on file by the Responsible Entity in an Environment Review Record (ERR) for the activity / project (ref: 24 CFR Part 58.38) and in accordance with recordkeeping requirements for the HUD program(s).

01/18/2024 09:43 Page 3 of 3

U.S. Department of Housing and Urban Development

451 Seventh Street, SW Washington, DC 20410 www.hud.gov espanol.hud.gov

Environmental Review for Activity/Project that is Categorically Excluded Subject to Section 58.5 Pursuant to 24 CFR 58.35(a)

| _ | | | |
|-----|------|--------|--------|
| Pro | iect | Inform | nation |

Project Name: PR-SBF-08914

HEROS Number: 900000010370384

Responsible Entity (RE): Department of Housing - Puerto Rico, P.O. Box 21365 San

Juan PR, 00928

State / Local Identifier:

RE Preparer: Ianmario Heredia

Certifying Office Sally Acevedo Cosme

r:

Grant Recipient (if different than Responsible Ent

ity):

Point of Contact:

Consultant (if applicabl HORNE LLP

e):

Point of Contact: Ricardo Lamoso Rivera

Project Location:, Jayuya, PR 00664

Additional Location Information:

The project is located at latitude 18.218068, longitude -66.593225 at the address

given above. Tax ID Number: 216-096-031-04-001

Direct Comments to: environmentcdbg@vivienda.pr.gov

Description of the Proposed Project [24 CFR 50.12 & 58.32; 40 CFR 1508.25]:

This project entails the award of a small business recovery grant to Jaime O. Rivera Sotomayor DBA Bufete Rivera Sotomayor, an Office of Lawyers business, at 98 Calle Guillermo Esteves, Jayuya, PR 00664. The specific scope of work for this project includes the purchase of equipment including ERGONOMIC CHAIR (\$ 421.46), MULTIFUNCIONAL Copier (\$ 3,105.28), MACKBOOK 13 INC (\$ 1,671.39), EXECUTIVE CHAIR (\$ 602.09), LENOVO DESKTOP ALL IN ONE (\$ 1,438.31), 47' MOBILE TECH DESK (\$ 350.10), VERTICAL 4 DRAWER (\$ 956.64), CONFERENCE TABLE (\$ 924.34), Typewriter (\$ 307.73), LORELL BONDE LEATH CHAIR (\$1,766.12), INV. GENERATOR 10,000W (\$ 3,566.89), Two New Affixed A/C Units 12,000 BTU (\$ 1,728.26). No ground disturbance required.

Maps, photographs, and other documentation of project location and description:

Level of Environmental Review Determination:

Categorically Excluded per 24 CFR 58.35(a), and subject to laws and authorities at 58.5:

Determination:

| | This categorically excluded activity/project converts to EXEMPT per Section 58.34(a)(12), because it does not require any mitigation for compliance with any listed statutes or authorities, nor requires any formal permit or license; Funds may be committed and drawn down after certification of this part for this (now) EXEMPT project; OR |
|----------|---|
| ✓ | This categorically excluded activity/project cannot convert to Exempt status because one or more statutes or authorities listed at Section 58.5 requires formal consultation or mitigation. Complete consultation/mitigation protocol requirements, publish NOI/RROF and obtain "Authority to Use Grant Funds" (HUD 7015.16) per Section 58.70 and 58.71 before committing or drawing down any funds; OR |
| | This project is not categorically excluded OR, if originally categorically excluded, is now subject to a full Environmental Assessment according to Part 58 Subpart E due to extraordinary circumstances (Section 58.35(c)). |

Approval Documents:

08914-SIG-PAGE (2).pdf

7015.15 certified by Certifying Officer on:

7015.16 certified by Authorizing Officer on:

Funding Information

| Grant / Project Identification Number | HUD Program | Program Name | Funding Amount |
|---|--|---|--------------------|
| B-17-DM-72-0001 | Community Planning and Development (CPD) | Community Development Block Grants (Disaster Recovery Assistance) | \$1,507,179,000.00 |
| B-18-DE-72-0001 | Community Planning and Development (CPD) | Community Development Block Grants (Disaster Recovery Assistance) | \$1,932,347,000.00 |
| B-18-DP-72-0001 | Community Planning and Development (CPD) | Community Development Block Grants (Disaster Recovery Assistance) | \$8,220,783,000.00 |
| B-19-DP-78-0002 | Community Planning and Development (CPD) | Community Development Block Grants (Disaster Recovery Assistance) | \$277,853,000.00 |

Estimated Total HUD Funded,

\$16,838.61

Assisted or Insured Amount:

Estimated Total Project Cost: \$16,838.61

Compliance with 24 CFR §50.4, §58.5 and §58.6 Laws and Authorities

| Compliance Factors: Statutes, Executive Orders, and Regulations listed at 24 CFR §50.4, §58.5, and §58.6 | Are formal compliance steps or mitigation required? | Compliance determination (See Appendix A for source determinations) |
|---|---|---|
| STATUTES, EXECUTIVE ORD | DERS, AND REGULATIO | NS LISTED AT 24 CFR §50.4 & § 58.6 |
| Airport Hazards Clear Zones and Accident Potential Zones; 24 CFR Part 51 Subpart D | □ Yes ☑ No | The nearest airport RPZ/CZ is approximately 74,959 feet away. The project site is not within 15,000 feet of a military airport or 2,500 feet of a civilian airport. The project is in compliance with Airport Hazards requirements. |
| Coastal Barrier Resources Act Coastal Barrier Resources Act, as amended by the Coastal Barrier | ☐ Yes ☑ No | This project is not located in a CBRS Unit. It is 87,583 feet from a protected area. Therefore, this project has no |

| Improvement Act of 1990 [16 USC 3501] Flood Insurance Flood Disaster Protection Act of 1973 and National Flood Insurance Reform Act of 1994 [42 USC 4001-4128 and 42 USC 5154a] | ☐ Yes ☑ No | potential to impact a CBRS Unit and is in compliance with the Coastal Barrier Resources Act. Flood Map Number 72000C1105H, effective on 4/19/2005: The structure or insurable property is not located in a FEMA-designated Special Flood Hazard Area. While flood insurance may not be mandatory in this instance, HUD recommends that all insurable structures maintain flood insurance under the National Flood Insurance Program (NFIP). The project is in compliance with flood insurance |
|--|---------------------------|--|
| STATUTES. EXECUTIVE ORD | L DERS, AND REGULATION | requirements. ONS LISTED AT 24 CFR §50.4 & § 58.5 |
| Air Quality Clean Air Act, as amended, particularly section 176(c) & (d); 40 CFR Parts 6, 51, 93 | □ Yes ☑ No | Based on the project description, this project includes no activities that would require further evaluation under the Clean Air Act. The project is in compliance with the Clean Air Act. |
| Coastal Zone Management Act Coastal Zone Management Act, sections 307(c) & (d) | □ Yes ☑ No | The project is located 80,110 feet from the coastal zone. This project is not located in or does not affect a Coastal Zone as defined in the state Coastal Management Plan. The project is in compliance with the Coastal Zone Management Act. |
| Contamination and Toxic Substances 24 CFR 50.3(i) & 58.5(i)(2)] | □ Yes ☑ No | Site contamination was evaluated as follows: None of the above. On-site or nearby toxic, hazardous, or radioactive substances that could affect the health and safety of project occupants or conflict with the intended use of the property were not found. The project is in compliance with contamination and toxic substances requirements. |
| Endangered Species Act Endangered Species Act of 1973, particularly section 7; 50 CFR Part 402 | □ Yes ☑ No | This project will have No Effect on listed species based on a letter of understanding, memorandum of agreement, programmatic agreement, or checklist provided by local HUD office. This project is in compliance with the Endangered Species Act. |

| Fundanius and Flammald - 11 - 11 | □ Vac □ N · | Deced on the mustant days to the city |
|--|-------------|--|
| Explosive and Flammable Hazards Above-Ground Tanks)[24 CFR Part 51 Subpart C | □ Yes ☑ No | Based on the project description the project includes no activities that would require further evaluation under this section. The project is in compliance with explosive and flammable hazard requirements. |
| Farmlands Protection Farmland Protection Policy Act of 1981, particularly sections 1504(b) and 1541; 7 CFR Part 658 | ☐ Yes ☑ No | This project does not include any activities that could potentially convert agricultural land to a non-agricultural use. The project is in compliance with the Farmland Protection Policy Act. |
| Floodplain Management Executive Order 11988, particularly section 2(a); 24 CFR Part 55 | ☑ Yes □ No | Flood Map Number 72000C1105H, effective on 4/19/2005: This project is located in a 100-year floodplain. The 5-Step Process is applicable per 55.12(a)(1-4). With the 5-Step Process the project will be in compliance with Executive Order 11988. |
| Historic Preservation National Historic Preservation Act of 1966, particularly sections 106 and 110; 36 CFR Part 800 | □ Yes ☑ No | (ca. 1960) Based on Section 106 consultation there are No Historic Properties Affected because there are no historic properties present. The project is in compliance with Section 106. |
| Noise Abatement and Control Noise Control Act of 1972, as amended by the Quiet Communities Act of 1978; 24 CFR Part 51 Subpart B | □ Yes ☑ No | Based on the project description, this project includes no activities that would require further evaluation under HUD's noise regulation. The project is in compliance with HUD's Noise regulation. |
| Sole Source Aquifers Safe Drinking Water Act of 1974, as amended, particularly section 1424(e); 40 CFR Part 149 | □ Yes ☑ No | According to EPA, there are no sole source aquifers in Puerto Rico. Based on the project description, the project consists of activities that are unlikely to have an adverse impact on groundwater resources. The project is in compliance with Sole Source Aquifer requirements. |
| Wetlands Protection Executive Order 11990, particularly sections 2 and 5 | ☐ Yes ☑ No | Based on the project description this project includes no activities that would require further evaluation under this section. The project is in compliance with Executive Order 11990. |
| Wild and Scenic Rivers Act Wild and Scenic Rivers Act of 1968, particularly section 7(b) and (c) | ☐ Yes ☑ No | The project is located 53 Miles from the nearest Wild and Scenic River. This project is not within proximity of a NWSRS river. The project is in |

| | | compliance with the Wild and Scenic Rivers Act. | | |
|---|--|---|--|--|
| HUD HOUSING ENVIRONMENTAL STANDARDS | | | | |
| ENVIRONMENTAL JUSTICE | | | | |
| Environmental Justice ☐ Yes ☑ No No adverse environmental impacts v | | | | |
| Executive Order 12898 | | identified in the project's total environmental review. The project is in | | |
| | | compliance with Executive Order 12898. | | |

Mitigation Measures and Conditions [40 CFR 1505.2(c)]:

Summarized below are all mitigation measures adopted by the Responsible Entity to reduce, avoid or eliminate adverse environmental impacts and to avoid non-compliance or non-conformance with the above-listed authorities and factors. These measures/conditions must be incorporated into project contracts, development agreements and other relevant documents. The staff responsible for implementing and monitoring mitigation measures should be clearly identified in the mitigation plan.

| Law, Authority, or Factor | Mitigation Measure or Condition | Comments on Completed Measures | Mitigation Plan | Complete |
|---------------------------------|---------------------------------|--------------------------------------|--------------------|----------|
| Floodplain | Mitigation/minimization | N/A | | |
| Management | measures not required as the | | | |
| | project activities are not | | | |
| | substantial improvement and the | | | |
| | building footprint is not being | | | |
| | increased. | | | |

Project Mitigation Plan

Structure located within ABFE Floodplain, flood insurance not required.

Supporting documentation on completed measures

APPENDIX A: Related Federal Laws and Authorities

Airport Hazards

| General policy | Legislation | Regulation |
|---|-------------|--------------------------|
| It is HUD's policy to apply standards to | | 24 CFR Part 51 Subpart D |
| prevent incompatible development | | |
| around civil airports and military airfields. | | |

1. To ensure compatible land use development, you must determine your site's proximity to civil and military airports. Is your project within 15,000 feet of a military airport or 2,500 feet of a civilian airport?

√ No

Based on the response, the review is in compliance with this section. Document and upload the map showing that the site is not within the applicable distances to a military or civilian airport below

Yes

Screen Summary

Compliance Determination

The nearest airport RPZ/CZ is approximately 74,959 feet away. The project site is not within 15,000 feet of a military airport or 2,500 feet of a civilian airport. The project is in compliance with Airport Hazards requirements.

Supporting documentation

PR-SBF-08914 Airport.pdf

Are formal compliance steps or mitigation required?

Yes

√ No

Coastal Barrier Resources

| General requirements | Legislation | Regulation |
|--|---------------------------------|------------|
| HUD financial assistance may not be | Coastal Barrier Resources Act | |
| used for most activities in units of the | (CBRA) of 1982, as amended by | |
| Coastal Barrier Resources System | the Coastal Barrier Improvement | |
| (CBRS). See 16 USC 3504 for limitations | Act of 1990 (16 USC 3501) | |
| on federal expenditures affecting the | | |
| CBRS. | | |

1. Is the project located in a CBRS Unit?

✓ No

Document and upload map and documentation below.

Yes

Screen Summary

Compliance Determination

This project is not located in a CBRS Unit. It is 87,583 feet from a protected area. Therefore, this project has no potential to impact a CBRS Unit and is in compliance with the Coastal Barrier Resources Act.

Supporting documentation

PR-SBF-08914 CBRS.pdf

Are formal compliance steps or mitigation required?

Yes

Flood Insurance

| General requirements | Legislation | Regulation |
|--|------------------------|--------------------|
| Certain types of federal financial assistance may not be | Flood Disaster | 24 CFR 50.4(b)(1) |
| used in floodplains unless the community participates | Protection Act of 1973 | and 24 CFR 58.6(a) |
| in National Flood Insurance Program and flood | as amended (42 USC | and (b); 24 CFR |
| insurance is both obtained and maintained. | 4001-4128) | 55.1(b). |

1. Does this project involve <u>financial assistance for construction, rehabilitation, or acquisition of a mobile home, building, or insurable personal property?</u>

No. This project does not require flood insurance or is excepted from flood insurance.

✓ Yes

2. Upload a FEMA/FIRM map showing the site here:

PR-SBF-08914 Flood Map.pdf

The Federal Emergency Management Agency (FEMA) designates floodplains. The <u>FEMA Map Service Center</u> provides this information in the form of FEMA Flood Insurance Rate Maps (FIRMs). For projects in areas not mapped by FEMA, use the best available information to determine floodplain information. Include documentation, including a discussion of why this is the best available information for the site. Provide FEMA/FIRM floodplain zone designation, panel number, and date within your documentation.

Is the structure, part of the structure, or insurable property located in a FEMA-designated Special Flood Hazard Area?

✓ No

Based on the response, the review is in compliance with this section.

Yes

4. While flood insurance is not mandatory for this project, HUD strongly recommends that all insurable structures maintain flood insurance under the National Flood Insurance Program (NFIP). Will flood insurance be required as a mitigation measure or condition?

Yes

✓ No

Screen Summary

Compliance Determination

Flood Map Number 72000C1105H, effective on 4/19/2005: The structure or insurable property is not located in a FEMA-designated Special Flood Hazard Area. While flood insurance may not be mandatory in this instance, HUD recommends that all insurable structures maintain flood insurance under the National Flood Insurance Program (NFIP). The project is in compliance with flood insurance requirements.

Supporting documentation

Are formal compliance steps or mitigation required?

Yes

Air Quality

| General requirements | Legislation | Regulation |
|--------------------------------------|--------------------------------|--------------------|
| The Clean Air Act is administered | Clean Air Act (42 USC 7401 et | 40 CFR Parts 6, 51 |
| by the U.S. Environmental | seq.) as amended particularly | and 93 |
| Protection Agency (EPA), which | Section 176(c) and (d) (42 USC | |
| sets national standards on | 7506(c) and (d)) | |
| ambient pollutants. In addition, | | |
| the Clean Air Act is administered | | |
| by States, which must develop | | |
| State Implementation Plans (SIPs) | | |
| to regulate their state air quality. | | |
| Projects funded by HUD must | | |
| demonstrate that they conform | | |
| to the appropriate SIP. | | |

1. Does your project include new construction or conversion of land use facilitating the development of public, commercial, or industrial facilities OR five or more dwelling units?

Yes

✓ No

Based on the response, the review is in compliance with this section.

Screen Summary

Compliance Determination

Based on the project description, this project includes no activities that would require further evaluation under the Clean Air Act. The project is in compliance with the Clean Air Act.

Supporting documentation

Are formal compliance steps or mitigation required?

Yes

Coastal Zone Management Act

| General requirements | Legislation | Regulation |
|-----------------------------------|-----------------------------|-----------------|
| Federal assistance to applicant | Coastal Zone Management | 15 CFR Part 930 |
| agencies for activities affecting | Act (16 USC 1451-1464), | |
| any coastal use or resource is | particularly section 307(c) | |
| granted only when such | and (d) (16 USC 1456(c) and | |
| activities are consistent with | (d)) | |
| federally approved State | | |
| Coastal Zone Management Act | | |
| Plans. | | |

1. Is the project located in, or does it affect, a Coastal Zone as defined in your state Coastal Management Plan?

Yes

✓ No

Based on the response, the review is in compliance with this section. Document and upload all documents used to make your determination below.

Screen Summary

Compliance Determination

The project is located 80,110 feet from the coastal zone. This project is not located in or does not affect a Coastal Zone as defined in the state Coastal Management Plan. The project is in compliance with the Coastal Zone Management Act.

Supporting documentation

PR-SBF-08914 CZM.pdf

Are formal compliance steps or mitigation required?

Yes

√ No

Contamination and Toxic Substances

| General requirements | Legislation | Regulations |
|---|-------------|-------------------|
| It is HUD policy that all properties that are being | | 24 CFR 58.5(i)(2) |
| proposed for use in HUD programs be free of | | 24 CFR 50.3(i) |
| hazardous materials, contamination, toxic | | |
| chemicals and gases, and radioactive | | |
| substances, where a hazard could affect the | | |
| health and safety of the occupants or conflict | | |
| with the intended utilization of the property. | | |

1. How was site contamination evaluated? Select all that apply. Document and upload documentation and reports and evaluation explanation of site contamination below.

American Society for Testing and Materials (ASTM) Phase I Environmental Site Assessment (ESA)

ASTM Phase II ESA

Remediation or clean-up plan

ASTM Vapor Encroachment Screening

- ✓ None of the Above.
- 2. Were any on-site or nearby toxic, hazardous, or radioactive substances found that could affect the health and safety of project occupants or conflict with the intended use of the property? (Were any recognized environmental conditions or RECs identified in a Phase I ESA and confirmed in a Phase II ESA?)

√ No

Explain:

Based on ECHO reports for the facilities, there is no impact for the intended use of this project. See attached table.

Based on the response, the review is in compliance with this section.

Yes

Screen Summary

Compliance Determination

Site contamination was evaluated as follows: None of the above. On-site or nearby toxic, hazardous, or radioactive substances that could affect the health and safety of

project occupants or conflict with the intended use of the property were not found. The project is in compliance with contamination and toxic substances requirements.

Supporting documentation

PR-SBF-08914 Toxics(1).pdf PR-SBF-08914 Toxics Table.xlsx

Are formal compliance steps or mitigation required?

Yes

Endangered Species

| General requirements | ESA Legislation | Regulations |
|--|---------------------|-------------|
| Section 7 of the Endangered Species Act (ESA) | The Endangered | 50 CFR Part |
| mandates that federal agencies ensure that | Species Act of 1973 | 402 |
| actions that they authorize, fund, or carry out | (16 U.S.C. 1531 et | |
| shall not jeopardize the continued existence of | seq.); particularly | |
| federally listed plants and animals or result in | section 7 (16 USC | |
| the adverse modification or destruction of | 1536). | |
| designated critical habitat. Where their actions | | |
| may affect resources protected by the ESA, | | |
| agencies must consult with the Fish and Wildlife | | |
| Service and/or the National Marine Fisheries | | |
| Service ("FWS" and "NMFS" or "the Services"). | | |

1. Does the project involve any activities that have the potential to affect specifies or habitats?

No, the project will have No Effect due to the nature of the activities involved in the project.

✓ No, the project will have No Effect based on a letter of understanding, memorandum of agreement, programmatic agreement, or checklist provided by local HUD office

Explain your determination:

This project clears via the project criteria 4 of the USFWS Blanket Clearance Letter. See attached Endangered Species Act self-certification form.

Based on the response, the review is in compliance with this section. Document and upload all documents used to make your determination below.

Yes, the activities involved in the project have the potential to affect species and/or habitats.

Screen Summary

Compliance Determination

This project will have No Effect on listed species based on a letter of understanding, memorandum of agreement, programmatic agreement, or checklist provided by local HUD office. This project is in compliance with the Endangered Species Act.

Supporting documentation

PR-SBF-08914 USFWS Self-Certification Form.pdf

Are formal compliance steps or mitigation required?

Yes

Explosive and Flammable Hazards

| General requirements | Legislation | Regulation |
|--------------------------------------|-------------|----------------|
| HUD-assisted projects must meet | N/A | 24 CFR Part 51 |
| Acceptable Separation Distance (ASD) | | Subpart C |
| requirements to protect them from | | |
| explosive and flammable hazards. | | |

| 1. | Is the proposed HUD-assisted project itself the development of a hazardous facility (a |
|----------|--|
| facility | that mainly stores, handles or processes flammable or combustible chemicals such as |
| bulk fu | el storage facilities and refineries)? |

| ✓ | No |
|---|-----|
| | Vac |

2. Does this project include any of the following activities: development, construction, rehabilitation that will increase residential densities, or conversion?

| \checkmark | No |
|--------------|-----|
| V | IИО |

Based on the response, the review is in compliance with this section.

Yes

Screen Summary

Compliance Determination

Based on the project description the project includes no activities that would require further evaluation under this section. The project is in compliance with explosive and flammable hazard requirements.

Supporting documentation

Are formal compliance steps or mitigation required?

Yes

Farmlands Protection

| General requirements | Legislation | Regulation |
|-------------------------------|----------------------------|----------------|
| The Farmland Protection | Farmland Protection Policy | 7 CFR Part 658 |
| Policy Act (FPPA) discourages | Act of 1981 (7 U.S.C. 4201 | |
| federal activities that would | et seq.) | |
| convert farmland to | | |
| nonagricultural purposes. | | |

1. Does your project include any activities, including new construction, acquisition of undeveloped land or conversion, that could convert agricultural land to a non-agricultural use?

Yes



If your project includes new construction, acquisition of undeveloped land or conversion, explain how you determined that agricultural land would not be converted:

Based on the response, the review is in compliance with this section. Document and upload all documents used to make your determination below.

Screen Summary

Compliance Determination

This project does not include any activities that could potentially convert agricultural land to a non-agricultural use. The project is in compliance with the Farmland Protection Policy Act.

Supporting documentation

PR-SBF-08914 Farmlands.pdf

Are formal compliance steps or mitigation required?

Yes



Floodplain Management

| General Requirements | Legislation | Regulation |
|--------------------------------|-----------------------|------------|
| Executive Order 11988, | Executive Order 11988 | 24 CFR 55 |
| Floodplain Management, | | |
| requires federal activities to | | |
| avoid impacts to floodplains | | |
| and to avoid direct and | | |
| indirect support of floodplain | | |
| development to the extent | | |
| practicable. | | |

1. Do any of the following exemptions apply? Select the applicable citation? [only one selection possible]

55.12(c)(3)

55.12(c)(4)

55.12(c)(5)

55.12(c)(6)

55.12(c)(7)

55.12(c)(8)

55.12(c)(9)

55.12(c)(10)

55.12(c)(11)

✓ None of the above

2. Upload a FEMA/FIRM map showing the site here:

PR-SBF-08914 Flood Map.pdf

The Federal Emergency Management Agency (FEMA) designates floodplains. The FEMA Map Service Center provides this information in the form of FEMA Flood Insurance Rate Maps (FIRMs). For projects in areas not mapped by FEMA, use **the best available information** to determine floodplain information. Include documentation, including a discussion of why this is the best available information for the site.

Does your project occur in a floodplain?

No

✓ Yes

Select the applicable floodplain using the FEMA map or the best available information:

Floodway

Coastal High Hazard Area (V Zone)

√ 100-year floodplain (A Zone)

500-year floodplain (B Zone or shaded X Zone)

8-Step Process

Does the 8-Step Process apply? Select one of the following options:

8-Step Process applies

√ 5-Step Process is applicable per 55.12(a)(1-4). Provide documentation of 5-Step Process.

Document and upload the completed 5-Step Process below. Select the applicable citation: [only one can be selected]

55.12(a)(1)

55.12(a)(2)

55.12(a)(3)

✓ 55.12(a)(4)

8-Step Process is inapplicable per 55.12(b)(1-5).

Mitigation

For the project to be brought into compliance with this section, all adverse impacts must be mitigated. Explain in detail the exact measures that must be implemented to mitigate for the impact or effect, including the timeline for implementation. This information will be automatically included in the Mitigation summary for the

environmental review. If negative effects cannot be mitigated, cancel the project using the button at the bottom of this screen.

Mitigation/minimization measures not required as the project activities are not substantial improvement and the building footprint is not being increased. Which of the following mitigation/minimization measures have been identified for this project in the 8-Step or 5-Step Process? Select all that apply.

Permeable surfaces

Natural landscape enhancements that maintain or restore natural hydrology

Planting or restoring native plant species

Bioswales

Evapotranspiration

Stormwater capture and reuse

Green or vegetative roofs with drainage provisions

Natural Resources Conservation Service conservation easements or similar easements

Floodproofing of structures

Elevating structures including freeboarding above the required base flood elevations

✓ Other

Screen Summary

Compliance Determination

Flood Map Number 72000C1105H, effective on 4/19/2005: This project is located in a 100-year floodplain. The 5-Step Process is applicable per 55.12(a)(1-4). With the 5-Step Process the project will be in compliance with Executive Order 11988.

Supporting documentation

PR-SBF-08914 ABFE.pdf Flood 5-Step PR-SBF-08914.docx

Are formal compliance steps or mitigation required?

✓ Yes

No

Historic Preservation

| General requirements | Legislation | Regulation |
|-----------------------|--------------------|---|
| Regulations under | Section 106 of the | 36 CFR 800 "Protection of Historic |
| Section 106 of the | National Historic | Properties" |
| National Historic | Preservation Act | https://www.govinfo.gov/content/pkg/CF |
| Preservation Act | (16 U.S.C. 470f) | R-2012-title36-vol3/pdf/CFR-2012-title36- |
| (NHPA) require a | | vol3-part800.pdf |
| consultative process | | |
| to identify historic | | |
| properties, assess | | |
| project impacts on | | |
| them, and avoid, | | |
| minimize, or mitigate | | |
| adverse effects | | |

Threshold

Is Section 106 review required for your project?

No, because the project consists solely of activities listed as exempt in a Programmatic Agreement (PA). (See the PA Database to find applicable PAs.) No, because the project consists solely of activities included in a No Potential to Cause Effects memo or other determination [36 CFR 800.3(a)(1)].

✓ Yes, because the project includes activities with potential to cause effects (direct or indirect).

Step 1 – Initiate Consultation Select all consulting parties below (check all that apply):

✓ State Historic Preservation Offer (SHPO) Completed

Indian Tribes, including Tribal Historic Preservation Officers (THPOs) or Native Hawaiian Organizations (NHOs)

Other Consulting Parties

Describe the process of selecting consulting parties and initiating consultation here:

Only SHPO was consulted as No Historic Properties Affected was determined and no Tribal Lands were identified.

Document and upload all correspondence, notices and notes (including comments and objections received below).

Was the Section 106 Lender Delegation Memo used for Section 106 consultation?

Yes

No

Step 2 – Identify and Evaluate Historic Properties

1. Define the Area of Potential Effect (APE), either by entering the address(es) or uploading a map depicting the APE below:

98 Calle Guillermo Esteves, Jayuya, Pr 00664

In the chart below, list historic properties identified and evaluated in the APE. Every historic property that may be affected by the project should be included in the chart.

Upload the documentation (survey forms, Register nominations, concurrence(s) and/or objection(s), notes, and photos) that justify your National Register Status determination below.

| Address / Location | National Register | SHPO Concurrence | Sensitive |
|--------------------|-------------------|------------------|-------------|
| / District | Status | | Information |

Additional Notes:

No Historic Properties present within the APE.

2. Was a survey of historic buildings and/or archeological sites done as part of the project?

Yes

✓ No

Step 3 – Assess Effects of the Project on Historic Properties

Only properties that are listed on or eligible for the National Register of Historic Places receive further consideration under Section 106. Assess the effect(s) of the project by applying the

Criteria of Adverse Effect. (36 CFR 800.5)] Consider direct and indirect effects as applicable as per guidance on direct and indirect effects.

Choose one of the findings below - No Historic Properties Affected, No Adverse Effect, or Adverse Effect; and seek concurrence from consulting parties.

✓ No Historic Properties Affected

Based on the response, the review is in compliance with this section. Document and upload concurrence(s) or objection(s) below.

Document reason for finding:

✓ No historic properties present.

Historic properties present, but project will have no effect upon them.

No Adverse Effect

Adverse Effect

Screen Summary

Compliance Determination

(ca. 1960) Based on Section 106 consultation there are No Historic Properties Affected because there are no historic properties present. The project is in compliance with Section 106.

Supporting documentation

PR-SBF-08914 SHPO Package.pdf PR-SBF-08914 Historic.pdf

Are formal compliance steps or mitigation required?

Yes

Noise Abatement and Control

| General requirements | Legislation | Regulation |
|---------------------------------|---------------------------------|-----------------|
| HUD's noise regulations protect | Noise Control Act of 1972 | Title 24 CFR 51 |
| residential properties from | | Subpart B |
| excessive noise exposure. HUD | General Services Administration | |
| encourages mitigation as | Federal Management Circular | |
| appropriate. | 75-2: "Compatible Land Uses at | |
| | Federal Airfields" | |

1. What activities does your project involve? Check all that apply:

New construction for residential use

Rehabilitation of an existing residential property

A research demonstration project which does not result in new construction or reconstruction

An interstate land sales registration

Any timely emergency assistance under disaster assistance provision or appropriations which are provided to save lives, protect property, protect public health and safety, remove debris and wreckage, or assistance that has the effect of restoring facilities substantially as they existed prior to the disaster

✓ None of the above

Screen Summary

Compliance Determination

Based on the project description, this project includes no activities that would require further evaluation under HUD's noise regulation. The project is in compliance with HUD's Noise regulation.

Supporting documentation

Are formal compliance steps or mitigation required?

Yes

Sole Source Aquifers

| General requirements | Legislation | Regulation |
|---------------------------------------|------------------------|-----------------|
| The Safe Drinking Water Act of 1974 | Safe Drinking Water | 40 CFR Part 149 |
| protects drinking water systems | Act of 1974 (42 U.S.C. | |
| which are the sole or principal | 201, 300f et seq., and | |
| drinking water source for an area | 21 U.S.C. 349) | |
| and which, if contaminated, would | | |
| create a significant hazard to public | | |
| health. | | |

| 1. | Does the project consist solely of acquisition, leasing, or rehabilitation of an existing |
|----------|---|
| building | g(s)? |

✓ Yes

Based on the response, the review is in compliance with this section.

No

Screen Summary

Compliance Determination

According to EPA, there are no sole source aquifers in Puerto Rico. Based on the project description, the project consists of activities that are unlikely to have an adverse impact on groundwater resources. The project is in compliance with Sole Source Aquifer requirements.

Supporting documentation

Are formal compliance steps or mitigation required?

Yes

√ No.

Wetlands Protection

| General requirements | Legislation | Regulation |
|--|-----------------|---------------------|
| Executive Order 11990 discourages direct or | Executive Order | 24 CFR 55.20 can be |
| indirect support of new construction impacting | 11990 | used for general |
| wetlands wherever there is a practicable | | guidance regarding |
| alternative. The Fish and Wildlife Service's | | the 8 Step Process. |
| National Wetlands Inventory can be used as a | | |
| primary screening tool, but observed or known | | |
| wetlands not indicated on NWI maps must also | | |
| be processed Off-site impacts that result in | | |
| draining, impounding, or destroying wetlands | | |
| must also be processed. | | |

1. Does this project involve new construction as defined in Executive Order 11990, expansion of a building's footprint, or ground disturbance? The term "new construction" shall include draining, dredging, channelizing, filling, diking, impounding, and related activities and any structures or facilities begun or authorized after the effective date of the Order

✓ No

Based on the response, the review is in compliance with this section.

Yes

Screen Summary

Compliance Determination

Based on the project description this project includes no activities that would require further evaluation under this section. The project is in compliance with Executive Order 11990.

Supporting documentation

PR-SBF-08914 Wetlands.pdf

Are formal compliance steps or mitigation required?

Yes

√ No

Wild and Scenic Rivers Act

| General requirements | Legislation | Regulation |
|------------------------------------|---------------------------------|-----------------|
| The Wild and Scenic Rivers Act | The Wild and Scenic Rivers | 36 CFR Part 297 |
| provides federal protection for | Act (16 U.S.C. 1271-1287), | |
| certain free-flowing, wild, scenic | particularly section 7(b) and | |
| and recreational rivers | (c) (16 U.S.C. 1278(b) and (c)) | |
| designated as components or | | |
| potential components of the | | |
| National Wild and Scenic Rivers | | |
| System (NWSRS) from the effects | | |
| of construction or development. | | |

1. Is your project within proximity of a NWSRS river?

✓ No

Yes, the project is in proximity of a Designated Wild and Scenic River or Study Wild and Scenic River.

Yes, the project is in proximity of a Nationwide Rivers Inventory (NRI) River.

Screen Summary

Compliance Determination

The project is located 53 Miles from the nearest Wild and Scenic River. This project is not within proximity of a NWSRS river. The project is in compliance with the Wild and Scenic Rivers Act.

Supporting documentation

Are formal compliance steps or mitigation required?

Yes

Environmental Justice

| General requirements | Legislation | Regulation |
|-------------------------------|-----------------------|------------|
| Determine if the project | Executive Order 12898 | |
| creates adverse environmental | | |
| impacts upon a low-income or | | |
| minority community. If it | | |
| does, engage the community | | |
| in meaningful participation | | |
| about mitigating the impacts | | |
| or move the project. | | |

HUD strongly encourages starting the Environmental Justice analysis only after all other laws and authorities, including Environmental Assessment factors if necessary, have been completed.

1. Were any adverse environmental impacts identified in any other compliance review portion of this project's total environmental review?

Yes



Based on the response, the review is in compliance with this section.

Screen Summary

Compliance Determination

No adverse environmental impacts were identified in the project's total environmental review. The project is in compliance with Executive Order 12898.

Supporting documentation

Are formal compliance steps or mitigation required?

Yes

√ No



Self-Certification

http://www.fws.gov/caribbean/ES/Index.html

Endangered Species Act Certification

The U.S. Fish and Wildlife Service, Caribbean Ecological Services Field Office developed a Blanket Clearance Letter in compliance with Endangered Species Act of 1973, as amended, and the Fish and Wildlife Coordination Act for federally funded projects.

The Service determined that projects in compliance with the following criteria are not likely to adversely affect federally-listed species.

Puerto Rico Department of Housing (PRDOH) certifies that the following project Jaime O. RIvera Sotomayor DBA Bufete Rivera Sotomayor PR-SBF-08914 consisting of installation of two new air conditioning units and a new portable generator located at 98 CALLE GUILLERMO ESTEVES Jayuya, PR 00664, complies with:

| Check | Project Criteria |
|-------|--|
| | 1. Street resurfacing. |
| | 2. Construction of gutters and sidewalks along existing roads. |
| | 3. Reconstruction or emergency repairs of existing buildings, facilities and homes. |
| | 4. Rehabilitation of existing occupied single-family homes, and buildings; provided that equipment storage or staging areas are not located on vacant property harboring a wetland and/or forested vegetation and that the lighting associated to the new facilities is not visible directly or indirectly from a beach. |
| | 5. Demolition of dilapidated single-family homes or buildings; provided that the demolition debris is disposed in certified receiving facilities; equipment storage or staging areas are not located on vacant property harboring a wetland and/or forested vegetation. |
| | 6. Rebuilding of demolished single-family homes or buildings, provided that the new construction is within the existing footprint of the previous |

| | structure and/or within pre- existing grassed or paved areas, and that the lighting associated to the new facilities are not visible directly or indirectly from a beach. |
|---------|---|
| | 7. Activities within existing Right of Ways (ROWs) of roads, bridges and highways, when limited to actions that do not involve cutting native vegetation or mayor earth moving; and are not located within, or adjacent to, drainages, wetlands, or aquatic systems. These activities include the installation of potable water and sanitary pipelines. |
| | 8. Improvements to existing recreational facilities, including the installation of roofs to existing basketball courts, provided that the lighting associated to the facilities are not visible directly or indirectly from the beach. |
| | 9. Construction of electric underground systems in existing towns and communities, provided that the property is not a wetland area and the lighting associated to the facilities are not visible directly or indirectly from the beach. |
| <u></u> | 10. Construction of facilities on vacant properties covered with grasses in urban areas, provided that the lighting associated to the facilities are not visible directly or indirectly from the beach. |
| | 11. Construction of houses, buildings or acquiring lands in urban areas covered by grass for relocation of low-income families and/or facilities that have been affected by weather conditions. |

Ángel G. López-Guzmán Deputy Director

Permits and Environmental Compliance Division

Office of Disaster Recovery

Address: P.O. Box 21365 San Juan, PR 00928 Telephone and Ext: 787-274-2527 ext. 4320 Email: environmentcdbg@vivienda.pr.gov



United States Department of the Interior



FISH AND WILDLIFE SERVICE

Caribbean Ecological Services
Field Office
P.O. Box 491
Boqueron, PR 00622
JAN 1 4 2013

In Reply Refer To: FWS/R4/CESFO/BKT/HUD

Mr. Efrain Maldonado
Field Office Director
U.S. Department of Housing and Urban Development
235 Federico Costa Street, Suite 200
San Juan. Puerto Rico 00918

Re: Blanket Clearance Letter for Federally sponsored projects, Housing and Urban Development

Dear Mr. Maldonado:

The U.S. Fish and Wildlife Service (USFWS) is one of two lead Federal Agencies responsible for the protection and conservation of Federal Trust Resources, including threatened or endangered species listed under the Endangered Species Act of 1973 (16 U.S.C. 1531 et seq.) (ESA). In the U.S. Caribbean, the USFWS has jurisdiction over terrestrial plants and animals, the Antillean manatee and sea turtles when nesting. The National Marine Fisheries Service has jurisdiction over marine species, except for the manatee. The ESA directs all Federal agencies to participate in conserving these species. Specially, section 7 of the ESA requires Federal agencies to consult with the USFWS to ensure that actions they fund authorize, permit, or otherwise carry out will not jeopardize the continued existence of any listed species or adversely modify designated critical habitat. The USFWS issued regulations in 1986 detailing the consultation process. As part of this consultation process, the USFWS review development projects to assist Federal agencies on the compliance of the ESA.

The U.S. Department of Housing and Urban Development (HUD) typically allocate grant funds for rural and urban development projects. Obligations under the ESA, as well as the National Environmental Policy Act (NEPA), require HUD to perform consultation and an environmental impact review prior to the project's authorization. Primarily, these projects involve repair or reconstruction of existing facilities associated with developed land.

In order to expedite the consultation process, the Caribbean Ecological Services Field Office has developed this Blanket Clearance Letter (BCL) to cover for activities and projects that typically result in no adverse effects to federally-listed species under our jurisdiction. If projects comply with the project criteria discussed below, no further consultation with the USFWS is needed.

Project Criteria

- 1. Street resurfacing.
- 2. Construction of gutters and sidewalks along existing roads.
- Reconstruction or emergency repairs of existing buildings, facilities and homes.
- 4. Rehabilitation of existing occupied single family homes, and buildings; provided that equipment storage or staging areas are not located on vacant property harboring a wetland and/or forested vegetation and that the lighting associated to the new facilities is not visible directly or indirectly from a beach.
- Demolition of dilapidated single family homes or buildings; provided that the demolition debris is disposed in certified receiving facilities; equipment storage or staging areas are not located on vacant property harboring a wetland and/or forested vegetation.
- 6. Rebuilding of demolished single family homes or buildings, provided that the new construction is within the existing footprint of the previous structure and/or within pre-existing grassed or paved areas, and that the lighting associated to the new facilities are not visible directly or indirectly from a beach.
- 7. Activities within existing Right of Ways (ROWs) of roads, bridges and highways, when limited to actions that do not involve cutting native vegetation or mayor earth moving; and are not located within, or adjacent to, drainages, wetlands, or aquatic systems. These activities include the installation of potable water and sanitary pipelines.
- 8. Improvements to existing recreational facilities, including the installation of roofs to existing basketball courts, provided that the lighting associated to the facilities are not visible directly or indirectly from the beach.
- Construction of electric underground systems in existing towns and communities, provided that the property is not a wetland area and the lighting associated to the facilities are not visible directly or indirectly from the beach.
- 10. Construction of facilities on vacant properties covered with grasses in urban areas, provided that the lighting associated to the facilities are not visible directly or indirectly from the beach.
- 11. Construction of houses, buildings or acquiring lands in urban areas covered by grass for relocation of low income families and/or facilities that have been affected by weather conditions.

Determination:

Based on the nature of the projects described above and habitat characteristics described on project criteria, we have determined that the actions and type of projects described above may be conducted within this BCL without adversely affecting federally-listed

Mr. Maldonado

species under our jurisdiction. Thus, consultation under Section 7 of the Endangered Species Act is not required.

In all situations, HUD, and the municipalities are expected to implement Best Management Practices, where applicable, to ensure that impacts from erosion and stream sedimentation are appropriately minimized.

The Service encourages your agency to enhance the conservation of our trust resources (i.e.; listed species, wetlands, aquatic habitats, migratory birds and marine mammals). We therefore, provide the following recommendations that have proven to help in this way.

Water Crossing Structures:

- 1. Use of bottomless culverts or single span bridges instead of traditional box or RCP culverts or any other water crossing structure that impacts the stream bottom, particularly in streams which support native fish. The use of bottomless culverts or a short span bridge would provide a more stable crossing and would not alter the stream habitat. However, if bottomless structures or bridges are not feasible due to cost or engineering constraints, we recommend the following criteria be used to maintain good habitat in the streams:
 - a. The stream should not be widened to fit the bridge since this can lead to sedimentation during low flows and possible bank erosion during high flows. Rather, the bridge should be designed to fit the stream channel at the point of crossing. Culverts should be sized to carry natural bank full flow. Additional flow can be capture by culverts placed at a higher elevation so as not to impact bank full flows.
 - b. Bridge abutments, wing walls or any other structures should not intrude into the active stream channel.
 - c. All culvert footings must be countersunk into the stream channel at both the invert and outlet ends at a minimum of 10% of the culvert height. This will align the water crossing structure with the slope of the stream.
 - d. Waterways must not be blocked as to impede the free movement of water and fish. Materials moved during construction, such as grubbing, earth fills, and earth cut materials must not be piled where they can fall back into the stream and block the drainage courses.
 - e. Appropriate erosion and/or sedimentation controls measures are to be undertaken to protect water quality until riverbanks are re-vegetated. It has been our experience that appropriate erosion and/or sedimentation control measures are not implemented properly by project contractors. In order to function properly, silt fences need to be buried 6" (proper depth is marked by a line on the silt fence) and supported at regular intervals by wood stakes. For that reason we are recommending that

- the enclosed drawing of proper silt fence installation is included in all final project construction plans.
- f. Upon completion of a water crossing construction, any temporary fill, must be removed from the construction area and disposed in a landfill.

Limitations:

Actions that do not meet the above project criteria, such as actions requiring placement of fill, disturbance, or modification to land outside of an existing access road or ROW; actions that occur on vacant property harboring a wetland and/or forest vegetation; actions requiring excavation, clearing of native vegetation, or alteration of storm water drainage patterns; or actions that require lighting which can be directly or indirectly seen from a beach, must be individually coordinated through the Caribbean Ecological Services Field Office and will be evaluated on a case by case basis.

The Service reserves the right to revoke or modify this BCL if:

- New information reveals that the categories of work covered in this BCL may affect listed or designated critical habitat in a manner, or to an extent, not previously considered.
- 2. The categories of work included in this BCL are subsequently modified to include activities not considered in this review.
- New species are listed or critical habitat designated that may be affected.

It is our mission to work with others, to conserve, protect and enhance fish wildlife and plants and their habitats for the continuing benefit of our people.

To obtain additional information on threatened and endangered species, you may visit our website http://www.fws.gov/caribbean/ES where you will also find the Map of the Species by Municipality and the Map of Critical Habitat. The USFWS has also developed a web based tool called IPac. Please visit http://www.ecos.fws.gov/ipac and familiarize yourself with the features we offer. We encourage you to begin your project planning process by requesting an **Official Species List** for your individual project that will include all species that may occur in the vicinity of the action area and includes a map of the action area. The site will also identify designated critical habitat, or other natural resources of concern that may be affected by your proposed project. At this time, best management practices or conservation measures are not available at the site but we expect the site to continue growing in its offering.

These maps provide information on the species/habitat relations within a municipality and could provide the applicants an insight if the proposed action is covered under this BCL or may affect a species, thus requiring individual review.

Mr. Maldonado 5

If you have any additional question regarding this BCL, please do not hesitate to contact Marelisa Rivera, Deputy Field Supervisor, at 787-851-7297 extension 206.

Sincerely yours,

Edwin E. Muñiz

Field Supervisor

Enclosures (Fact Sheets)

cc: OCAM, San Juan

Office of Federal Funds, 78 Municipalities of Puerto Rico

AAA PRFAA

DNER



Ecological Services in the Caribbean

Caribbean Field Office

Project evaluation



Our mission is to conserve, protect and enhance fish and wildlife and their habitats through consultation, cooperation and communication for the continuing benefit of the American people.

Legal authorities:

- Endangered Species Act (ESA)
- Fish and Wildlife Coordination Act
- Migratory Bird Treaty Act
- Coastal Barriers Act

Roles and Responsibilities:


- Provide technical assistance to Federal and Commonwealth agencies to minimize possible impacts of land and water projects to our trust resources
 - *Wetlands and other aquatic habitats
 - *Endangered Species and their habitats
 - *Migratory Birds
 - *Critical Wildlife Areas
 - *Coastal Barriers
- Assist with ESA Section 7 compliance through informal and formal consultation processes

How do we assist others?

- Determine presence / absence of wetland resources, threatened and endangered species habitat, coastal barriers, important wildlife areas within the action area
- Evaluate possible direct, indirect and cumulative impacts
- Provide conservation recommendations to avoid, minimize and/or mitigate impacts
- General recommendations for habitat enhancement

Minimum requirements for the evaluation of projects:

- An 8.5 by 11 inch copy of the specific site location on a USGS topographic map (1:20,000) marked with an arrow (
- Project description
- Aerial photo of the project site
- Latitude and Longitude (degrees, minutes and seconds or decimal degrees)
- Environmental Documents (EA and EIS)
- Specific studies (by qualified personnel)



For more information: US Fish and Wildlife Service Caribbean Field Office Raod 301, Km. 5.1 Bo. Corozo Boquerón, PR 00622 http://www.fws.gov/caribbean/es



Caribbean Ecological Services Field Office

Endangered Species Lists Using Web-based Tools

The U.S. Fish and Wildlife Service's Caribbean Ecological Services Field Office (CESFO) provides technical assistance to private individuals and organizations, as well as Federal, state, and local agencies pursuant to the Endangered Species Act of 1973 (ESA) (87 Stat. 884, as amended; 16 U.S.C. 1531 et seq.). To assist project sponsors or applicants with the process of determining whether a Federally-listed species and/or "critical habitat" may occur within their proposed project area, we have developed Web-based tools. These tools were developed primarily to assist Federal agencies that are consulting with us under Section 7(a)(2) of the Endangered Species Act (ESA) (87 Stat. 884, as amended; 16 U.S.C. 1531 et seq.).

IPaC. The US Fish& Wildlife Service (USFWS) has a tool named IPaC. IPaC stands for Information, Planning. and Conservation. This system is designed for easy. public access to the natural resources information for which the USFWS has trust or regulatory responsibility. Examples include Threatened and Endangered species, migratory birds, National Refuge lands, Coastal Barrier Resource Units, and the management of invasive species. One of the primary goals of the IPaC system is to provide information in a manner that assists individuals in planning their activities within the context of natural resource conservation. The IPaC system also assists people through the various regulatory consultation, permitting and approval processes administered by the USFWS, helping achieve more effective and efficient results for both the project proponents and natural resources. Through IPaC, you can get a preliminary USFWS species list in addition to links to species life history information, the USFWS Migratory Bird program, and more. You can access **IPaC** http://ecos.fws.gov/ipac

CESFO List of Threatened & Endangered Species and Critical Habitat Designations: CESFO has developed another tool (Species Map) that can be used as a quick reference to find out where the Federally-listed species





are known to occur, as well as those likely to occur, in any given municipality in Puerto Rico and island in the

U.S. Virgin islands. It identifies general areas where the species may be located. However, it does not represent the absolute distribution of the species and does not constitute a recommendation or comment issued by our agency in reference to a proposed project. This list represents the best available information regarding known or likely occurrences of Federally-listed species and is subject to change as new information becomes available. You can access this database at http://www.fws.gov/caribbean/es/PDF/Map/pdf



Be aware that Section 9 of the ESA prohibits unauthorized taking of listed species and applies to Federal and non-Federal activities. Under the Act, it is illegal for any person subject to the jurisdiction of the United States to take (includes harass, harm, pursue, hunt, shoot, wound, kill, trap, capture, or collect; or to attempt any of these), import or export, ship in interstate or foreign commerce in the course of commercial activity, or sell or offer for sale in interstate or foreign commerce any endangered fish or wildlife species and most threatened fish and wildlife species. It is also illegal to possess, sell, deliver, carry, transport, or ship any such wildlife that has been taken illegally. "Harm" includes any act which actually kills or injures fish or wildlife, and case law has clarified that such acts may include significant habitat modification or degradation that significantly impairs

essential behavioral patterns of fish or wildlife. For projects not authorized, funded, or carried out by a Federal agency, consultation with the Service pursuant to Section 7(a)(2) of the ESA is not required. However, no person is authorized to "take¹" any listed species without appropriate authorizations from the Service. Therefore, we provide technical assistance to individuals and agencies to assist with project planning to avoid the potential for "take," or when appropriate, to provide assistance with their application for an incidental take permit pursuant to Section 10(a)(1)(B) of the ESA.

If the project is within the distribution of the species, additional information may be needed to determine the presence of habitat. In some cases, specialized surveys may be needed to determine the presence or absence of the species in a particular area.

For additional information on fish and wildlife resources or State-listed species, we suggest contacting the Puerto Rico Department of Natural and Environmental Resources and the U.S. Virgin Islands Department of Planning and Natural Resources.

For further assistance, please feel free to contact us at (787) 851-7297 or visit our Web page at www.fws.gov/caribbean/es if you need further assistance.

For further information visit our national websites at:

http://www.fws.gov http://ecos.fws.gov







Consultations with Federal Agencies

Section 7 of the Endangered Species Act

The purposes of the Endangered Species Act are to provide a means for conserving the ecosystems upon which endangered and threatened species depend and a program for the conservation of such species. The ESA directs all Federal agencies to participate in conserving these species. Specifically, section 7 (a)(1) of the ESA charges Federal agencies to aid in the conservation of listed species, and section 7 (a)(2) requires the agencies to ensure that their activities are not likely to jeopardize the continued existence of listed species or adversely modify designated critical habitats.

How does the consultation process support the recovery of species and their ecosystems?

The Endangered Species Program of the U.S. Fish and Wildlife Service uses section 7 tools in partnership with other Service programs and other Federal agencies to collaboratively solve conservation challenges, as well as create opportunities, using section 7 consultations, to recover the ecosystems of listed species. Consultations also provide ways to implement recovery tasks by addressing threats to listed species that may result from Federal agency programs and activities.

What is the consultation process that occurs under section 7(a)(2)?

The provision under section 7 that is most often associated with the Service and other Federal agencies is section 7(a)(2). It requires Federal agencies to consult with the Service to ensure that actions they fund, authorize, permit, or otherwise carry out will not jeopardize the continued existence of any listed species or adversely modify designated critical habitats. The



In response to requests for consultations from the U. S. Coast Guard with regard to manatees and sea turtles, the South Florida Office of the U. S. Fish and Wildlife Service has provided guidance about events such as firework displays, regattas, boat parades and races, and fishing tournaments.

Service issued regulations in 1986 detailing the consultation process, and we have since completed a handbook describing the process in detail. The handbook is available on our web site at http://www.fws.gov/endangered/esa-library/pdf/esa section7 handbook.pdf.

What is the Service doing to facilitate the consultation process?

Designing projects in ways that are compatible with the conservation needs of listed species and their ecosystems is among the most effective methods of ensuring a more rapid and efficient section 7 consultation process, as well as species' recovery. The Information, Planning, and Conservation System is an emerging tool for action agencies, their applicants, and other project proponents to use

during the initial phases of project development and assessment. The system will allow for more effective integration of listed resource conservation needs and the eventual streamlining of section 7(a)(2) consultation.

How does a consultation get started?

Early coordination is one of the most effective methods of (1) streamlining section 7 consultation, (2) reducing the need to make project modifications during the consultation process, and (3) improving the ability of section 7 to fulfill its role as a recovery tool. Federal agencies, applicants, and the Service engage in early coordination to develop methods of integrating proposed activities with the conservation needs of listed resources before the proposed actions are fully designed.

Before initiating an action, the Federal agency or its non-Federal permit applicant should coordinate with the Service as to the species that may be within their action area. If a listed species is present, the Federal agency must determine whether the project may affect it. If so, consultation may be required. If the action agency determines (and the Service agrees) that the project is not likely to adversely affect a listed species or designated critical habitat, and the Service concurs in writing, then the consultation (informal to this point) is concluded.

What happens if a Federal project may adversely affect a listed species?

If the Federal agency determines that a project is likely to adversely affect a listed species or designated critical habitat, the agency initiates formal consultation by providing information with regard to the nature of the anticipated effects. The ESA requires that consultation be completed within 90 days, and the regulations allow an additional 45 days for the Service to prepare a biological opinion. The analysis of whether or not the proposed action is likely to jeopardize the continued existence of the species or adversely modify designated critical habitat is contained in a biological opinion. If a jeopardy or adverse modification determination is made, the biological opinion must identify any reasonable and prudent alternatives that could allow the project to move forward.

The Service must anticipate any incidental take that may result from the proposed project and, provided that such take will not jeopardize the continued existence of the listed species, authorize that take in an incidental take statement. The latter contains clear terms and conditions designed to reduce the impact of the anticipated take to the species involved. The authorization of incidental take is contingent upon the Federal agency carrying out the terms and conditions. If the Service issues either a non-jeopardy opinion or a jeopardy opinion that contains reasonable and prudent alternatives, it may include an incidental take statement.



This Louisiana black bear was one of the largest ever captured on Tensas River National Wildlife Refuge, weighing in at over 400 pounds. The bear was trapped using a leg-hold cable snare that does not injure the animal. The biological information obtained, including weight, sex, a tooth for aging, and other measurements, is part of the Service's ongoing research efforts to aid in the recovery of this threatened subspecies. Afterwards, the bear was released on site.

What is the consultation workload?

In Fiscal Year 2010, the Service assisted Federal agencies in carrying out their responsibilities under section 7 on more than 30,000 occasions. The vast majority of the workload was technical assistance to Federal agencies and informal consultations on actions that were not likely to adversely affect listed species or their designated critical habitat. A large percentage of projects, as initially planned, would have had adverse impacts to listed species, but were dealt with through informal consultation. In these situations, the Federal agency made changes to the project design so that adverse impacts to listed species were avoided.

What type of guidance is available for other Federal agencies?

Guidance is available on our section 7 web site at http://www.fws.gov/endangered/what-we-do/consultations-overview.html. Please call us at 703-358-2171 if you have any questions, or see our Endangered Species Program Contacts at http://www.fws.gov/endangered/regions/index.html to locate a Service office in your area.

U. S. Fish and Wildlife Service Endangered Species Program 4401 N. Fairfax Drive, Room 420 Arlington, VA 22203 703-358-2171 http://www.fws.gov/endangered/

April 2011



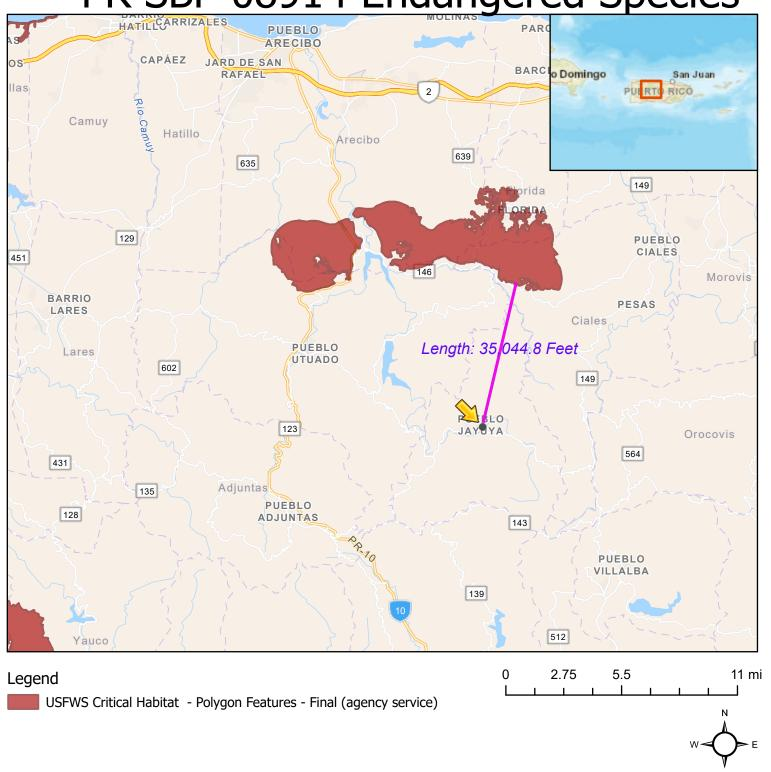
PR-SBF-08914 Location



Legend 0 0.01 0.02 0.04 mi



PR-SBF-08914 Endangered Species



Endangered Species Habitat

U.S. Fish and Wildlife Service

EXECUTIVE ORDER 11988 – FLOODPLAIN MANAGEMENT FIVE-STEP PROCESS AS PROVIDED BY 24 CFR §55.20 U.S. DEPARTMENT OF HOUSING AND URBAN DEVELOPMENT COMMUNITY DEVELOPMENT BLOCK GRANT – DISASTER RELIEF (CDBG-DR) PROGRAM

Puerto Rico Department of Housing (PRDOH)
Small Business Financing (SBF) Program Project No. PR-SBF-08914
Jaime O. RIvera Sotomayor DBA Bufete Rivera Sotomayor

Step 1: Determine whether the action is located in a 100-year floodplain (or a 500-year floodplain for critical actions).

The proposed project is intended to renovate the building as part of the Economic Development portion of the CDBG-DR grant. The renovation is intended to install two new air conditioning units and a new portable generator for the Small Business. The project is located at 98 CALLE GUILLERMO ESTEVES Jayuya, PR 00664. The Tax Parcel ID of the site is 216-096-031-04-001. The Latitude is 18.218068 and the Longitude is -66.593225. The project is located entirely within the 100-year floodplain. The property is shown as being within Zone A on the Advisory Base Flood Elevation (ABFE) Map.

Executive Order (EO) 11988 within HUD Regulations 24 CFR Part 55 details floodplain management. The purpose of EO 11988 is "to avoid to the extent possible the long- and short-term adverse impacts associated with the occupancy and modification of floodplains and to avoid direct or indirect support of floodplain development wherever there is a practicable alternative." The project is located within the 100-year floodplain and for this reason, EO 11988 applies. The subject unit occupies 2, 673 square feet of the floodplain. An evaluation of direct and indirect impacts associated with construction, occupancy, and modification of the floodplain is required.

The project is a renovation of a non-residential structure. The renovation is not considered substantial improvement in accordance with 24 CFR 55.2 nor is the footprint increased; therefore, per 24 CFR 55.12(a)(4), public notification of the proposed activity (Step 2), identification and evaluation of practicable alternatives (Step 3) and the determination of no practicable alternative and publication of a final notice (Step 7) do not need to be conducted.

Step 2: Notify the public for early review of the proposal and involve the affected and interested public in the decision-making process.

The project is a renovation of a non-residential building. The building renovation is not considered substantial improvement and the building footprint is not being increased; therefore, per 24 CFR 55.12(a) (4), public notification of the proposed activity (Step 2 of the 8-Step Process) does not need to be conducted.

Step 3: Identify and evaluate practicable alternatives to locating in the base floodplain.

The project is a renovation of a non-residential building. The structure is not undergoing substantial improvement nor is the footprint increasing, therefore, per 24 CFR 55.12(a)(4), identification and evaluation of practicable alternatives to the proposed activity (Step 3 of the 8-Step Process) does not need to be conducted.

Step 4: Identify Potential Direct and Indirect Impacts of Associated with Floodplain Development.

The HUD-funded SBF program is intended to provide economic stimulus to Small Businesses for economic development. HUD's regulations limit what actions can be considered under the SBF program, including prohibition of any construction in the floodway. Descriptions of the potential impacts from the proposed action is below:

 Option A (Proposed Action) – This option would involve renovation of the non-residential building. The building is not undergoing substantial improvement and the footprint is not being increased; therefore, elevation is not required. The proposal does include installation of two new air conditioning units and a new portable generator with no ground disturbance.

Step 5: Where practicable, design or modify the proposed action to minimize the potential adverse impacts to lives, property, and natural values within the floodplain and to restore, and preserve the values of the floodplain.

The PRDOH and the Puerto Rico Permits Management Office requires elevation or flood proofing of all "substantially damaged or improved" structures in the floodplain. When followed, these regulations will reduce the threat of flooding damage to properties located in the floodplain and reduce the impact of development on the floodplain. Applicants are required to adhere to the most recent floodplain elevation levels when considering reconstruction of their "substantially damaged or improved" property. It is noted; however, that because the property is not to be substantially improved and the footprint of the structure is not increased, floodplain management options are not required.

Step 6: Reevaluate the Proposed Action.

Option A would involve renovation of the non-residential building. This option would not adversely impact the floodplain and would help the small business benefit as part of the economic recovery needed because of Hurricanes Irma and Maria. This meets the program goals of revitalizing and supporting the economic development and recovery of Puerto Rico.

Step 7: Determination of No Practicable Alternative.

The project is a renovation of a non-residential structure. The structure is not undergoing substantial improvement nor is the footprint of the structure expanding; therefore, per 24 CFR 55.12(a)(4), the determination of no practicable alternative and publication of a final notice (Step 7 of the 8-Step Process) does not need to be conducted.

Step 8: Implement the Proposed Action

Step eight is implementation of the proposed action. The PRDOH will ensure that all measures prescribed in the steps above will be followed, as required.

| FRS ID | Name | Location | Municipio | Lat | Long | Туре |
|--------------|--|-------------------------------------|-----------|-----------|------------|----------|
| 110070523660 | ABANDONED INDUSTRIAL BUILDING | PR-#189 KM. 3.3 ANTIGUA VIA. STREET | JAYUYA | 18.220833 | -66.590149 | ACRES |
| 110007816417 | PR PUBLIC HOUSING ADMIN LA MONTANA | STATE RD PR 144 KM 4.4 | JAYUYA | 18.217791 | -66.598781 | RCRAINFO |
| 110000580648 | BAXTER HEALTHCARE | CARRETERA #144 KM 20.6 | JAYUYA | 18.21695 | -66.599138 | AIR |
| 110000580648 | BAXTER HEALTHCARE OF PUERTO RICO | 250 STATE RD 144 KM 20.6 | JAYUYA | 18.21695 | -66.599138 | TRIS |
| 110000580648 | BAXTER HEALTHCARE PR JAYUYA OPERATIONS | STATE RD 144 KM 20.6 | JAYUYA | 18.21695 | -66.599138 | RCRAINFO |
| 110000580648 | TRAVENOL LABORATORIES INC | RD 144 KM 20.6 | JAYUYA | 18.21695 | -66.599138 | RCRAINFO |
| 110000580648 | BAXTER HEALTHCARE OF PUERTO RICO – JAYUYA OPER | STATE ROAD 144 KM. 20.6 | JAYUYA | 18.21695 | -66.599138 | NPDES |

| Report | Distance (ft) | Impact |
|--|---------------|----------------------|
| https://echo.epa.gov/detailed-facility-report?fid=110070523660 | 1,465.55 | Cleared Via Distance |
| https://echo.epa.gov/detailed-facility-report?fid=110007816417 | 1,931.13 | Cleared Via Distance |
| https://echo.epa.gov/detailed-facility-report?fid=110000580648 | 2,090.65 | Cleared Via Distance |
| https://echo.epa.gov/detailed-facility-report?fid=110000580648 | 2,090.65 | Cleared Via Distance |
| https://echo.epa.gov/detailed-facility-report?fid=110000580648 | 2,090.65 | Cleared Via Distance |
| https://echo.epa.gov/detailed-facility-report?fid=110000580648 | 2,090.65 | Cleared Via Distance |
| https://echo.epa.gov/detailed-facility-report?fid=110000580648 | 2,090.65 | Cleared Via Distance |

9/11/2023, 6:00 PM 9/11/2023, 6:00 PM



GOVERNMENT OF PUERTO RICO

STATE HISTORIC PRESERVATION OFFICE

Executive Director I Carlos A. Rubio-Cancela I carubio@prshpo.pr.gov

Thursday, December 7, 2023

Lauren Bair Poche

HORNE- Architectural Historian Manager 10000 Perkins Rowe, Suite 610 Bldg. G Baton Rouge, LA 70810

SHPO: 11-06-23-02 PR-SBF-08914 JAIME O. RIVERA SOTOMAYOR DBA BUFETE RIVERA SOTOMAYOR, 98 CALLE GUILLERMO ESTEVES, JAYUYA, PUERTO RICO

Dear Ms. Poche,

Our Office has received and reviewed the information submitted for the above referenced project in accordance with 54 USC 306108 (commonly known as Section 106 of the *National Historic Preservation Act, as amended)* and 36 CFR Part 800: *Protection of Historic Properties* from the Advisory Council on Historic Preservation.

Our records support your finding of no historic properties affected within the project's area of potential effects.

Please note that should the Agency discover other historic properties at any point during project implementation, you should notify the SHPO immediately. If you have any questions concerning our comments, do not hesitate to contact our Office.

Sincerely,

Carlos A. Rubio-Cancela

Carly affirer

State Historic Preservation Officer

CARC/GMO/MDT





November 6, 2023

Carlos A. Rubio Cancela State Historic Preservation Officer Puerto Rico State Historic Preservation Office Cuartel de Ballajá (Tercer Piso) San Juan, PR 00902-3935

Puerto Rico Disaster Recovery, CDBG-DR Program: Small Business Financing Program (SBF)

Section 106 NHPA Effect Determination Submittal – Case PR-SBF-08914, Jaime O. RIvera Sotomayor DBA Bufete Rivera Sotomayor, 98 Calle Guillermo Esteves, Jayuya, Puerto Rico – Jayuya Traditional Urban Center – *No Historic Properties Affected*

Dear Architect Rubio Cancela.

In accordance with Section 106 of the National Historic Preservation Act and its implementing regulations, 36 CFR Part 800, HORNE is providing information for your review and requesting your concurrence regarding the above-referenced projects on behalf of the Puerto Rico Department of Housing (PRDOH) and the Home Repair, Reconstruction, or Relocation (R3) Program. On February 9, 2018, an allocation of Community Development Block Grant - Disaster Recovery (CDBG-DR) funds was approved by the United States Department of Housing and Urban Development (HUD) under the Federal Register Volume 83, No. 28, 83 FR 5844, to assist the Commonwealth of Puerto Rico in meeting unmet needs in the wake of Hurricanes Irma and Maria. On August 14, 2018, an additional \$8.22 billion recovery allocation was allocated to Puerto Rico under the Federal Register Volume 83, No. 157, 83 FR 40314. With these funding allocations, the Puerto Rico Department of Housing (Housing) aims to lead a comprehensive and transparent recovery for the benefit of Puerto Rico residents.

On behalf of PRDOH and the subrecipient for the Small Business Financing Program (SBF), the Economic Development Bank for Puerto Rico, we are submitting documentation for the proposed improvements to the property at 98 Calle Guillermo Esteves in the Jayuya Traditional Urban Center, eligible for listing in the National Register of Historic Places. The proposed improvements by Jaime O. Rivera Sotomayor DBA Bufete Rivera Sotomayor are the installation of two new air conditioning units and a new portable generator. The new items will not be visible due to the set back of the building from the street. The Program has determined that the building itself is a non-contributing resource to the traditional urban center and that the proposed scope of work will result in no historic properties affected.



We look forward to your response. Please contact me with any questions or concerns by email at lauren.poche@horne.com or phone at 225-405-7676.

Kindest regards,

Lauren Bair Poche, M.A.

James B. Pocke

Architectural Historian, EHP Senior Manager

Attachments

SMALL BUSINESS FINANCING PROGRAM (SBF)
Section 106 NHPA Effect Determination

Subrecipient: Economic Development Bank for Puerto Rico

Program ID Number: PR-SBF-08914

Applicant: Jaime O. RIvera Sotomayor DBA Bufete Rivera Sotomayor

GOVERNMENT OF PUERTO RICO

Project Location: 98 Calle Guillermo Esteves, Jayuya, Pr 00664

Project Coordinates: 18.218094, -66.593185

TPID (Número de Catastro): 216-096-031-04-001

Type of Undertaking:

☐ Substantial Repair/Improvements
☐ New Construction

Construction Date (AH est.): ca. 1960

Property Size (acres): 0.16

SOI-Qualified Architect/Architectural Historian: Andrea McCarthy, M.A.

Date Reviewed: 10/25/2023

SOI-Qualified Archaeologist: n/a

Date Reviewed: n/a

In compliance with Section 106 of the National Historic Preservation Act (NHPA), the Program is responsible for identifying historic properties listed in the National Register of Historic Places (NRHP) and any properties not listed that would be considered eligible for listing that are located within the geographic area of potential effects (APE) of the proposed project and assessing the potential effects of its undertakings on these historic properties.

Project Description (Undertaking)

The project undertaking is for improvements to the subject building at 98 Calle Guillermo Esteves in the municipality of Jayuya. The proposed improvements are the installation of two new air conditioning units and a new portable generator. The new items will not be visible due to the set back of the building from the street.

Area of Potential Effects

As defined in 36 CFR §800.16(d), the area of potential effects (APE) is the geographic area or areas within which an undertaking may directly or indirectly cause changes in the character or use of historic properties if any such properties exist. Based on this definition and the nature and scope of the Undertaking, the Program has determined that the Direct APE for this project is the subject building located at 98 Calle Guillermo Esteves in Jayuya. The Indirect/Visual APE is defined as the viewshed of the proposed project. In this case, the equipment will not be visible from the adjacent properties.

PUERTO RICO 2017 DISASTER RECOVERY, CDBG-DR PROGRAM SMALL BUSINESS FINANCING PROGRAM (SBF)

Section 106 NHPA Effect Determination

Subrecipient: Economic Development Bank for Puerto Rico

Program ID Number: PR-SBF-08914

Applicant: Jaime O. RIvera Sotomayor DBA Bufete Rivera Sotomayor

Identification of Historic Properties - Archaeology

No ground disturbing activities are anticipated.

Identification of Historic Properties - Architecture

Existing information on previously identified historic properties has been reviewed to determine if any such properties are located within the APE of this undertaking. The review of this existing information, by a Program contracted Historic Preservation Specialist meeting the Secretary of the Interior's Professional Qualification Standards (36 CFR Part 61), shows that the project area is in the National Register of Historic Places (NRHP)-eligible Jayuya Traditional Urban Center. Jayuya is a small municipality founded in 1911 and located within the central mountainous region of Puerto Rico.

No NRHP-listed properties nor locally designated historic sites were identified within ¼ mile of the project area, however there are 12 individually significant properties. These are:

- 1) Edificio en Calle Catalino Figueroa 0.02 miles northeast
- 2) Edificio Luis Muñoz Rivera 0.03 miles northeast. Ca. 1930. Art Deco elements.

GOVERNMENT OF PUERTO RICO

- 3) Escuela Antonio R. Barceló 0.05 miles north-northeast.
- 4) Escuela Catalina Figueras 0.06 miles northeast
- 5) Teatro Dávila 0.07 miles east-northeast. Ca. 1940. Art Deco elements.
- 6) Plaza de Recreo 0.08 miles northeast
- 7) Parroquia Nuestra Señora de la Montserrate 0.10 miles northeast. Ca. 1930; original building by Archiect Francisco L. Porrata Dorio; wings added/designed by architect Miguel Ruiz Corraliza. Spanish Revival elements.
- 8) Hospital de Jayuya 0.10 miles North. Ca. 1923; designed by Archtiect Rafael Carmoega. Neoclassical elements.
- 9) Alcadía 0.10 miles west-northwest. Ca. 1911. Mixture of Moderne and Spanish Revival elements.
- 10) Casa en Avenida Vicens Núm 23 0.12 miles north-northwest. Ca. 1939. Single-family residence with Spanish Revival elements.
- 11) Escuela Agustín Oriz Rivera 0.15 miles west. Ca. 1940. Moderne elements.
- 12) Estación de Bomeros Unable to locate on maps but likely within ¼ mile of the subject property. Art Deco, ca. 1942-1955.

PUERTO RICO 2017 DISASTER RECOVERY, CDBG-DR PROGRAM SMALL BUSINESS FINANCING PROGRAM (SBF)
Section 106 NHPA Effect Determination



Subrecipient: Economic Development Bank for Puerto Rico

Program ID Number: PR-SBF-08914

Applicant: Jaime O. RIvera Sotomayor DBA Bufete Rivera Sotomayor

An examination of aerial imagery shows that a building was not present in 1959 aerial imagery, but a building at the front of the property was extant at that time. The subject building is visible by 1977; therefore, an estimated construction date of 1960 has been determined.

The subject building is a one-story concrete building on a slab foundation with a flat concrete roof. The building is set back significantly from the street, situated behind a large concrete pad. On the right of the façade there is a small entry porch protected by a concrete roof projection and surrounded by a metal railing. The building has jalousie windows protected by metal rejas. The building is surrounded by a concrete block fence around the sides and rear. The building does not have the architectural characteristics that would make it to contribute to the Jayuya Traditional Urban Center.

Determination

The following historic properties have been identified within the APE:

- Direct Effect:
 - o There are no historic properties within the Direct APE.
- Indirect Effect:
 - Jayuya Traditional Urban Center

The subject building is within the Jayuya Traditional Urban Center and does not contribute to the district. The only exterior work involves the installation of two new AC units and a portable generator. The equipment will not be visible to the adjacent properties due to the set back of the building and the concrete block wall that surrounds the rear and side elevations. Therefore, the Pprogram has made a determination of no historic properties affected for the proposed undertaking.

| PUERTO RICO 2017 DISASTER RECOVERY, CDBG-DR PROGRAM SMALL BUSINESS FINANCING PROGRAM (SBF) Section 106 NHPA Effect Determination | GOVERNMENT OF PUERTO RICO |
|--|---------------------------|
| Subrecipient: Economic Development Bank for Puerto Rico | |
| Program ID Number: PR-SBF-08914 | |
| Applicant: Jaime O. Rivera Sotomavor DBA Bufete Rivera Sotomavor | |

Recommendation

The Puerto Rico Department of Housing requests that the Puerto Rico SHPO concur that the following determination is appropriate for the undertaking (Choose One):

| ☑ No Historic Properties Affected | |
|------------------------------------|--|
| □ No Adverse Effect | |
| Condition (if applicable): | |
| ☐ Adverse Effect | |
| Proposed Resolution (if appliable) | |

This Section is to be Completed by SHPO Staff Only

| | - |
|--|-------------------------|
| The Puerto Rico State Historic Preservation Office has reviewed and: | d the above information |
| □ Concurs with the information provided. | |
| □ Does not concur with the information provided. | |
| Comments: | |
| Carlos Rubio-Cancela State Historic Preservation Officer | Date: |

SMALL BUSINESS FINANCING PROGRAM (SBF)

Section 106 NHPA Effect Determination

Subrecipient: Economic Development Bank for Puerto Rico

Program ID Number: PR-SBF-08914

Applicant: Jaime O. RIvera Sotomayor DBA Bufete Rivera Sotomayor


Area of Potential Effect Puerto Rico Department of Housing Small Business Financing Program

Application ID#: PR-SBF-08914

Address: 98 Calle Guillermo Esteves, Jayuya, PR 00664







SMALL BUSINESS FINANCING PROGRAM (SBF)
Section 106 NHPA Effect Determination

Subrecipient: Economic Development Bank for Puerto Rico

Program ID Number: PR-SBF-08914

Applicant: Jaime O. RIvera Sotomayor DBA Bufete Rivera Sotomayor

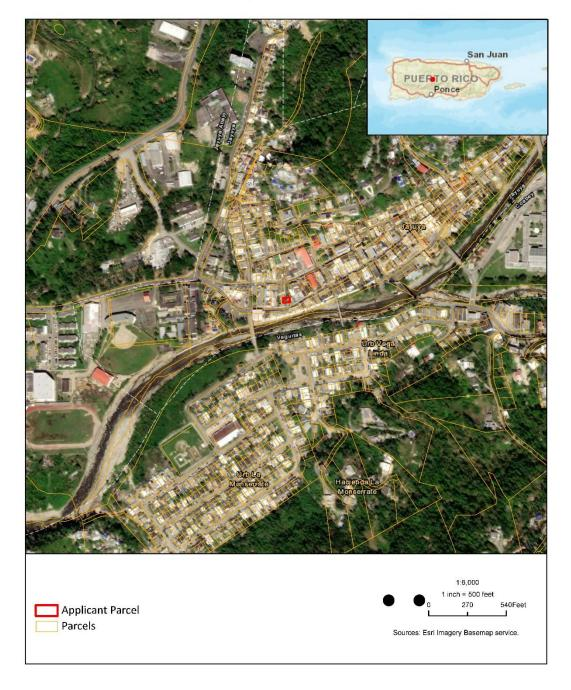
Project Location - Aerial Base Puerto Rico Department of Housing Small Business Financing Program

Application ID#: PR-SBF-08914

Address: 98 Calle Guillermo Esteves, Jayuya, PR 00664







PUERTO RICO 2017 DISASTER RECOVERY, CDBG-DR PROGRAM SMALL BUSINESS FINANCING PROGRAM (SBF)

Section 106 NHPA Effect Determination

Subrecipient: Economic Development Bank for Puerto Rico

Program ID Number: PR-SBF-08914

Applicant: Jaime O. RIvera Sotomayor DBA Bufete Rivera Sotomayor

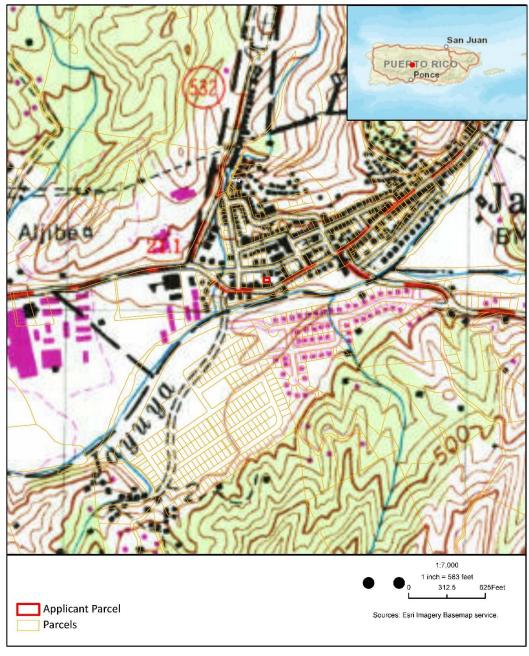
Project Location - Topographic Base Puerto Rico Department of Housing Small Business Financing Program

Application ID#: PR-SBF-08914

Address: 98 Calle Guillermo Esteves, Jayuya, PR 00664







SMALL BUSINESS FINANCING PROGRAM (SBF)

Section 106 NHPA Effect Determination

Subrecipient: Economic Development Bank for Puerto Rico

Program ID Number: PR-SBF-08914

Applicant: Jaime O. RIvera Sotomayor DBA Bufete Rivera Sotomayor

Latitude: 18.218070 Longitude: -66.593209





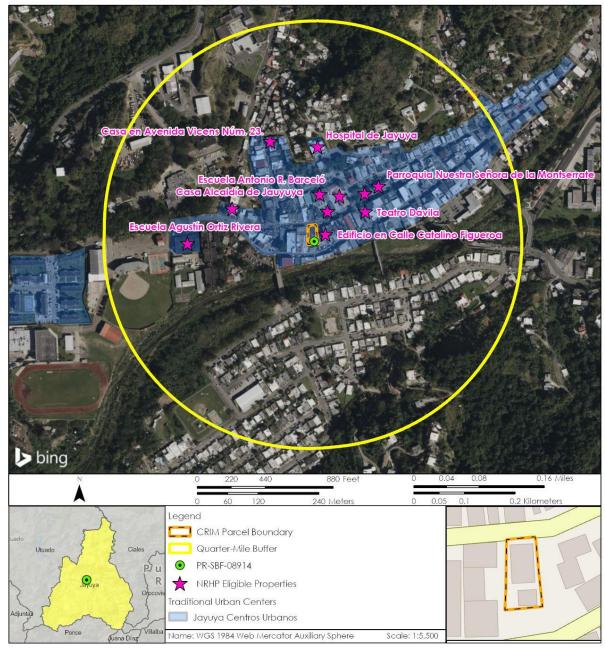
GOVERNMENT OF PUERTO RICO

Historic Properties - Aerial Base

Puerto Rico Department of Housing Small Business Financing Program

Application ID#: PR-SBF-08914

Address: 98 Calle Guillermo Esteves, Jayuya, Puerto Rico



SMALL BUSINESS FINANCING PROGRAM (SBF)

Section 106 NHPA Effect Determination

Subrecipient: Economic Development Bank for Puerto Rico

Program ID Number: PR-SBF-08914

Applicant: Jaime O. RIvera Sotomayor DBA Bufete Rivera Sotomayor

GOVERNMENT OF PUERTO RICO DEPARTMENT OF HOUSING

Latitude: 18.218070 Longitude: -66.593209

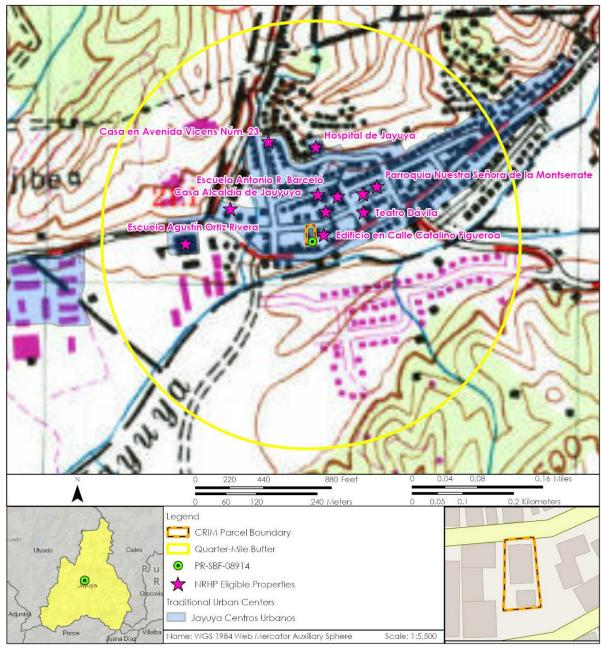


Historic Properties - Topographic Base

Puerto Rico Department of Housing Small Business Financing Program

Application ID#: PR-SBF-08914

Address: 98 Calle Guillermo Esteves, Jayuya, Puerto Rico



SMALL BUSINESS FINANCING PROGRAM (SBF)

Section 106 NHPA Effect Determination

Subrecipient: Economic Development Bank for Puerto Rico

Program ID Number: PR-SBF-08914

Applicant: Jaime O. RIvera Sotomayor DBA Bufete Rivera Sotomayor





Photo #: 1

Description (include direction):

Date: 7/18/2023

Front elevation, facing North.



Photo #: 2

Description (include direction): Close up of front elevation, facing north

Date: 7/18/2023

SMALL BUSINESS FINANCING PROGRAM (SBF)

Section 106 NHPA Effect Determination

Subrecipient: Economic Development Bank for Puerto Rico

Program ID Number: PR-SBF-08914

Applicant: Jaime O. RIvera Sotomayor DBA Bufete Rivera Sotomayor



| | 1 |
|--|-----|
| | 100 |
| | |
| | |

| Photo #: 3 | Description (include | direction): |
|------------|----------------------|-------------|
|------------|----------------------|-------------|

Date: 7/18/2023 Side elevation, facing South.



| Photo #: 4 | Description (| (include | direction |) : |
|------------|---------------|----------|-----------|------------|
| | | | | |

Date: 7/18/2023 Side elevation, facing North.

PUERTO RICO 2017 DISASTER RECOVERY, CDBG-DR PROGRAM SMALL BUSINESS FINANCING PROGRAM (SBF)

Section 106 NHPA Effect Determination

Subrecipient: Economic Development Bank for Puerto Rico

Program ID Number: PR-SBF-08914

Applicant: Jaime O. RIvera Sotomayor DBA Bufete Rivera Sotomayor



| Photo #: 5 | Description (include direction): |
|-----------------|---|
| Date: 7/18/2023 | Location of AC condenser, facing north. |



October 20, 2022

Arch. Carlos A. Rubio Cancela

Executive Director State Historic Preservation Officer Cuartel de Ballajá Bldg. San Juan, Puerto Rico

Re: Authorization to Submit Documents

Dear Arch. Rubio Cancela:

The U.S. Department of Housing (HUD) approved the allocations of Community Development Block Grant (CDBG-DR) funds on February 9, 2018. It also approved the allocation of Community Development Block Grant Mitigation (CDBG-MIT) funds on January 27, 2020. The purpose of these allocations is to address unsatisfied needs as a result of Hurricanes Irma and Maria in September 2017; and to carry out strategic and high-impact activities to mitigate disaster risks and reduce future losses.

To comply with the environmental requirements established by HUD, the Department of Housing of Puerto Rico (PRDOH) contracted Horne Federal LLC to provide environmental registry review services, among others, that will support the objectives of the agenda for both CDBG-DR and CDBG -MIT Programs.

In line to expedite the processes, Horne Federal LLC, is authorized to submit to the State Historic Preservation Officer, documentation of projects related to both the CDBG-DR and CDBG-MIT on behalf of PRDOH.

Cordially,

Juan C Pérez Bofill, P.E. M.Eng Director of Disaster Recovery CDBG DR-MIT

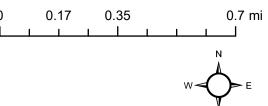


PR-SBF-08914 Toxics



Legend

- Toxic Substances Control Act
- Brownfields
- Hazardous waste
- Air pollution
- Water dischargers
- Toxic releases
- Superfund

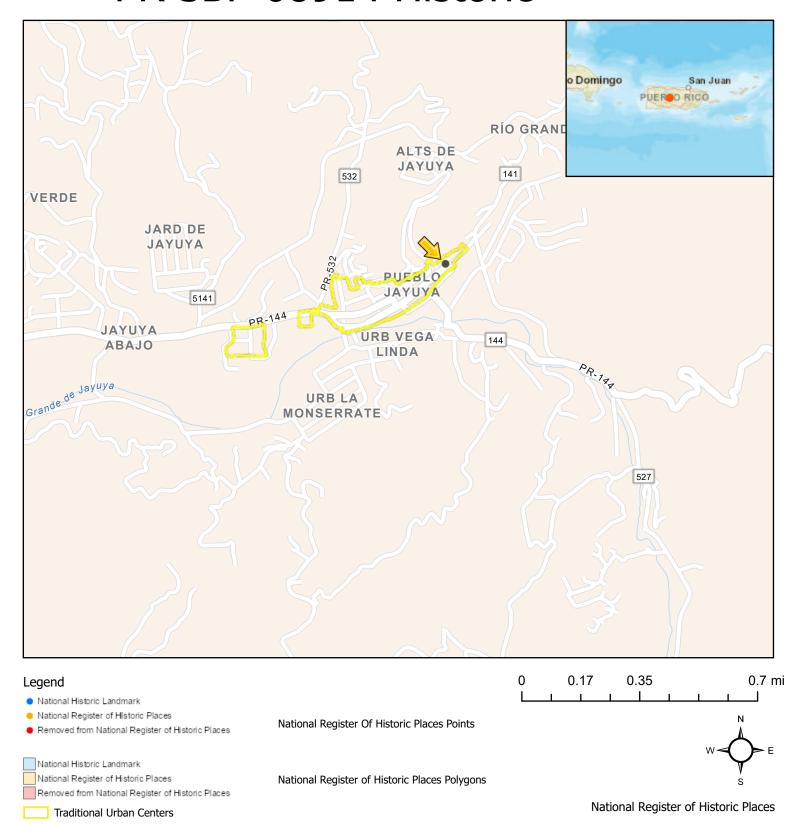


Envirofacts Facility Locations

EPA



PR-SBF-08914 Historic



Local Historic Areas digitized by Horne



PR-SBF-08914 Flood Map





1% Annual Chance Flood Hazard

Regulatory Floodway

Special Floodway

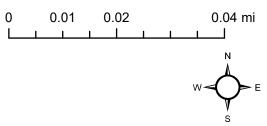
Area of Undetermined Flood Hazard

0.2% Annual Chance Flood Hazard

Future Conditions 1% Annual Chance Flood Hazard

Area with Reduced Risk Due to Levee

FEMA Floodzone Panels - Effective



FEMA Map Service

Flood Insurance Rate Maps



PR-SBF-08914 Farmlands

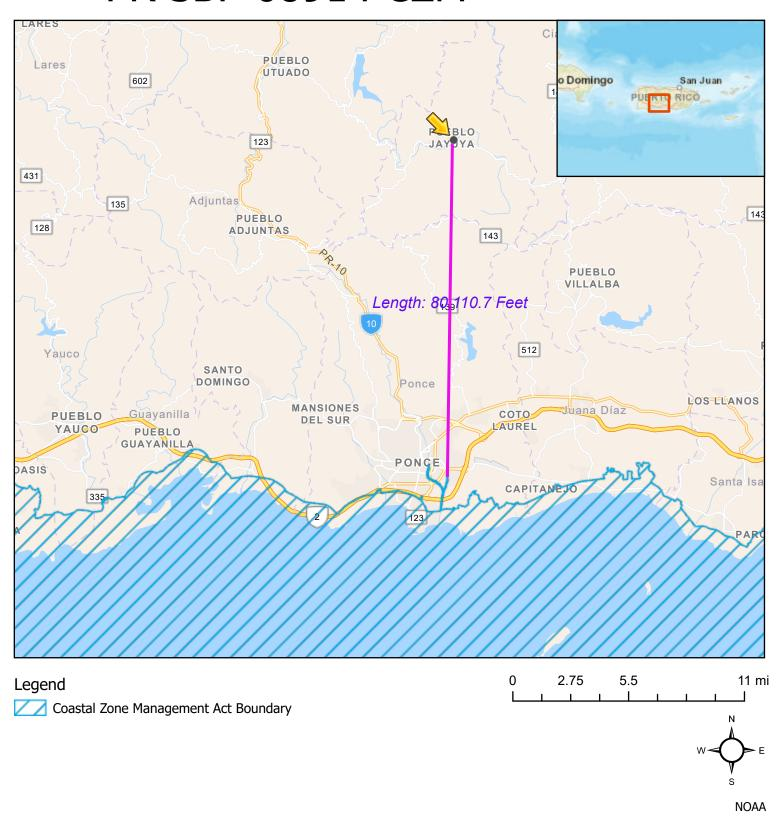




Farmland dataset



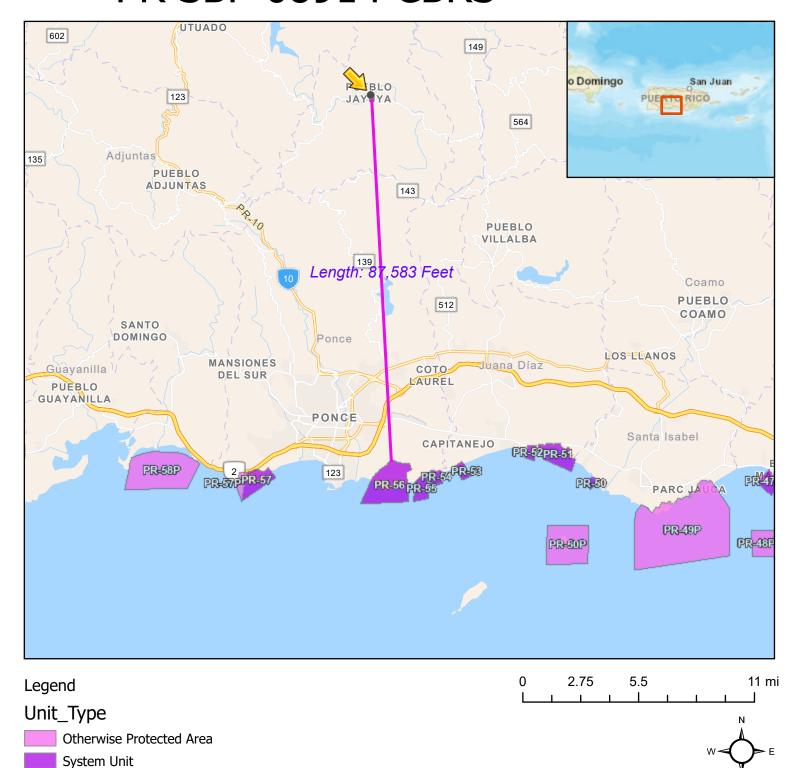
PR-SBF-08914 CZM



Coastal Zone Management Act



PR-SBF-08914 CBRS



U.S. Fish and Wildlife Service

Coastal Barrier Resources Act Program

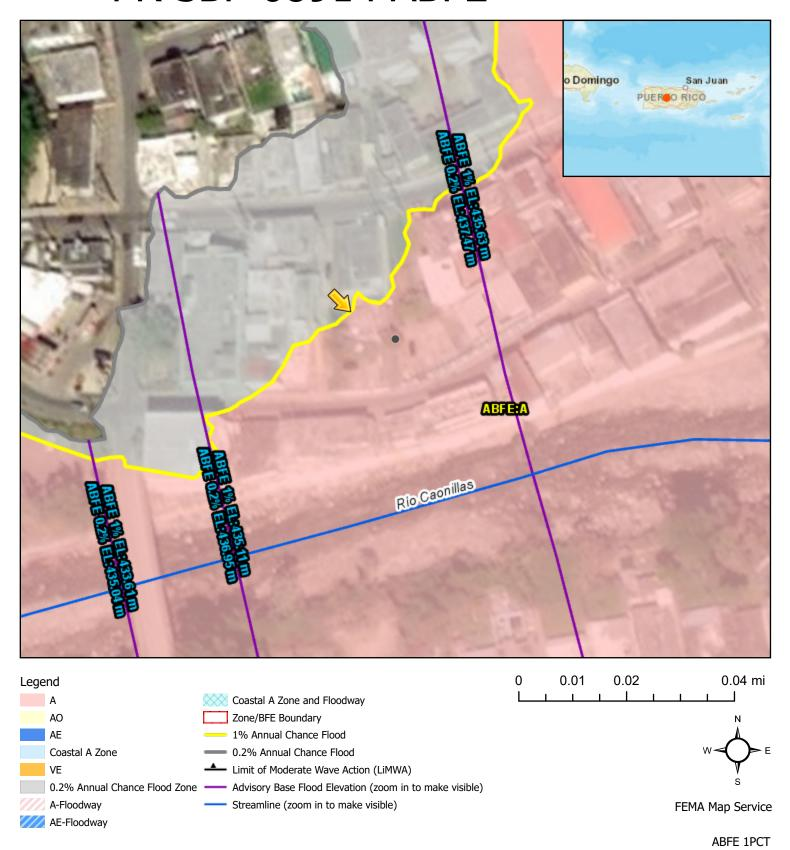


PR-SBF-08914 Airport





PR-SBF-08914 ABFE

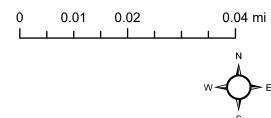




PR-SBF-08914 Wetlands



Legend Riverine



National Wetlands Inventory

U.S. Fish and Wildlife Service