

U.S. Department of Housing and Urban Development

451 Seventh Street, SW Washington, DC 20410 www.hud.gov espanol.hud.gov

Environmental Review for Activity/Project that is Categorically Excluded Subject to Section 58.5 Pursuant to 24 CFR 58.35(a)

Project Information

Project Name: PR-RGRW-00301

HEROS Number: 900000010367243

State / Local Identifier:

Project Location: , Lajas, PR 00667

Additional Location Information:

Location centroid: Latitude 18.028163, longitude -66.992634 at the address given above. Cadastral: 383-000-001-03-002

Description of the Proposed Project [24 CFR 50.12 & 58.32; 40 CFR 1508.25]:

This project (PR-RGRW-00301) entails the award of a grant to La Plata Farm Inc, a cattle ranch, at Barrio La Plata Carretera 117 Ramal 327 Final, Lajas, PR 00667. Tax ID Number: 383-000-001-03-002. Coordinates (18.028163, -66.992634). The specific scope of work for this project includes the purchase of cattle and cattle feed. Segments for corrals will be purchased as well as a squeeze chute. These segments and the squeeze chute require no ground disturbance to set up. The corral and chute stay upright with their own weight and the formation they are put in. A affixed motor variator is going to be replaced inside the structure. The structure was built circa 2008. The former and proposed land use is the same the property will remain a cattle ranch. The parcel is approximately 114 acres. Project funding amount: \$143,600.65.

Level of Environment Review Determination:

Categorically Excluded per 24 CFR 58.35(a), and subject to laws and authorities at §58.5: 58.35(a)(3)(iii)

Funding Information

Grant Number	HUD Program	Program Name	
B-17-DM-72-	Community Planning and	Community Development Block Grants (Disaster	
0001	Development (CPD)	Recovery Assistance)	
B-18-DE-72-0001	Community Planning and	Community Development Block Grants (Disaster	
	Development (CPD)	Recovery Assistance)	
B-18-DP-72-0001	Community Planning and	Community Development Block Grants (Disaster	
	Development (CPD)	Recovery Assistance)	
B-19-DP-78-0002	Community Planning and	Community Development Block Grants (Disaster	
	Development (CPD)	Recovery Assistance)	

Estimated Total HUD Funded Amount: \$143,600.65

Estimated Total Project Cost [24 CFR 58.2 (a) (5)]: \$143,600.65

Mitigation Measures and Conditions [CFR 1505.2(c)]:

Summarized below are all mitigation measures adopted by the Responsible Entity to reduce, avoid or eliminate adverse environmental impacts and to avoid non-compliance or non-conformance with the above-listed authorities and factors. These measures/conditions must be incorporated into project contracts, development agreements and other relevant documents. The staff responsible for implementing and monitoring mitigation measures should be clearly identified in the mitigation plan.

Law, Authority, or Factor	Mitigation Measure or Condition	Comments on Completed Measures	Complete
Flood Insurance	For loans, loan insurance or guarantees, the amount of flood insurance coverage must at least equal the outstanding principal balance of the loan or the maximum limit of coverage made available under the National Flood Insurance Program, whichever is less. For grants and other non-loan forms of financial assistance, flood insurance coverage must be continued for the life of the building irrespective of the transfer of ownership. The amount of coverage must at least equal the total project cost or the maximum coverage limit of the National Flood Insurance Program, whichever is less.	N/A	
Floodplain Management	Mitigation/minimization measures not required as the project activities are not substantial improvement and the building footprint is not being increased. Flood insurance is required.	N/A	

Determination:

This categorically excluded activity/project converts to EXEMPT per Section 58.34(a)(12), because
it does not require any mitigation for compliance with any listed statutes or authorities, nor
requires any formal permit or license; Funds may be committed and drawn down after
certification of this part for this (now) EXEMPT project; OR

12/14/2023 09:23 Page 2 of 3

	This categorically excluded activity/project cannot convert to I statutes or authorities listed at Section 58.5 requires formal consultation/mitigation protocol requirements, publish NOI/F Grant Funds" (HUD 7015.16) per Section 58.70 and 58.71 be any funds; OR	onsultation or mitigation. Complete RROF and obtain "Authority to Use
	This project is not categorically excluded OR, if originally exc	
Prepar	arer Signature:	Date: _Dec.14.2023
Name	e / Title/ Organization: Ianmario Heredia / Department of Ho	ousing - Puerto Rico
Respo	onsible Entity Agency Official Signature:	Date: 2/8/2024
Name/	e/ Title: Pedro A. de León Rodríguez, MSEM/Permits and Environ	mental Compliance Specialist

This original, signed document and related supporting material must be retained on file by the Responsible Entity in an Environment Review Record (ERR) for the activity / project (ref: 24 CFR Part 58.38) and in accordance with recordkeeping requirements for the HUD program(s).

12/14/2023 09:23 Page 3 of 3

U.S. Department of Housing and Urban Development 451 Seventh Street, SW

Washington, DC 20410 www.hud.gov espanol.hud.gov

Environmental Review for Activity/Project that is Categorically Excluded Subject to Section 58.5 Pursuant to 24 CFR 58.35(a)

Project Information

Project Name:	PR-RGRW-00301
---------------	---------------

HEROS Number: 900000010367243

Responsible Entity (RE): Department of Housing - Puerto Rico, P.O. Box 21365 San

Juan PR, 00928

State / Local Identifier:

RE Preparer: Ianmario Heredia

Certifying Office

r:

Grant Recipient (if different than Responsible Ent

ity):

Point of Contact:

Consultant (if applicabl HORNE LLP

e):

Point of Contact: Blas Guernica

Project Location: , Lajas, PR 00667

Additional Location Information:

Location centroid: Latitude 18.028163, longitude -66.992634 at the address given

above. Cadastral: 383-000-001-03-002

Direct Comments to: environmentcdbg@info.pr.gov

Description of the Proposed Project [24 CFR 50.12 & 58.32; 40 CFR 1508.25]:

This project (PR-RGRW-00301) entails the award of a grant to La Plata Farm Inc, a cattle ranch, at Barrio La Plata Carretera 117 Ramal 327 Final, Lajas, PR 00667. Tax ID Number: 383-000-001-03-002. Coordinates (18.028163, -66.992634). The specific scope of work for this project includes the purchase of cattle and cattle feed. Segments for corrals will be purchased as well as a squeeze chute. These segments and the squeeze chute require no ground disturbance to set up. The corral and chute stay upright with their own weight and the formation they are put in. A affixed motor variator is going to be replaced inside the structure. The structure was built circa 2008. The former and proposed land use is the same the property will remain a cattle ranch. The parcel is approximately 114 acres. Project funding amount: \$143,600.65.

Maps, photographs, and other documentation of project location and description: $\underline{PR\text{-}RGRW\text{-}00301\ Scope.pdf}$

Level of Environmental Review Determination:

Categorically Excluded per 24 CFR 58.35(a), and subject to laws and authorities at 58.5:

Determination:

	This categorically excluded activity/project converts to EXEMPT per Section 58.34(a)(12), because it does not require any mitigation for compliance with any listed statutes or authorities, nor requires any formal permit or license; Funds may be committed and drawn down after certification of this part for this (now) EXEMPT project; OR
√	This categorically excluded activity/project cannot convert to Exempt status because one or more statutes or authorities listed at Section 58.5 requires formal consultation or mitigation. Complete consultation/mitigation protocol requirements, publish NOI/RROF and obtain "Authority to Use Grant Funds" (HUD 7015.16) per Section 58.70 and 58.71 before committing or drawing down any funds; OR
	This project is not categorically excluded OR, if originally categorically excluded, is now subject to a full Environmental Assessment according to Part 58 Subpart E due to extraordinary circumstances (Section 58.35(c)).

Approval Documents:

00301-SIG-PAGE.pdf

7015.15 certified by Certifying Officer on:

7015.16 certified by Authorizing Officer

on:

Funding Information

Grant / Project Identification	HUD Program	Program Name	Funding Amount
Number			
B-17-DM-72-0001	Community Planning and	Community Development Block Grants	\$0.00
	Development (CPD)	(Disaster Recovery Assistance)	
B-18-DE-72-0001	Community Planning and	Community Development Block Grants	\$0.00
	Development (CPD)	(Disaster Recovery Assistance)	
B-18-DP-72-0001	Community Planning and	Community Development Block Grants	\$0.00
	Development (CPD)	(Disaster Recovery Assistance)	
B-19-DP-78-0002	Community Planning and	Community Development Block Grants	\$0.00
	Development (CPD)	(Disaster Recovery Assistance)	

Estimated Total HUD Funded,

\$143,600.65

Assisted or Insured Amount:

Estimated Total Project Cost: \$143,600.65

Compliance with 24 CFR §50.4, §58.5 and §58.6 Laws and Authorities

Compliance Factors: Statutes, Executive Orders, and Regulations listed at 24 CFR §50.4, §58.5, and §58.6	Are formal compliance steps or mitigation required?	Compliance determination (See Appendix A for source determinations)	
STATUTES, EXECUTIVE ORD	ERS, AND REGULATIO	ONS LISTED AT 24 CFR §50.4 & § 58.6	
Airport Hazards Clear Zones and Accident Potential Zones; 24 CFR Part 51 Subpart D	□ Yes ☑ No	The project site is not within 15,000 feet of a military airport or 2,500 feet of a civilian airport. The nearest airport RPZ/CZ is approximately 96,298 feet away. The project is in compliance with Airport Hazards requirements.	
Coastal Barrier Resources Act Coastal Barrier Resources Act, as amended by the Coastal Barrier Improvement Act of 1990 [16 USC 3501]	□ Yes ☑ No	This project is not located in a CBRS Unit. It is 16,538 feet from a protected area. Therefore, this project has no potential to impact a CBRS Unit and is in compliance with the Coastal Barrier Resources Act.	

Flood Insurance	☑ Yes □ No	Flood Map Number 72000C1590H,
Flood Disaster Protection Act of	E 163	effective on 04/19/2005: The structure
1973 and National Flood Insurance		or insurable property is located in a
Reform Act of 1994 [42 USC 4001-		FEMA-designated Special Flood Hazard
<u> </u>		,
4128 and 42 USC 5154a]		Area. The community is participating in
		the National Flood Insurance Program.
		For loans, loan insurance or guarantees,
		the amount of flood insurance coverage
		must at least equal the outstanding
		principal balance of the loan or the
		maximum limit of coverage made
		available under the National Flood
		Insurance Program, whichever is less.
		For grants and other non-loan forms of
		financial assistance, flood insurance
		coverage must be continued for the life
		of the building irrespective of the
		transfer of ownership. The amount of
		coverage must at least equal the total
		project cost or the maximum coverage
		limit of the National Flood Insurance
		Program, whichever is less. With flood
		insurance the project is in compliance
		with flood insurance requirements.
STATUTES, EXECUTIVE ORE	DERS, AND REGULATIO	ONS LISTED AT 24 CFR §50.4 & § 58.5
Air Quality	☐ Yes ☑ No	Based on the project description, this
Clean Air Act, as amended,		project includes no activities that would
particularly section 176(c) & (d); 40		require further evaluation under the
CFR Parts 6, 51, 93		Clean Air Act. The project is in
		compliance with the Clean Air Act.
Coastal Zone Management Act	☐ Yes ☑ No	This project is not located in or does not
Coastal Zone Management Act,		affect a Coastal Zone as defined in the
sections 307(c) & (d)		state Coastal Management Plan. The
		project is 10,374 feet from the coastal
		zone. The project is in compliance with
		the Coastal Zone Management Act.
Contamination and Toxic	☐ Yes ☑ No	Site contamination was evaluated as
Substances		follows: None of the above. On-site or
24 CFR 50.3(i) & 58.5(i)(2)]		nearby toxic, hazardous, or radioactive
		substances that could affect the health
		and safety of project occupants or
		conflict with the intended use of the
		property were not found. The project is
		in compliance with contamination and
		•
		toxic substances requirements.

Endangered Species Act Endangered Species Act of 1973, particularly section 7; 50 CFR Part 402	□ Yes ☑ No	This project will have No Effect on listed species based on a letter of understanding, memorandum of agreement, programmatic agreement, or checklist provided by local HUD office. This project clears via the project criteria 4 of the USFWS Blanket Clearance Letter. See attached Endangered Species Act selfcertification form. This project is in compliance with the Endangered Species Act.
Explosive and Flammable Hazards Above-Ground Tanks)[24 CFR Part 51 Subpart C	□ Yes ☑ No	Based on the project description the project includes no activities that would require further evaluation under this section. The project is in compliance with explosive and flammable hazard requirements.
Farmlands Protection Farmland Protection Policy Act of 1981, particularly sections 1504(b) and 1541; 7 CFR Part 658	☐ Yes ☑ No	This project does not include any activities that could potentially convert agricultural land to a non-agricultural use. The project is in compliance with the Farmland Protection Policy Act.
Floodplain Management Executive Order 11988, particularly section 2(a); 24 CFR Part 55	☐ Yes ☑ No	
Historic Preservation National Historic Preservation Act of 1966, particularly sections 106 and 110; 36 CFR Part 800	□ Yes ☑ No	Based on the project description the project is covered by a Programmatic Agreement that includes an applicable exemption that exempts this project from the requirements of Section 106. The project is in compliance with Section 106.
Noise Abatement and Control Noise Control Act of 1972, as amended by the Quiet Communities Act of 1978; 24 CFR Part 51 Subpart B	□ Yes ☑ No	Based on the project description, this project includes no activities that would require further evaluation under HUD's noise regulation. The project is in compliance with HUD's Noise regulation.
Sole Source Aquifers Safe Drinking Water Act of 1974, as amended, particularly section 1424(e); 40 CFR Part 149	□ Yes ☑ No	Based on the project description, the project consists of activities that are unlikely to have an adverse impact on groundwater resources. According to EPA, there are no sole source aquifers in Puerto Rico. The project is in

Wetlands Protection Executive Order 11990, particularly sections 2 and 5	☐ Yes ☑ No	compliance with Sole Source Aquifer requirements. Based on the project description this project includes no activities that would require further evaluation under this
		section. The project is in compliance with Executive Order 11990.
Wild and Scenic Rivers Act Wild and Scenic Rivers Act of 1968, particularly section 7(b) and (c)	☐ Yes ☑ No	This project is not within proximity of a NWSRS river. The project is located 429,381 feet from the nearest Wild and Scenic River. The project is in compliance with the Wild and Scenic Rivers Act.
HUD HO	DUSING ENVIRONMEN	ITAL STANDARDS
	ENVIRONMENTAL J	USTICE
Environmental Justice Executive Order 12898	☐ Yes ☑ No	Adverse environmental impacts are not disproportionately high for low-income and/or minority communities. The project is in compliance with Executive Order 12898.

Mitigation Measures and Conditions [40 CFR 1505.2(c)]:

Summarized below are all mitigation measures adopted by the Responsible Entity to reduce, avoid or eliminate adverse environmental impacts and to avoid non-compliance or non-conformance with the above-listed authorities and factors. These measures/conditions must be incorporated into project contracts, development agreements and other relevant documents. The staff responsible for implementing and monitoring mitigation measures should be clearly identified in the mitigation plan.

Law,	Mitigation Measure or	Comments on	Mitigation	Complete
Authority, or	Condition	Completed	Plan	
Factor		Measures		
Flood	For loans, loan insurance or	N/A		
Insurance	guarantees, the amount of flood			
	insurance coverage must at least			
	equal the outstanding principal			
	balance of the loan or the			
	maximum limit of coverage			
	made available under the			
	National Flood Insurance			
	Program, whichever is less. For			
	grants and other non-loan forms			
	of financial assistance, flood			
	insurance coverage must be			

	continued for the life of the building irrespective of the transfer of ownership. The amount of coverage must at least equal the total project cost or the maximum coverage limit of the National Flood Insurance Program, whichever is less.		
Floodplain Management	Mitigation/minimization measures not required as the project activities are not substantial improvement and the building footprint is not being increased. Flood insurance is required.	N/A	

Project Mitigation Plan

Buyer must purchase flood insurance because the grant exceeds \$10,000 and the site is located in a Special Flood Hazard Area.

Supporting documentation on completed measures

APPENDIX A: Related Federal Laws and Authorities

Airport Hazards

General policy	Legislation	Regulation
It is HUD's policy to apply standards to		24 CFR Part 51 Subpart D
prevent incompatible development		
around civil airports and military airfields.		

1. To ensure compatible land use development, you must determine your site's proximity to civil and military airports. Is your project within 15,000 feet of a military airport or 2,500 feet of a civilian airport?

√ No

Based on the response, the review is in compliance with this section. Document and upload the map showing that the site is not within the applicable distances to a military or civilian airport below

Yes

Screen Summary

Compliance Determination

The project site is not within 15,000 feet of a military airport or 2,500 feet of a civilian airport. The nearest airport RPZ/CZ is approximately 96,298 feet away. The project is in compliance with Airport Hazards requirements.

Supporting documentation

PR-RGRW-00301 Airports.pdf

Are formal compliance steps or mitigation required?

Yes

Coastal Barrier Resources

General requirements	Legislation	Regulation
HUD financial assistance may not be	Coastal Barrier Resources Act	
used for most activities in units of the	(CBRA) of 1982, as amended by	
Coastal Barrier Resources System	the Coastal Barrier Improvement	
(CBRS). See 16 USC 3504 for limitations	Act of 1990 (16 USC 3501)	
on federal expenditures affecting the		
CBRS.		

1. Is the project located in a CBRS Unit?

√ No

Document and upload map and documentation below.

Yes

Screen Summary

Compliance Determination

This project is not located in a CBRS Unit. It is 16,538 feet from a protected area. Therefore, this project has no potential to impact a CBRS Unit and is in compliance with the Coastal Barrier Resources Act.

Supporting documentation

PR-RGRW-00301 CBRS.pdf

Are formal compliance steps or mitigation required?

Yes

Flood Insurance

General requirements	Legislation	Regulation
Certain types of federal financial assistance may not be	Flood Disaster	24 CFR 50.4(b)(1)
used in floodplains unless the community participates	Protection Act of 1973	and 24 CFR 58.6(a)
in National Flood Insurance Program and flood	as amended (42 USC	and (b); 24 CFR
insurance is both obtained and maintained.	4001-4128)	55.1(b).

1. Does this project involve <u>financial assistance for construction, rehabilitation, or acquisition of a mobile home, building, or insurable personal property?</u>

No. This project does not require flood insurance or is excepted from flood insurance.

✓ Yes

2. Upload a FEMA/FIRM map showing the site here:

PR-RGRW-00301 Flood Map.pdf

The Federal Emergency Management Agency (FEMA) designates floodplains. The <u>FEMA Map Service Center</u> provides this information in the form of FEMA Flood Insurance Rate Maps (FIRMs). For projects in areas not mapped by FEMA, use the best available information to determine floodplain information. Include documentation, including a discussion of why this is the best available information for the site. Provide FEMA/FIRM floodplain zone designation, panel number, and date within your documentation.

Is the structure, part of the structure, or insurable property located in a FEMA-designated Special Flood Hazard Area?

No

✓ Yes

- 3. Is the community participating in the National Flood Insurance Program or has less than one year passed since FEMA notification of Special Flood Hazards?
 - ✓ Yes, the community is participating in the National Flood Insurance Program.

Based on the response, the review is in compliance with this section. Flood insurance under the National Flood Insurance Program must be obtained and maintained for the economic life of the project, in the amount of the total project cost or the maximum coverage limit, whichever is less.

Document and upload a copy of the flood insurance policy declaration or a paid receipt for the current annual flood insurance premium and a copy of the application for flood insurance below.

Yes, less than one year has passed since FEMA notification of Special Flood

No. The community is not participating, or its participation has been suspended.

Screen Summary

Compliance Determination

Flood Map Number 72000C1590H, effective on 04/19/2005: The structure or insurable property is located in a FEMA-designated Special Flood Hazard Area. The community is participating in the National Flood Insurance Program. For loans, loan insurance or guarantees, the amount of flood insurance coverage must at least equal the outstanding principal balance of the loan or the maximum limit of coverage made available under the National Flood Insurance Program, whichever is less. For grants and other non-loan forms of financial assistance, flood insurance coverage must be continued for the life of the building irrespective of the transfer of ownership. The amount of coverage must at least equal the total project cost or the maximum coverage limit of the National Flood Insurance Program, whichever is less. With flood insurance the project is in compliance with flood insurance requirements.

Supporting documentation

Are formal compliance steps or mitigation required?



No

Air Quality

General requirements	Legislation	Regulation
The Clean Air Act is administered	Clean Air Act (42 USC 7401 et	40 CFR Parts 6, 51
by the U.S. Environmental	seq.) as amended particularly	and 93
Protection Agency (EPA), which	Section 176(c) and (d) (42 USC	
sets national standards on	7506(c) and (d))	
ambient pollutants. In addition,		
the Clean Air Act is administered		
by States, which must develop		
State Implementation Plans (SIPs)		
to regulate their state air quality.		
Projects funded by HUD must		
demonstrate that they conform		
to the appropriate SIP.		

1. Does your project include new construction or conversion of land use facilitating the development of public, commercial, or industrial facilities OR five or more dwelling units?

Yes

✓ No

Based on the response, the review is in compliance with this section.

Screen Summary

Compliance Determination

Based on the project description, this project includes no activities that would require further evaluation under the Clean Air Act. The project is in compliance with the Clean Air Act.

Supporting documentation

Are formal compliance steps or mitigation required?

Yes

Coastal Zone Management Act

General requirements	Legislation	Regulation
Federal assistance to applicant	Coastal Zone Management	15 CFR Part 930
agencies for activities affecting	Act (16 USC 1451-1464),	
any coastal use or resource is	particularly section 307(c)	
granted only when such	and (d) (16 USC 1456(c) and	
activities are consistent with	(d))	
federally approved State		
Coastal Zone Management Act		
Plans.		

1. Is the project located in, or does it affect, a Coastal Zone as defined in your state Coastal Management Plan?

Yes

✓ No

Based on the response, the review is in compliance with this section. Document and upload all documents used to make your determination below.

Screen Summary

Compliance Determination

This project is not located in or does not affect a Coastal Zone as defined in the state Coastal Management Plan. The project is 10,374 feet from the coastal zone. The project is in compliance with the Coastal Zone Management Act.

Supporting documentation

PR-RGRW-00301 CZM.pdf

Are formal compliance steps or mitigation required?

Yes

Contamination and Toxic Substances

General requirements	Legislation	Regulations
It is HUD policy that all properties that are being		24 CFR 58.5(i)(2)
proposed for use in HUD programs be free of		24 CFR 50.3(i)
hazardous materials, contamination, toxic		
chemicals and gases, and radioactive		
substances, where a hazard could affect the		
health and safety of the occupants or conflict		
with the intended utilization of the property.		

1. How was site contamination evaluated? Select all that apply. Document and upload documentation and reports and evaluation explanation of site contamination below.

American Society for Testing and Materials (ASTM) Phase I Environmental Site Assessment (ESA)

ASTM Phase II ESA

Remediation or clean-up plan

ASTM Vapor Encroachment Screening

- ✓ None of the Above
- 2. Were any on-site or nearby toxic, hazardous, or radioactive substances found that could affect the health and safety of project occupants or conflict with the intended use of the property? (Were any recognized environmental conditions or RECs identified in a Phase I ESA and confirmed in a Phase II ESA?)
 - ✓ No.

Explain:

There are no toxic sites within 3,000 feet of the project location. The environmental field observation did not note any items of concern. See the attached environmental field observation report.

Based on the response, the review is in compliance with this section.

Yes

Screen Summary
Compliance Determination

Site contamination was evaluated as follows: None of the above. On-site or nearby toxic, hazardous, or radioactive substances that could affect the health and safety of project occupants or conflict with the intended use of the property were not found. The project is in compliance with contamination and toxic substances requirements.

Supporting documentation

PR-RGRW-00301 EFOR.docx PR-RGRW-00301 Toxics.pdf

Are formal compliance steps or mitigation required?

Yes



Endangered Species

General requirements	ESA Legislation	Regulations
Section 7 of the Endangered Species Act (ESA)	The Endangered	50 CFR Part
mandates that federal agencies ensure that	Species Act of 1973	402
actions that they authorize, fund, or carry out	(16 U.S.C. 1531 et	
shall not jeopardize the continued existence of	seq.); particularly	
federally listed plants and animals or result in	section 7 (16 USC	
the adverse modification or destruction of	1536).	
designated critical habitat. Where their actions		
may affect resources protected by the ESA,		
agencies must consult with the Fish and Wildlife		
Service and/or the National Marine Fisheries		
Service ("FWS" and "NMFS" or "the Services").		

1. Does the project involve any activities that have the potential to affect specifies or habitats?

No, the project will have No Effect due to the nature of the activities involved in the project.

✓ No, the project will have No Effect based on a letter of understanding, memorandum of agreement, programmatic agreement, or checklist provided by local HUD office

Explain your determination:

This project clears via the project criteria 4 of the USFWS Blanket Clearance Letter. See attached Endangered Species Act self-certification form.

Based on the response, the review is in compliance with this section. Document and upload all documents used to make your determination below.

Yes, the activities involved in the project have the potential to affect species and/or habitats.

Screen Summary

Compliance Determination

This project will have No Effect on listed species based on a letter of understanding, memorandum of agreement, programmatic agreement, or checklist provided by local HUD office. This project clears via the project criteria 4 of the USFWS Blanket

Clearance Letter. See attached Endangered Species Act self-certification form. This project is in compliance with the Endangered Species Act.

Supporting documentation

PR-RGRW-00301 USFWS Self-Certification Form_PRDOH.pdf PR-RGRW-00301 ESA.pdf PR-RGRW-00301 Site Map.pdf

Are formal compliance steps or mitigation required?

Yes

Explosive and Flammable Hazards

General requirements	Legislation	Regulation
HUD-assisted projects must meet	N/A	24 CFR Part 51
Acceptable Separation Distance (ASD)		Subpart C
requirements to protect them from		
explosive and flammable hazards.		

1.	Is the proposed HUD-assisted project itself the development of a hazardous facility (a
facility	that mainly stores, handles or processes flammable or combustible chemicals such as
bulk fu	el storage facilities and refineries)?

✓	No
	Yes

2. Does this project include any of the following activities: development, construction, rehabilitation that will increase residential densities, or conversion?

✓	No
	110

Based on the response, the review is in compliance with this section.

Yes

Screen Summary

Compliance Determination

Based on the project description the project includes no activities that would require further evaluation under this section. The project is in compliance with explosive and flammable hazard requirements.

Supporting documentation

Are formal compliance steps or mitigation required?

Yes

Farmlands Protection

General requirements	Legislation	Regulation
The Farmland Protection	Farmland Protection Policy	7 CFR Part 658
Policy Act (FPPA) discourages	Act of 1981 (7 U.S.C. 4201	
federal activities that would	et seq.)	
convert farmland to		
nonagricultural purposes.		

1. Does your project include any activities, including new construction, acquisition of undeveloped land or conversion, that could convert agricultural land to a non-agricultural use?

Yes



If your project includes new construction, acquisition of undeveloped land or conversion, explain how you determined that agricultural land would not be converted:

Based on the response, the review is in compliance with this section. Document and upload all documents used to make your determination below.

Screen Summary

Compliance Determination

This project does not include any activities that could potentially convert agricultural land to a non-agricultural use. The project is in compliance with the Farmland Protection Policy Act.

Supporting documentation

PR-RGRW-00301 Farmland.pdf

Are formal compliance steps or mitigation required?

Yes



Floodplain Management

General Requirements	Legislation	Regulation
Executive Order 11988,	Executive Order 11988	24 CFR 55
Floodplain Management,		
requires federal activities to		
avoid impacts to floodplains		
and to avoid direct and		
indirect support of floodplain		
development to the extent		
practicable.		

1. Do any of the following exemptions apply? Select the applicable citation? [only one selection possible]

55.12(c)(3)

55.12(c)(4)

55.12(c)(5)

55.12(c)(6)

55.12(c)(7)

55.12(c)(8)

55.12(c)(9)

55.12(c)(10)

55.12(c)(11)

✓ None of the above

2. Upload a FEMA/FIRM map showing the site here:

PR-RGRW-00301 Flood Map.pdf

The Federal Emergency Management Agency (FEMA) designates floodplains. The FEMA Map Service Center provides this information in the form of FEMA Flood Insurance Rate Maps (FIRMs). For projects in areas not mapped by FEMA, use **the best available information** to determine floodplain information. Include documentation, including a discussion of why this is the best available information for the site.

Does your project occur in a floodplain?

No

✓ Yes

Select the applicable floodplain using the FEMA map or the best available information:

Floodway

Coastal High Hazard Area (V Zone)

√ 100-year floodplain (A Zone)

500-year floodplain (B Zone or shaded X Zone)

8-Step Process

Does the 8-Step Process apply? Select one of the following options:

8-Step Process applies

√ 5-Step Process is applicable per 55.12(a)(1-4). Provide documentation of 5-Step Process.

Document and upload the completed 5-Step Process below. Select the applicable citation: [only one can be selected]

55.12(a)(1)

55.12(a)(2)

55.12(a)(3)

✓ 55.12(a)(4)

8-Step Process is inapplicable per 55.12(b)(1-5).

Mitigation

For the project to be brought into compliance with this section, all adverse impacts must be mitigated. Explain in detail the exact measures that must be implemented to mitigate for the impact or effect, including the timeline for implementation. This information will be automatically included in the Mitigation summary for the

environmental review. If negative effects cannot be mitigated, cancel the project using the button at the bottom of this screen.

Mitigation/minimization measures not required as the project activities are not substantial improvement and the building footprint is not being increased. Flood insurance is required.

Which of the following mitigation/minimization measures have been identified for this project in the 8-Step or 5-Step Process? Select all that apply.

Permeable surfaces

Natural landscape enhancements that maintain or restore natural hydrology

Planting or restoring native plant species

Bioswales

Evapotranspiration

Stormwater capture and reuse

Green or vegetative roofs with drainage provisions

Natural Resources Conservation Service conservation easements or similar easements

Floodproofing of structures

Elevating structures including freeboarding above the required base flood elevations

Other

Screen Summary
Compliance Determination

Supporting documentation

PR-RGRW-00301 5-Step.docx PR-RGRW-00301 ABFE.pdf

Are formal compliance steps or mitigation required?

Yes

Historic Preservation

General requirements	Legislation	Regulation
Regulations under	Section 106 of the	36 CFR 800 "Protection of Historic
Section 106 of the	National Historic	Properties"
National Historic	Preservation Act	https://www.govinfo.gov/content/pkg/CF
Preservation Act	(16 U.S.C. 470f)	R-2012-title36-vol3/pdf/CFR-2012-title36-
(NHPA) require a		vol3-part800.pdf
consultative process		
to identify historic		
properties, assess		
project impacts on		
them, and avoid,		
minimize, or mitigate		
adverse effects		

Threshold Is Section 106 review required for your project?

✓ No, because the project consists solely of activities listed as exempt in a Programmatic Agreement (PA). (See the PA Database to find applicable PAs.) No, because the project consists solely of activities included in a No Potential to Cause Effects memo or other determination [36 CFR 800.3(a)(1)]. Yes, because the project includes activities with potential to cause effects (direct or indirect).

Threshold (a). Either upload the PA below or provide a link to it here:

https://www.hudexchange.info/sites/onecpd/assets/File/PR-FEMA-Prototype-2019-PA-Section-106.pdf

Upload exemption(s) below or copy and paste all applicable text here:

I. First Tier Allowances B. BUILDINGS AND STRUCTURES 1. Repair, retrofit, and reconstruction of buildings, and structures less than forty-five (45) years old, unless located in or adjacent to a historic district. I. First Tier Allowances A. GROUND DISTURBING ACTIVITIES AND SITE MODIFICATION, when proposed activities described below substantially conform to the original footprint and/or are performed in previously disturbed soils, including the area where the activity is staged.

Based on the response, the review is in compliance with this section.

Screen Summary

Compliance Determination

Based on the project description the project is covered by a Programmatic Agreement that includes an applicable exemption that exempts this project from the requirements of Section 106. The project is in compliance with Section 106.

Supporting documentation

PR-RGRW-00301 Historic.pdf

Are formal compliance steps or mitigation required?

Yes

Noise Abatement and Control

	General requirements	Legislation	Regulation
Н	UD's noise regulations protect	Noise Control Act of 1972	Title 24 CFR 51
re	esidential properties from		Subpart B
ex	ccessive noise exposure. HUD	General Services Administration	
er	ncourages mitigation as	Federal Management Circular	
ap	opropriate.	75-2: "Compatible Land Uses at	
		Federal Airfields"	

1. What activities does your project involve? Check all that apply:

New construction for residential use

Rehabilitation of an existing residential property

A research demonstration project which does not result in new construction or reconstruction

An interstate land sales registration

Any timely emergency assistance under disaster assistance provision or appropriations which are provided to save lives, protect property, protect public health and safety, remove debris and wreckage, or assistance that has the effect of restoring facilities substantially as they existed prior to the disaster

✓ None of the above

Screen Summary

Compliance Determination

Based on the project description, this project includes no activities that would require further evaluation under HUD's noise regulation. The project is in compliance with HUD's Noise regulation.

Supporting documentation

Are formal compliance steps or mitigation required?

Yes



Sole Source Aquifers

General requirements	Legislation	Regulation
The Safe Drinking Water Act of 1974	Safe Drinking Water	40 CFR Part 149
protects drinking water systems	Act of 1974 (42 U.S.C.	
which are the sole or principal	201, 300f et seq., and	
drinking water source for an area	21 U.S.C. 349)	
and which, if contaminated, would		
create a significant hazard to public		
health.		

1.	Does the project consist solely of acquisition, leasing, or rehabilitation of an existing
building	g(s)?

✓ Yes

Based on the response, the review is in compliance with this section.

No

Screen Summary

Compliance Determination

Based on the project description, the project consists of activities that are unlikely to have an adverse impact on groundwater resources. According to EPA, there are no sole source aquifers in Puerto Rico. The project is in compliance with Sole Source Aquifer requirements.

Supporting documentation

Are formal compliance steps or mitigation required?

Yes

Wetlands Protection

General requirements	Legislation	Regulation
Executive Order 11990 discourages direct or	Executive Order	24 CFR 55.20 can be
indirect support of new construction impacting	11990	used for general
wetlands wherever there is a practicable		guidance regarding
alternative. The Fish and Wildlife Service's		the 8 Step Process.
National Wetlands Inventory can be used as a		
primary screening tool, but observed or known		
wetlands not indicated on NWI maps must also		
be processed Off-site impacts that result in		
draining, impounding, or destroying wetlands		
must also be processed.		

1. Does this project involve new construction as defined in Executive Order 11990, expansion of a building's footprint, or ground disturbance? The term "new construction" shall include draining, dredging, channelizing, filling, diking, impounding, and related activities and any structures or facilities begun or authorized after the effective date of the Order

✓ No

Based on the response, the review is in compliance with this section.

Yes

Screen Summary

Compliance Determination

Based on the project description this project includes no activities that would require further evaluation under this section. The project is in compliance with Executive Order 11990.

Supporting documentation

PR-RGRW-00301 Wetlands.pdf

Are formal compliance steps or mitigation required?

Yes

Wild and Scenic Rivers Act

General requirements	Legislation	Regulation
The Wild and Scenic Rivers Act	The Wild and Scenic Rivers	36 CFR Part 297
provides federal protection for	Act (16 U.S.C. 1271-1287),	
certain free-flowing, wild, scenic	particularly section 7(b) and	
and recreational rivers	(c) (16 U.S.C. 1278(b) and (c))	
designated as components or		
potential components of the		
National Wild and Scenic Rivers		
System (NWSRS) from the effects		
of construction or development.		

1. Is your project within proximity of a NWSRS river?

✓ No

Yes, the project is in proximity of a Designated Wild and Scenic River or Study Wild and Scenic River.

Yes, the project is in proximity of a Nationwide Rivers Inventory (NRI) River.

Screen Summary

Compliance Determination

This project is not within proximity of a NWSRS river. The project is located 429,381 feet from the nearest Wild and Scenic River. The project is in compliance with the Wild and Scenic Rivers Act.

Supporting documentation

PR-RGRW-00301 WSR.pdf

Are formal compliance steps or mitigation required?

Yes

Environmental Justice

General requirements	Legislation	Regulation
Determine if the project	Executive Order 12898	
creates adverse environmental		
impacts upon a low-income or		
minority community. If it		
does, engage the community		
in meaningful participation		
about mitigating the impacts		
or move the project.		

HUD strongly encourages starting the Environmental Justice analysis only after all other laws and authorities, including Environmental Assessment factors if necessary, have been completed.

1.	Were any adverse environmental impacts identified in any other compliance review
portion	of this project's total environmental review?

✓ Yes

No

2. Were these adverse environmental impacts disproportionately high for low-income and/or minority communities?

Yes

✓ No

Explain:

The project is in compliance with Executive Order 12898. Based on the scope of work for this project, there will be no additional impact on low-income or minority residents.

Based on the response, the review is in compliance with this section. Document and upload any supporting documentation below.

Screen Summary

Compliance Determination

Adverse environmental impacts are not disproportionately high for low-income and/or minority communities. The project is in compliance with Executive Order 12898.

Supporting documentation

Are formal compliance steps or mitigation required?

Yes

EXECUTIVE ORDER 11988 – FLOODPLAIN MANAGEMENT FIVE-STEP PROCESS AS PROVIDED BY 24 CFR §55.20 U.S. DEPARTMENT OF HOUSING AND URBAN DEVELOPMENT COMMUNITY DEVELOPMENT BLOCK GRANT – DISASTER RELIEF (CDBG-DR) PROGRAM

Puerto Rico Department of Housing (PRDOH)

Re-Grow PR Urban-Rural Agriculture (Re-Grow) Program Project No. PR-RGRW-00301

La Plata Farm Inc

Step 1: Determine whether the action is located in a 100-year floodplain (or a 500-year floodplain for critical actions).

The proposed project is intended to renovate the building as part of the Economic Development portion of the CDBG-DR grant. The renovation is intended to install replacement milk machine motor variator for the farm. The project is located at Carr 117 Ramal 327, Bo La Plata Sector El Salao, Lajas, PR 00667. The Tax Parcel ID of the site is 383-000-001-03-002. The Latitude is 18.023585 and the Longitude is -66.991609. The project is located entirely within the 100-year floodplain. The property is shown as being within Zone AE on the Official Flood Insurance Rate Map (FIRM) Panel no. 72000C1590H, effective April 19, 2005.

Executive Order (EO) 11988 within HUD Regulations 24 CFR Part 55 details floodplain management. The purpose of EO 11988 is "to avoid to the extent possible the long- and short-term adverse impacts associated with the occupancy and modification of floodplains and to avoid direct or indirect support of floodplain development wherever there is a practicable alternative." The project is located within the 100-year floodplain and for this reason, EO 11988 applies. The subject unit occupies 5,815 square feet of the floodplain. An evaluation of direct and indirect impacts associated with construction, occupancy, and modification of the floodplain is required.

The project is a renovation of a non-residential structure. The renovation is not considered substantial improvement in accordance with 24 CFR 55.2 nor is the footprint increased; therefore, per 24 CFR 55.12(a)(4), public notification of the proposed activity (Step 2), identification and evaluation of practicable alternatives (Step 3) and the determination of no practicable alternative and publication of a final notice (Step 7) do not need to be conducted.

Step 2: Notify the public for early review of the proposal and involve the affected and interested public in the decision-making process.

The project is a renovation of a non-residential building. The building renovation is not considered substantial improvement and the building footprint is not being increased; therefore, per 24 CFR 55.12(a) (4), public notification of the proposed activity (Step 2 of the 8-Step Process) does not need to be conducted.

Step 3: Identify and evaluate practicable alternatives to locating in the base floodplain.

The project is a renovation of a non-residential building. The structure is not undergoing substantial improvement nor is the footprint increasing, therefore, per 24 CFR 55.12(a)(4), identification and evaluation of practicable alternatives to the proposed activity (Step 3 of the 8-Step Process) does not need to be conducted.

Step 4: Identify Potential Direct and Indirect Impacts of Associated with Floodplain Development.

The HUD-funded RGRW program is intended to provide economic stimulus to farms for economic development. HUD's regulations limit what actions can be considered under the RGRW program, including prohibition of any construction in the floodway. Descriptions of the potential impacts from the proposed action is below:

 Option A (Proposed Action) – This option would involve renovation of the non-residential building. The building is not undergoing substantial improvement and the footprint is not being increased; therefore, elevation is not required. The proposal does include a minor renovation to replace an affixed milking machine motor variator.

Step 5: Where practicable, design or modify the proposed action to minimize the potential adverse impacts to lives, property, and natural values within the floodplain and to restore, and preserve the values of the floodplain.

The PRDOH and the Puerto Rico Permits Management Office requires elevation or flood proofing of all "substantially damaged or improved" structures in the floodplain. When followed, these regulations will reduce the threat of flooding damage to properties located in the floodplain and reduce the impact of development on the floodplain. Applicants are required to adhere to the most recent floodplain elevation levels when considering reconstruction of their "substantially damaged or improved" property. It is noted; however, that because the property is not to be substantially improved and the footprint of the structure is not increased, floodplain management options are not required.

Step 6: Reevaluate the Proposed Action.

Option A would involve renovation of the non-residential building. This option would not adversely impact the floodplain and would help the farm benefit as part of the economic recovery needed because of Hurricanes Irma and Maria. This meets the program goals of revitalizing and supporting the economic development and recovery of Puerto Rico.

Step 7: Determination of No Practicable Alternative.

The project is a renovation of a non-residential structure. The structure is not undergoing substantial improvement nor is the footprint of the structure expanding; therefore, per 24 CFR 55.12(a)(4), the determination of no practicable alternative and publication of a final notice (Step 7 of the 8-Step Process) does not need to be conducted.

Step 8: Implement the Proposed Action

Step eight is implementation of the proposed action. The PRDOH will ensure that all measures prescribed in the steps above will be followed, as required.



CDBG-DR PROGRAM

Re-Grow PR Urban-Rural Agriculture (RGRW) Program

ENVIRONMENTAL FIELD OBSERVATION REPORT

APPLICATION GENERAL	INFORMA	ATION					
Application No.:	PR-RGRV	V-00301	Applicant Name:	Applicant Name: Jose G		Garcia Velazquez	
PROPERTY INFORMATION	N						
Property Address: Barrio La Plata Carretera 11	17 Ramal 3	327 Final, Lajas, PR 00666					
Latitude:		18.02359	Longitude:	itude:		-66.99161	
Property Type:		Farm	Year Built:	Year Built:		2007	
Number of Buildings:		1	Are Utilities Connec	Are Utilities Connected?		Yes	
Property Remarks: The property is a farm and	has some	wooded/natural environments	s around it.				
Is there evidence of damage from a previous disaster?			No				
Damage Remarks: Click or tap here to enter to	ext.						
SIGNATURES OF INSPECT	ION REPO	ORT					
				Ma			
Environmental Inspector		Blas Guernica				1-15-2023	
		Printed Name	Signat	ure	<u> </u>	Oate	

ENVIRONMENTAL OBSERVATIONS		
Item	Observation	Remarks
Are there any signs of poor housekeeping on the site? (mounds of rubble, garbage, or solid waste or improperly stored household quantities of petroleum products, pesticides, paints, thinners, cleaning fluids, automotive batteries, damaged, abandoned, and/or dangerous vehicles or other motorized equipment; pits, pools, lagoons, or ponds of hazardous substances or petroleum products located on the site)	⊠ Yes □ No	There are abandoned vehicles and trailers, as well as metal tubes with no purpose. There is a pile of empty buckets previously used for detergent. There is a pile of scrap metal on top of the septic tank.
Are there any 55-gallon drums or containers visible on the site?	⊠ Yes □ No	There are three 55-gallon containers used for cattle feed. There is one 55-gallon container containing insecticide.
If drums located, are they leaking?	□ N/A □ Yes ☑ No	
Are there any signs of petroleum underground storage tanks (PUSTs) on the site?	☐ Yes ☑ No	
Are there any UST locations visible from the site?	☐ Yes ⊠ No	
Are there any signs of above-ground storage tanks (ASTs) on the site, or immediate adjacent visible sites?	⊠ Yes □ No	There is a cistern on top of the septic tank (see photo of front side outward) and a water heater on the roof (see photo of right side of property).
Are there any signs of surface staining?	☐ Yes ☑ No	
Are there any ground water monitoring or injection wells on the site?	⊠ Yes □ No	There is a septic tank.
Is there evidence of a faulty septic system on the site?	☐ Yes ⊠ No	
Is there any permanent standing water, such as a pond or stream, located on the site? (Do not include run-off or ponding from recent weather events.)	⊠ Yes □ No	There is an oxidation pond used to irrigate the farm.
Is there any distressed vegetation on the site?	☐ Yes ☑ No	
Does the subject lot have water frontage?	☐ Yes ☑ No	
Is there any visible apparent indication of other environmental conditions?	☐ Yes ⊠ No	
Is there any visible apparent evidence of lead-based paint or hazardous materials present in the structure?	☐ Yes ⊠ No	
Are there other unusual conditions on site? (Explain in attached supporting material. Please take photographs, if possible.)	☐ Yes ⊠ No	
Is the structure 45 years or older?	☐ Yes ⊠ No	
Is the applicant aware of any significant historical events or persons associated with the structure; or does the home have a historic marker?	☐ Yes ⊠ No	

REQUIRED PHOTOS





Front of Property

Rear of Property



Left Side of Property



Right Side of Property (AST)

PHOTOS OF RECOGNIZED ENVIRONMENTAL CONDITIONS (add additional pages as necessary)





Front Outward (Cistern)

Rear Outward (Street)





Left Side Outward

Right Side Outward

ADDITIONAL PHOTOS (add additional pages as necessary)



Poor Housekeeping



Poor Housekeeping



Poor Housekeeping



Poor Housekeeping





Poor Housekeeping

Poor Housekeeping



55-Gallon Containers (food)



55-Gallon Container (food)



55-Gallon Container (Insecticide)



55-Gallon Container (Trash)



Septic Tank, Poor Housekeeping



Oxidization Pond



Self-Certification

http://www.fws.gov/caribbean/ES/Index.html

Endangered Species Act Certification

The U.S. Fish and Wildlife Service, Caribbean Ecological Services Field Office developed a Blanket Clearance Letter in compliance with Endangered Species Act of 1973, as amended, and the Fish and Wildlife Coordination Act for federally funded projects.

The Service determined that projects in compliance with the following criteria are not likely to adversely affect federally-listed species.

Puerto Rico Department of Housing (PRDOH) certifies that the following project La Plata Farm Inc PR-RGRW-00301 consisting of the replacement of a motor variator and the purchase of a cattle chute and cattle corral segments located at Barrio La Plata Carretera 117 Ramal 327 Final, Lajas, PR 00667, complies with:

Check	Project Criteria
	1. Street resurfacing.
	2. Construction of gutters and sidewalks along existing roads.
	3. Reconstruction or emergency repairs of existing buildings, facilities and homes.
	4. Rehabilitation of existing occupied single-family homes, and buildings; provided that equipment storage or staging areas are not located on vacant property harboring a wetland and/or forested vegetation and that the lighting associated to the new facilities is not visible directly or indirectly from a beach.
	5. Demolition of dilapidated single-family homes or buildings; provided that the demolition debris is disposed in certified receiving facilities; equipment storage or staging areas are not located on vacant property harboring a wetland and/or forested vegetation.
	6. Rebuilding of demolished single-family homes or buildings, provided that the new construction is within the existing footprint of the previous

structure and/or within pre- existing grassed or paved areas, and that the lighting associated to the new facilities are not visible directly or indirectly from a beach.
7. Activities within existing Right of Ways (ROWs) of roads, bridges and highways, when limited to actions that do not involve cutting native vegetation or mayor earth moving; and are not located within, or adjacent to, drainages, wetlands, or aquatic systems. These activities include the installation of potable water and sanitary pipelines.
8. Improvements to existing recreational facilities, including the installation of roofs to existing basketball courts, provided that the lighting associated to the facilities are not visible directly or indirectly from the beach.
9. Construction of electric underground systems in existing towns and communities, provided that the property is not a wetland area and the lighting associated to the facilities are not visible directly or indirectly from the beach.
10. Construction of facilities on vacant properties covered with grasses in urban areas, provided that the lighting associated to the facilities are not visible directly or indirectly from the beach.
11. Construction of houses, buildings or acquiring lands in urban areas covered by grass for relocation of low-income families and/or facilities that have been affected by weather conditions.

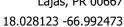
Ángel G. López-Guzmán Deputy Director

Permits and Environmental Compliance Division

Office of Disaster Recovery

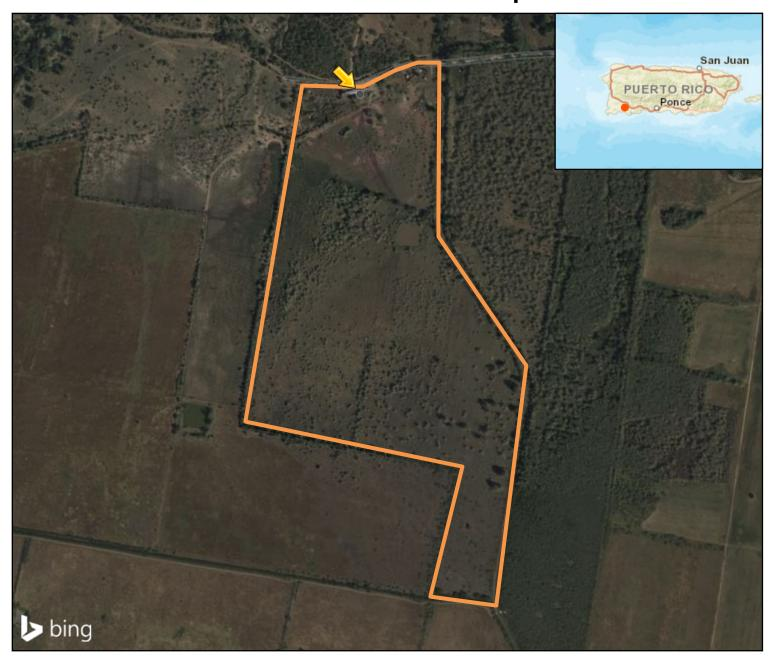
Address: P.O. Box 21365 San Juan, PR 00928 Telephone and Ext: 787-274-2527 ext. 4320 Email: environmentcdbg@vivienda.pr.gov Jan-4-2024

Date





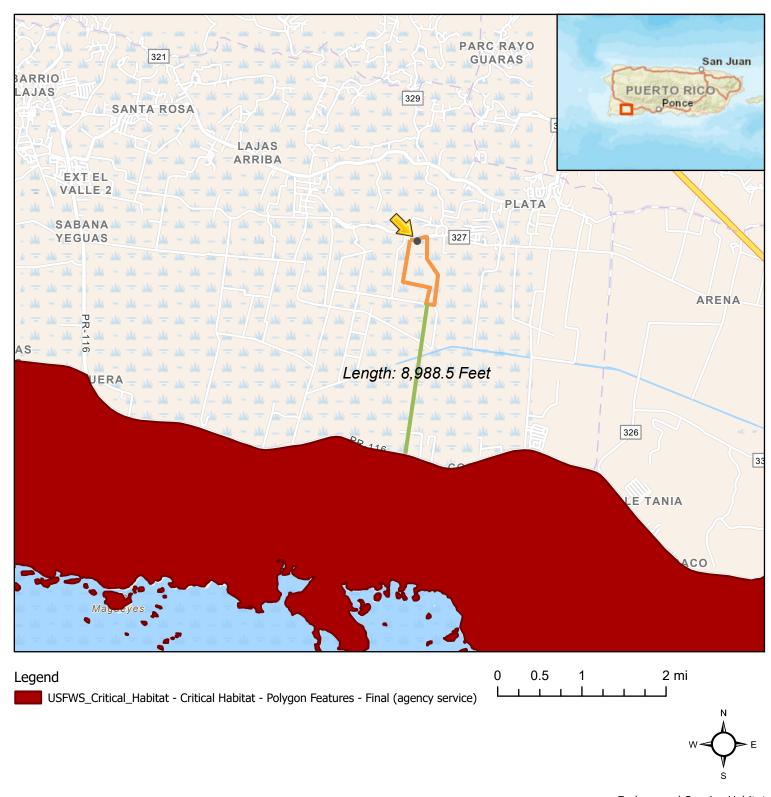
PR-RGRW-00301 Site Map



0.3 mi 0.07 0.15 Legend



PR-RGRW-00301 ESA



Endangered Species Habitat

U.S. Fish and Wildlife Service

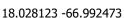


PR-RGRW-00301 WSR



National Wild and Scenic River System

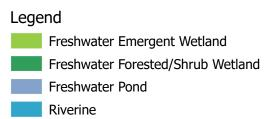
National Park Service






PR-RGRW-00301 Wetlands





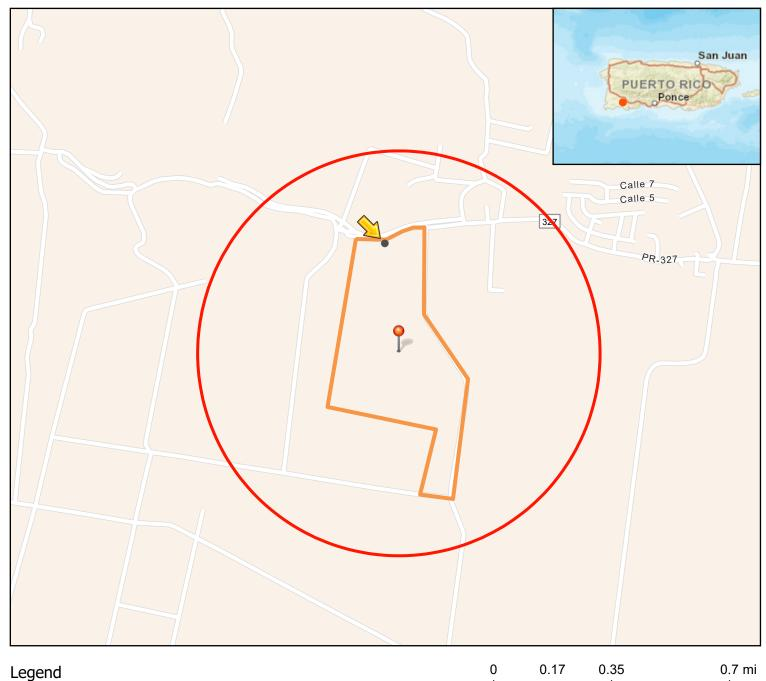


National Wetlands Inventory

U.S. Fish and Wildlife Service




PR-RGRW-00301 Toxics



______N W**√**___E


Envirofacts Facility Locations

EPA





PR-RGRW-00301 Site Map



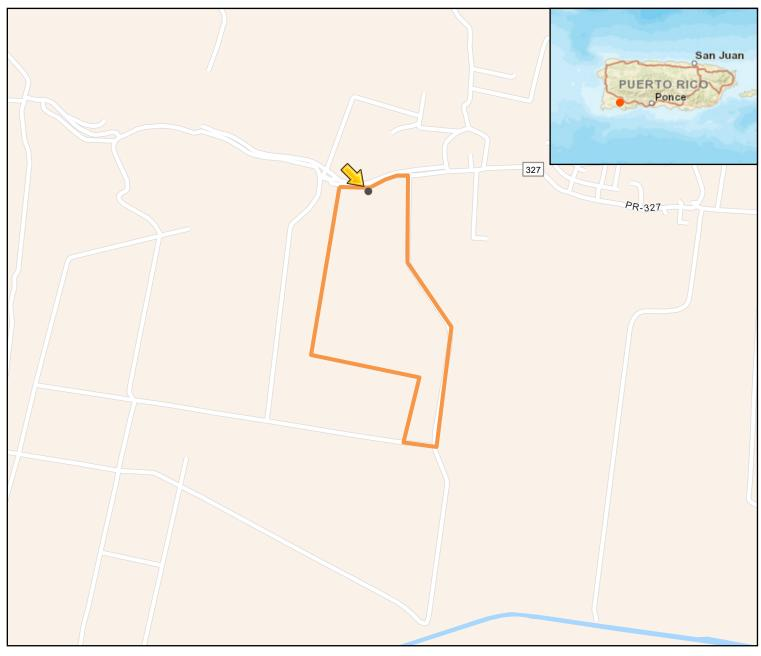
0.3 mi 0.07 0.15 Legend



La Plata Farm Inc Barrio La Plata Carretera 117 Ramal 327 Final Lajas, PR 00667

18.028123 -66.992473

PR-RGRW-00301 Historic





Traditional Urban Centers

Local Historic Areas digitized by Horne

National Register of Historic Places

https://arcgis.home.com/portal/apps/experiencebuilder/experience/?id=883eb165a91d411996af67b92f45a429 https://sigejp.pr.gov/portal/apps/webappviewer/index.html?id=b36c00df6e064b6a8f70a6593df64b7e https://www.nps.gov/maps/full.html?mapId=7ad17cc9-b808-4ff8-a2f9-a99909164466

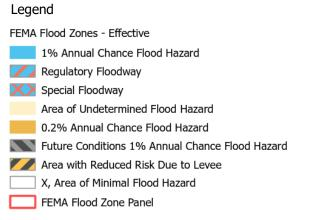


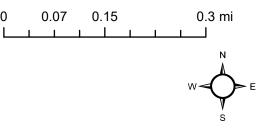
La Plata Farm Inc Barrio La Plata Carretera 117 Ramal 327 Final Lajas, PR 00667

18.028123 -66.992473

PR-RGRW-00301 Flood Map







FEMA Map Service

Flood Insurance Rate Maps





La Plata Farm Inc Barrio La Plata Carretera 117 Ramal 327 Final Lajas, PR 00667

18.028123 -66.992473

PR-RGRW-00301 Flood Map





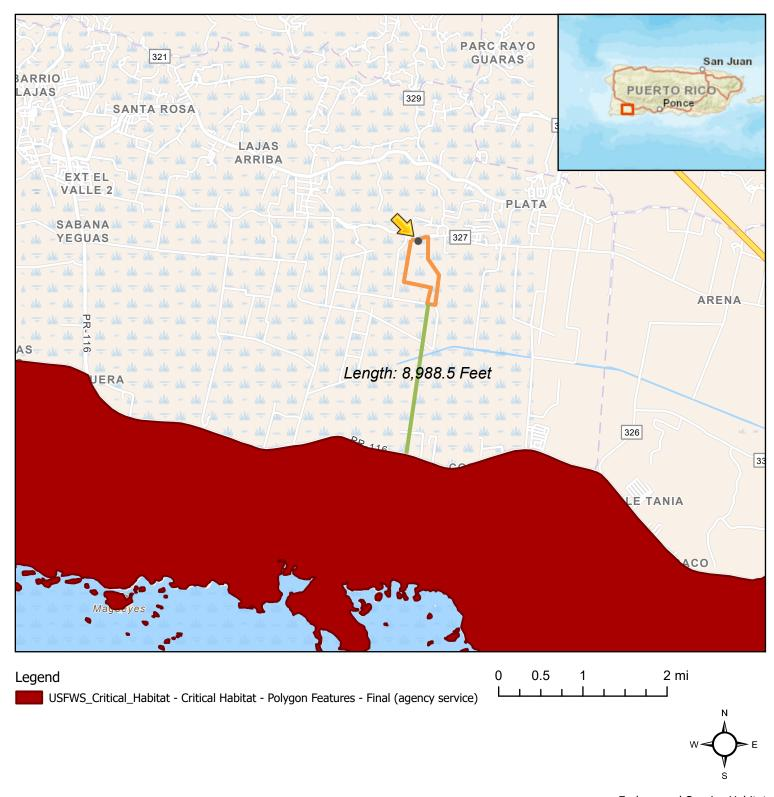


FEMA Map Service

Flood Insurance Rate Maps



PR-RGRW-00301 ESA



Endangered Species Habitat

U.S. Fish and Wildlife Service



PR-RGRW-00301 Farmland






Prime Farmland

Farmland of Local Importance

Farmland of Statewide Importance

Farmland of Unique Importance

Not Prime Farmland

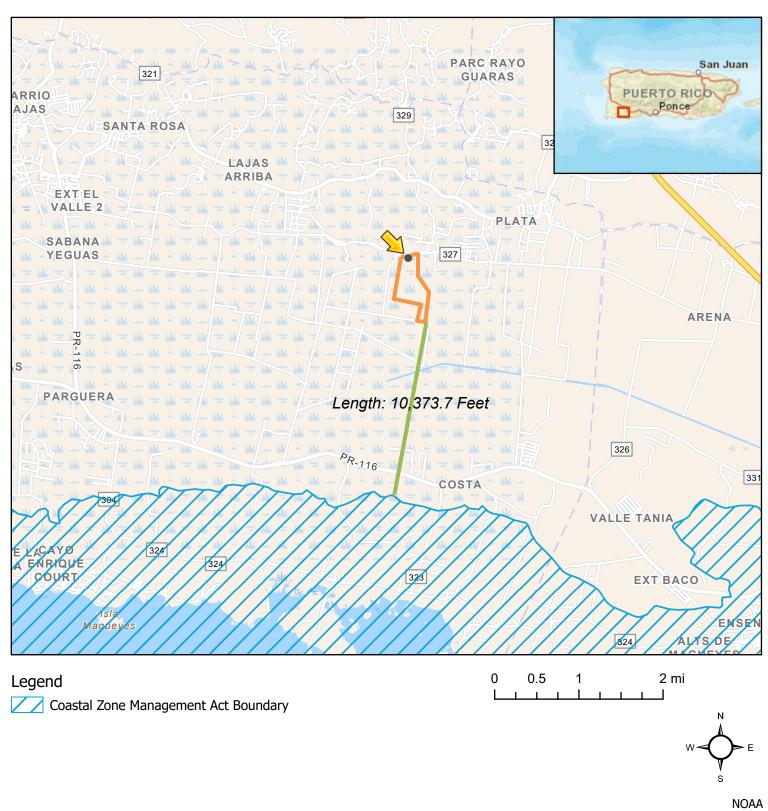


USGS USA Soils

Farmland dataset



PR-RGRW-00301 CZM

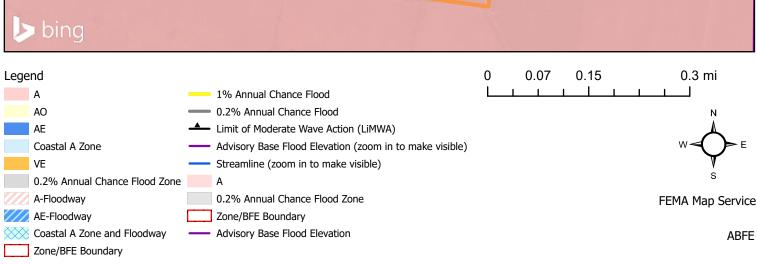


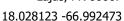
Coastal Zone Management Act



PR-RGRW-00301 ABFE

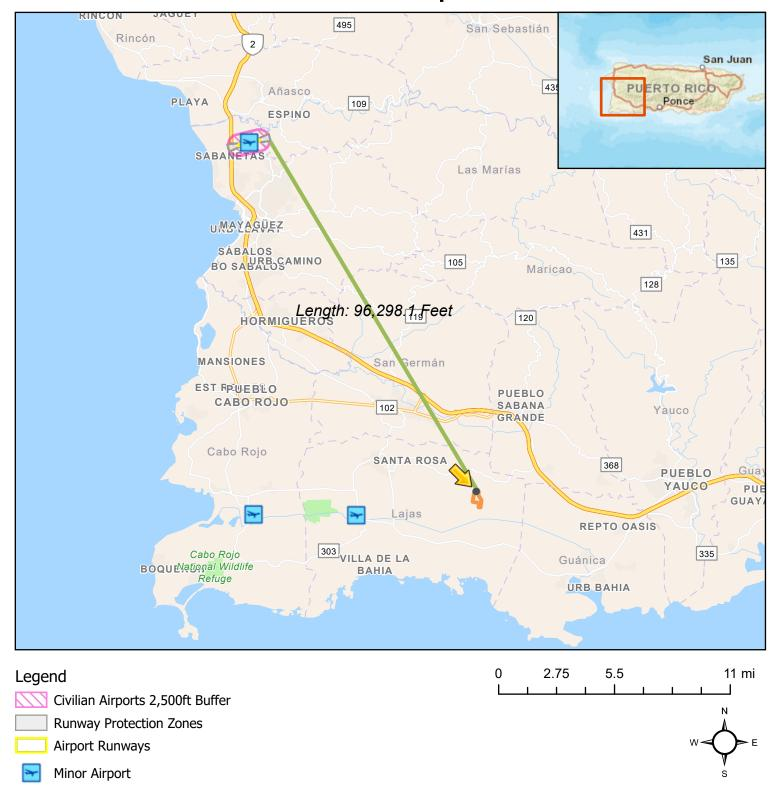








PR-RGRW-00301 Airports



Runway Protection Zones

Major Civil and Military Airports



PR-RGRW-00301 CBRS



U.S. Fish and Wildlife Service

Coastal Barrier Resources Act Program